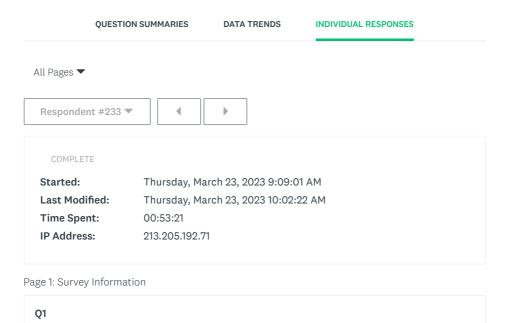




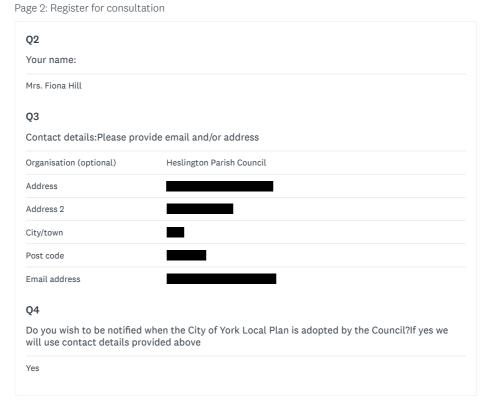


City of York Local Plan Modifications Consultation 2023



Do you confirm that you have read and understood the privacy notice? You must select 'Yes' in

order to take the survey.



Page 3: Your response

Q5

To which consultation document does this response relate? Please note, links shown beside each option are for associated documents.

Share Link

COPY



SIGN UP FREE



Q6

To which section does this response relate?

Section 3: Spatial Strategy

Page 5: Section 2: Vision

Q7

To which modification does this response relate?

Respondent skipped this question

Page 6: Section 3: Spatial Strategy

Q8

To which modification does this response relate?

MM3.17 Policy SS8: Land Adjacent to Hull Road

Page 7: Section 4: Economy and Retail

Q9

To which modification does this response relate?

Respondent skipped this question

Page 8: Section 5: Housing

010

To which modification does this response relate?

Respondent skipped this question

Page 9: Section 6: Health and Wellbeing

Q11

To which modification does this response relate?

Respondent skipped this question

Page 10: Section 7: Education

Q12

To which modification does this response relate?

Respondent skipped this question

Page 11: Section 8: Placemaking, Heritage, Design and Culture

Q13

To which modification does this response relate?

Respondent skipped this question

Share Link

COPY

459 responses

Q14

To which modification does this response relate?

Respondent skipped this question

Page 13: Section 10: Managing Development in the Green Belt

015

To which modification does this response relate?

Respondent skipped this question

Page 14: Section 11: Climate Change

Q16

To which modification does this response relate?

Respondent skipped this question

Page 15: Section 12: Environmental Quality and Flood Risk

Q17

To which modification does this response relate?

Respondent skipped this question

Page 16: Section 14: Transport and Communications

Q18

To which modification does this response relate?

 $\label{lem:lemma$

Page 17: Section 15: Delivery and Monitoring

Q19

To which modification does this response relate?

 $\label{eq:Respondent} \textbf{Respondent skipped this question}$

Page 18: Proposed Policy Map Modifications

020

To which modification does this response relate?

Respondent skipped this question

Page 19: New evidence documents

Q21

To which evidence document does this response relate?

Respondent skipped this question

Page 20: Comment Form

Q22

Do you support or object to the proposed modification(s)?

Object

Q23

If you object, please select your reason from the list below (select all that apply):

Not positively prepared - i.e. strategy will not meet development needs

Not effective - i.e. it won't work

Q24

Please set out the reasoning behind your support or objection: Please note there is a 1000 character limit, therefore if your reason for support or objection is longer than this, please summarise the main issues raised.

p.21 (ii) Traffic access to ST4 needs to be reconsidered in the light of already increasing congestion on Field Lane and associated highway connections. The cumulative impact on Heslington of traffic and cycle routes into and around ST4, ST15 and ST27 has not been adequately considered. There would be opportunities with the proposed reconfiguration south of Grimston Bar for ST15, to link ST4 and ST27 directly into the road network to A64 there as well, while providing shorter, safer cycle/walking routes from the site into York. Please see supporting documentation.

Powered by SurveyMonkey

Check out our sample surveys and create your own now!

Spatial Strategy MM3.17

The transport and highways impact of the site development should be assessed individually and cumulatively with sites ST27 and ST15. Where necessary, proportionate mitigation will be required. This is consistent with the approach in MM3.20.

Congestion at peak times is already a problem in Heslington (see photo below). Together, the intended developments ST4, ST27, ST15 will send greatly increased traffic through Heslington Parish down Field Lane into Main Street West and University Road as well as into Main Street South to access the facilities there. Coupled with the suggested cycle routes through Heslington from Wheldrake, Elvington, Langwith Garden Village (ST15) and further afield (eg Fulford), the cumulative traffic impact on Heslington from the draft Local Plan is unacceptable. The disruption to Heslington Conservation Area, and to residents and businesses throughout the Parish, would be considerable with inevitable increased congestion and its consequent negative effects. Please see also positive suggestions in Supporting Documentation for Spatial Strategy MM3.17, MM3.54, MM3.58, MM3.77.



Spatial Strategy MM3.17, MM3.54, MM3.58, MM3.77

The infrastructure requirements of ST15 are very large, very expensive and very intrusive as well as ecologically damaging. This is agreed by all parties. The suggestion of extensive modification to Elvington Lane, Hull Road and "south of Grimston Bar Interchange" as the secondary access for 30% of dwellings, coupled with the additional costs of the primary access, namely a new raised GSJ on the A64 and associated link roads and necessary mitigation, brings the viability of the site into question.

The proposal as it stands is for two huge new road systems involving loss of veteran trees, building roads through BMV agricultural green belt areas, bringing traffic close to the proposed wetland mitigation area (OS10), introducing pollution from light, noise and vehicle emissions affecting ecological systems and humans across a wide area. The proposals discuss the synergy between ST15 and ST27, but have not taken into account the proximity of ST4 and ST27 to Grimston Bar Interchange. We accept that there is not capacity on Grimston Bar Interchange as it stands, but the intention already is to greatly modify access to Elvington Lane and "south of Grimston Bar." With a much smaller investment, and with far fewer damaging consequences, it should be possible to avoid introducing substantial additional new roads within GB land south of Common Lane, Heslington, while optimising Active Travel routes between ST15 and ST27 and onward.

CYC modelling suggests 25% of travel from ST15 will be to University of York and associated places of work such as the Science Park. 30% of traffic will exit via Elvington Lane. It is reasonable to assume that these will largely not be heading for University of York. In other words, more than 50% of travel will not be via a new GSJ on the A64 according to CYC modelling. Moreover CYC predicts 15% by sustainable transport including Active Travel, plus an expected continuation/increase in working from home (EX-CYC-89 Wood Group Sustainable Transport Report p 11 Principal 5). This leaves probably less than 30% car journeys from ST15 needing to access a new junction on the A64.

We suggest that CYC reviews the access needs of ST15, Campus East, ST27 and ST4 and reconsiders synergies such that a single, coherent road plan, focussed around a modified Grimston bar Interchange with costs shared by the 3 strategic sites, is made. Such a plan will meet the desire of the three strategic sites and Campus East to access A64, better promote Active Travel as the desirable option and avoid damaging local community needs for clean air, freedom of movement and the right to the enjoyment of their property.

For example, a route east from the northern tip of ST15 direct into Campus East is shorter and less disruptive than the proposed link road south of Long Lane. A route from ST4 onto the A64, or via the adjacent Park and Ride site, rather than Field Lane will incur less congestion and related problems for Badger Hill, Heslington and other neighbouring areas. ST27 is very close to the proposed works to the south of Grimson Bar and this could provide the opportunity to create a direct link from University of York to the ring road to the university's benefit, as well as provide a link to ST15 instead of the proposed further major GSJ south of Common Lane. ST4 would be less dependent on Field Lane (currently planned to be its only access) to the benefit of surrounding communities. The viability of ST15 has been a matter of debate. To reduce the amount of road infrastructure requirements from two huge projects to one huge project shared across 3 sites must be an advantage.

A raised GSJ south of Common Lane and associated link roads, will significantly harm the rural setting of Heslington Village including its Conservation Area as well as bring about an undesirable urbanisation around the perimeter of York. It would undermine the soundness of the plan for economic viability, ecological protection and historic and conservation reasons. Alternatives should be explored as we have described above which would produce a much better joined up and future-proofed transport plan with synergy advantages for all 3 of the strategic sites in Heslington Parish (ST4, ST15 and ST27).

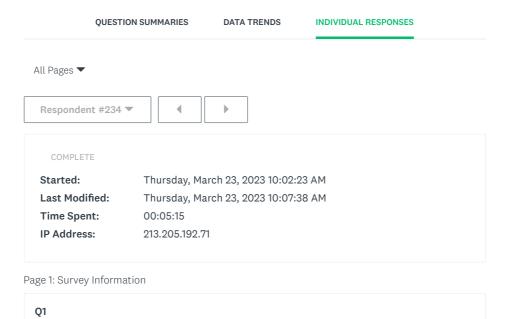
A GSJ south of Common Lane will not encourage Active Travel both because of the ease of car access onto the A64 and because Active Travel routes will be unnecessarily long. It will not create a logical and economical synergy between the infrastructures of the 3 sites. ST4 and ST27 would have no vehicular access to the A64 except via Field Lane and Hull Road, adding to congestion. Along with the associated link routes from ST27 and ST15, it will destroy a large acreage of BMV food producing land. It will be visually and auditorily prominent in an otherwise largely rural landscape. It will impact on the historic setting of York.







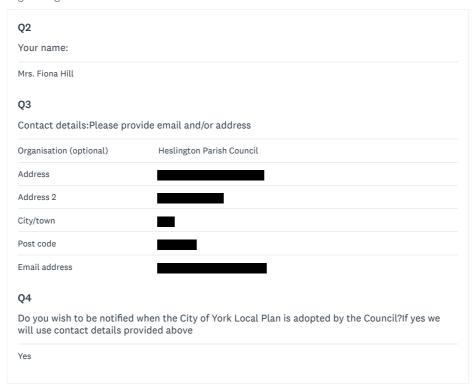
City of York Local Plan Modifications Consultation 2023



Do you confirm that you have read and understood the privacy notice? You must select 'Yes' in

Page 2: Register for consultation

order to take the survey.



Page 3: Your response

Q5

To which consultation document does this response relate? Please note, links shown beside each option are for associated documents.

Share Link COPY



SIGN UP FREE



Q6

To which section does this response relate?

Section 3: Spatial Strategy

Page 5: Section 2: Vision

Q7

To which modification does this response relate?

Respondent skipped this question

Page 6: Section 3: Spatial Strategy

Q8

To which modification does this response relate?

MM3.51 Policy SS13: Land West of Elvington Lane

Page 7: Section 4: Economy and Retail

Q9

To which modification does this response relate?

Respondent skipped this question

Page 8: Section 5: Housing

010

To which modification does this response relate?

Respondent skipped this question

Page 9: Section 6: Health and Wellbeing

Q11

To which modification does this response relate?

Respondent skipped this question

Page 10: Section 7: Education

Q12

To which modification does this response relate?

Respondent skipped this question

Page 11: Section 8: Placemaking, Heritage, Design and Culture

Q13

To which modification does this response relate?

Respondent skipped this question

Share Link

COPY

459 responses

Q14

To which modification does this response relate?

Respondent skipped this question

Page 13: Section 10: Managing Development in the Green Belt

015

To which modification does this response relate?

Respondent skipped this question

Page 14: Section 11: Climate Change

Q16

To which modification does this response relate?

Respondent skipped this question

Page 15: Section 12: Environmental Quality and Flood Risk

Q17

To which modification does this response relate?

Respondent skipped this question

Page 16: Section 14: Transport and Communications

Q18

To which modification does this response relate?

 $\label{lem:lemma$

Page 17: Section 15: Delivery and Monitoring

Q19

To which modification does this response relate?

 $\label{eq:Respondent} \textbf{Respondent skipped this question}$

Page 18: Proposed Policy Map Modifications

020

To which modification does this response relate?

Respondent skipped this question

Page 19: New evidence documents

Q21

To which evidence document does this response relate?

Respondent skipped this question

Page 20: Comment Form

Q22

Do you support or object to the proposed modification(s)?

Object

Q23

If you object, please select your reason from the list below (select all that apply):

Not positively prepared - i.e. strategy will not meet development needs

Not justified - i.e. there is no evidence to justify the modification

Not effective - i.e. it won't work

Q24

Please set out the reasoning behind your support or objection: Please note there is a 1000 character limit, therefore if your reason for support or objection is longer than this, please summarise the main issues raised.

P.29 (v) We welcome the specification of biodiversity protection for Elvington Airfield SINC. Please add "for protection of the agricultural bird assemblage including granivorous birds" Rationale: see supporting documentation. (vii) The mitigation hierarchy is contradictory, problematic and requires further consideration. Please see supporting documentation. Add "potential adverse effects on Heslington Tillmire SSSI remain. The SA should be reviewed following further changes proposed to the policy" (SA Addendum Jan 2023 p.33), "and prior to commencement of the development." p.30 Second bullet point of (vii) regarding master planning for recreation around ST15, add "precedence must always be given to protection of the SSSI and mitigation for Airfield SINC." p.30 (viii) the 5 year time span for ecological mitigations should be reinstated in order to ensure sufficient time for different flora to develop and bird colonies to establish successfully.

Powered by SurveyMonkey

Check out our sample surveys and create your own now!

Spatial Strategy MM 3.51 Supporting Documentation

- (v) We welcome the specification of biodiversity protection for Elvington Airfield SINC and the requirement for compensatory measures WITHIN the development site of ST15. The existing assemblage of birds protected by the SINC is not mitigated by OS10 which is for wetland birds. Some bird species, e.g. skylarks, were previously displaced by the development of Campus East. New developments need to be assessed for impact on biodiversity on a time scale that includes cumulative threats over a number of years. See also MM3.53 regarding the future siting of the secondary school.
- (vii) The mitigation hierarchy for Heslington Tillmire is problematic and requires further consideration. The Tillmire is one of the few SSSIs within York. It has managed to retain its rare flora and fauna because it is not a through route between settlements and has had very few dog walkers in the area up to now.

The acknowledgement of a need for a barrier to domestic pets is laudable. The requirement of "a buffer of at last 400m from the SSSI" sounds good. But how will either of these be achieved given (a) public rights of way on bridleways run around three sides of the SSSI, including the Minster Way long distance path, and, (b) the promotion in the LP of Active Travel routes on and near the SSSI e.g. in MM3.55(xv) and EX-CYC-89 (report for CYC by Wood Group section 4.3)?

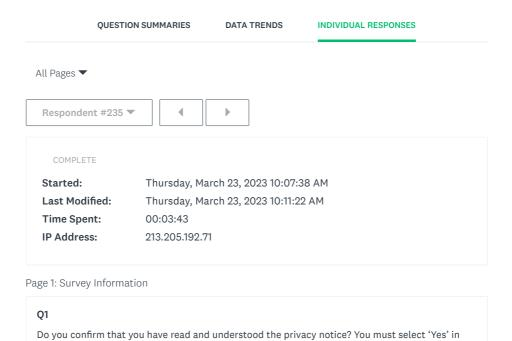
We suggest that the mitigation hierarchy is not fit for purpose because it cannot work with existing rights of way and will be undermined by proposed Active Travel routes on and near the SSSI as well as the development of a very large settlement easily within dog-walking distance of the SSSI. These contradictions between protection and access need to be resolved and a workable means of protecting the Tillmire identified. The LP as it stands will inevitably bring recreational disturbance to a highly sensitive area identified as important by its SSSI status.





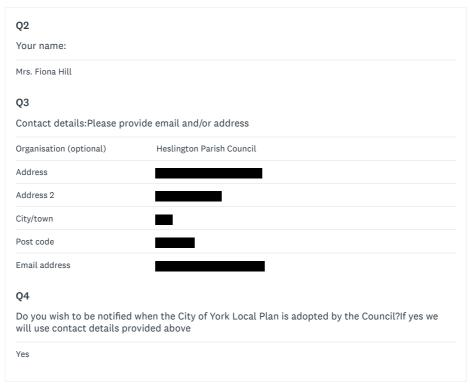


City of York Local Plan Modifications Consultation 2023



Page 2: Register for consultation

order to take the survey.



Page 3: Your response

Q5

To which consultation document does this response relate? Please note, links shown beside each option are for associated documents.



SIGN UP FREE



Q6

To which section does this response relate?

Section 3: Spatial Strategy

Page 5: Section 2: Vision

Q7

To which modification does this response relate?

Respondent skipped this question

Page 6: Section 3: Spatial Strategy

Q8

To which modification does this response relate?

MM3.52 Policy SS13: Land West of Elvington Lane

Page 7: Section 4: Economy and Retail

Q9

To which modification does this response relate?

Respondent skipped this question

Page 8: Section 5: Housing

010

To which modification does this response relate?

Respondent skipped this question

Page 9: Section 6: Health and Wellbeing

Q11

To which modification does this response relate?

Respondent skipped this question

Page 10: Section 7: Education

Q12

To which modification does this response relate?

Respondent skipped this question

Page 11: Section 8: Placemaking, Heritage, Design and Culture

Q13

To which modification does this response relate?

Respondent skipped this question

Share Link

COPY

459 responses

Q14

To which modification does this response relate?

Respondent skipped this question

Page 13: Section 10: Managing Development in the Green Belt

015

To which modification does this response relate?

Respondent skipped this question

Page 14: Section 11: Climate Change

Q16

To which modification does this response relate?

Respondent skipped this question

Page 15: Section 12: Environmental Quality and Flood Risk

Q17

To which modification does this response relate?

Respondent skipped this question

Page 16: Section 14: Transport and Communications

Q18

To which modification does this response relate?

 $\label{lem:lemma$

Page 17: Section 15: Delivery and Monitoring

Q19

To which modification does this response relate?

 $\label{eq:Respondent} \textbf{Respondent skipped this question}$

Page 18: Proposed Policy Map Modifications

020

To which modification does this response relate?

Respondent skipped this question

Page 19: New evidence documents

Q21

To which evidence document does this response relate?

Respondent skipped this question

Page 20: Comment Form

Q22

Do you support or object to the proposed modification(s)?

Object

Q23

If you object, please select your reason from the list below (select all that apply):

Not positively prepared - i.e. strategy will not meet development needs

Q24

Please set out the reasoning behind your support or objection:Please note there is a 1000 character limit, therefore if your reason for support or objection is longer than this, please summarise the main issues raised.

(ix) "otherwise referred to as Langwith Stray." Delete this wording which is erroneous. The Minster Way is a long distance footpath between York Minster and Beverly Minster. A small section runs along the lane called Langwith Stray. It also runs on the bridleways around the Tillmire SSSI as indicated in our response to MM3.51

Powered by SurveyMonkey

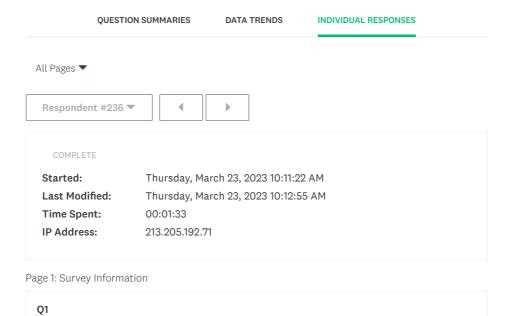
Check out our sample surveys and create your own now!





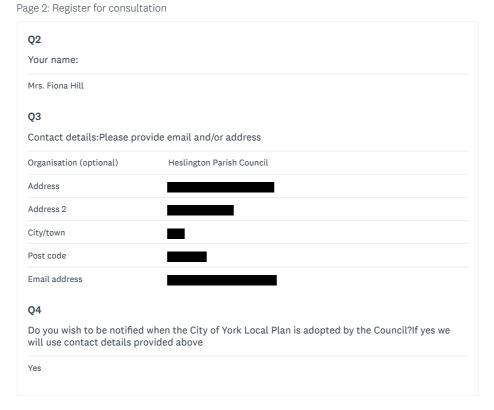


City of York Local Plan Modifications Consultation 2023



Do you confirm that you have read and understood the privacy notice? You must select 'Yes' in

order to take the survey.



Page 3: Your response

Q5

To which consultation document does this response relate? Please note, links shown beside each option are for associated documents.



SIGN UP FREE



Q6

To which section does this response relate?

Section 3: Spatial Strategy

Page 5: Section 2: Vision

Q7

To which modification does this response relate?

Respondent skipped this question

Page 6: Section 3: Spatial Strategy

Q8

To which modification does this response relate?

MM3.53 Policy SS13: Land West of Elvington Lane

Page 7: Section 4: Economy and Retail

Q9

To which modification does this response relate?

Respondent skipped this question

Page 8: Section 5: Housing

010

To which modification does this response relate?

Respondent skipped this question

Page 9: Section 6: Health and Wellbeing

Q11

To which modification does this response relate?

Respondent skipped this question

Page 10: Section 7: Education

Q12

To which modification does this response relate?

Respondent skipped this question

Page 11: Section 8: Placemaking, Heritage, Design and Culture

Q13

To which modification does this response relate?

Respondent skipped this question

Share Link

COPY

459 responses

Q14

To which modification does this response relate?

Respondent skipped this question

Page 13: Section 10: Managing Development in the Green Belt

015

To which modification does this response relate?

Respondent skipped this question

Page 14: Section 11: Climate Change

Q16

To which modification does this response relate?

Respondent skipped this question

Page 15: Section 12: Environmental Quality and Flood Risk

Q17

To which modification does this response relate?

Respondent skipped this question

Page 16: Section 14: Transport and Communications

Q18

To which modification does this response relate?

 $\label{lem:lemma$

Page 17: Section 15: Delivery and Monitoring

Q19

To which modification does this response relate?

 $\label{eq:Respondent} \textbf{Respondent skipped this question}$

Page 18: Proposed Policy Map Modifications

020

To which modification does this response relate?

Respondent skipped this question

Page 19: New evidence documents

Q21

To which evidence document does this response relate?

Respondent skipped this question

Page 20: Comment Form

Q22

Do you support or object to the proposed modification(s)?

Respondent skipped this question

Q23

If you object, please select your reason from the list below (select all that apply):

Not positively prepared - i.e. strategy will not meet development needs

Not effective - i.e. it won't work

Q24

Please set out the reasoning behind your support or objection:Please note there is a 1000 character limit, therefore if your reason for support or objection is longer than this, please summarise the main issues raised.

p.30 (xi) Where this possible school site overlaps with an existing SINC this needs to be highlighted and mitigation procedures listed here including the wording "for the existing agricultural bird assemblage including granivorous birds whose needs differ from wetlands mitigation." See also MM3.51

Powered by SurveyMonkey

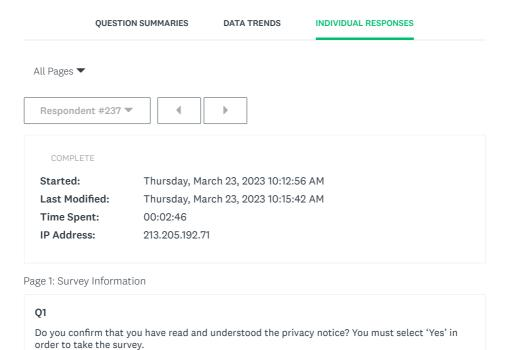
Check out our sample surveys and create your own now!



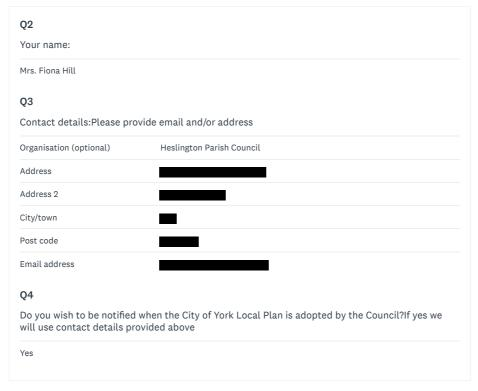




City of York Local Plan Modifications Consultation 2023



Page 2: Register for consultation



Page 3: Your response

Q5

To which consultation document does this response relate? Please note, links shown beside each option are for associated documents.

Share Link





SIGN UP FREE



Q6

To which section does this response relate?

Section 3: Spatial Strategy

Page 5: Section 2: Vision

Q7

To which modification does this response relate?

Respondent skipped this question

Page 6: Section 3: Spatial Strategy

Q8

To which modification does this response relate?

MM3.54 Policy SS13: Land West of Elvington Lane

Page 7: Section 4: Economy and Retail

Q9

To which modification does this response relate?

Respondent skipped this question

Page 8: Section 5: Housing

010

To which modification does this response relate?

Respondent skipped this question

Page 9: Section 6: Health and Wellbeing

Q11

To which modification does this response relate?

Respondent skipped this question

Page 10: Section 7: Education

Q12

To which modification does this response relate?

Respondent skipped this question

Page 11: Section 8: Placemaking, Heritage, Design and Culture

Q13

To which modification does this response relate?

Respondent skipped this question

Share Link

COPY

459 responses

Q14

To which modification does this response relate?

Respondent skipped this question

Page 13: Section 10: Managing Development in the Green Belt

015

To which modification does this response relate?

Respondent skipped this question

Page 14: Section 11: Climate Change

Q16

To which modification does this response relate?

Respondent skipped this question

Page 15: Section 12: Environmental Quality and Flood Risk

Q17

To which modification does this response relate?

Respondent skipped this question

Page 16: Section 14: Transport and Communications

Q18

To which modification does this response relate?

 $\label{lem:lemma$

Page 17: Section 15: Delivery and Monitoring

Q19

To which modification does this response relate?

 $\label{eq:Respondent} \textbf{Respondent skipped this question}$

Page 18: Proposed Policy Map Modifications

020

To which modification does this response relate?

Respondent skipped this question

Page 19: New evidence documents

Q21

To which evidence document does this response relate?

Respondent skipped this question

Page 20: Comment Form

Q22

Do you support or object to the proposed modification(s)?

Respondent skipped this question

023

If you object, please select your reason from the list below (select all that apply):

Not positively prepared - i.e. strategy will not meet development needs

Not justified - i.e. there is no evidence to justify the modification

Not effective - i.e. it won't work

Not consistent with national policy - i.e. doesn't comply with the law

Q24

Please set out the reasoning behind your support or objection: Please note there is a 1000 character limit, therefore if your reason for support or objection is longer than this, please summarise the main issues raised.

p.31 (xii) We welcome recognition of the transport and highway impacts of the site. But it is difficult to imagine how "proportionate mitigation" will be achieved for an additional raised GSJ. Primary access ST15 to A64 shown "indicatively" in the LP is very different from the route and detailed designs in EX_HS_P3_M7_EL_8 e.g. Appendix 1, which have not yet been consulted on. CYC's indicative route appears disingenuous. The list of sites requiring assessment of cumulative transport and highway impacts is incomplete. Please add ST4. p.31 (xiii) We welcome delivery of a new link road from ST15 to Hull road and note that this, along with "works to the south of Grimston Bar Interchange" will require a very considerable investment. We would like to suggest an alternative solution which addresses both synergy between neighbouring sites and is closer to the indicative route shown than EX_HS_P3_M7_EL_8. Please see supporting documentation.

Powered by SurveyMonkey

Check out our sample surveys and create your own now!

Spatial Strategy MM3.17

The transport and highways impact of the site development should be assessed individually and cumulatively with sites ST27 and ST15. Where necessary, proportionate mitigation will be required. This is consistent with the approach in MM3.20.

Congestion at peak times is already a problem in Heslington (see photo below). Together, the intended developments ST4, ST27, ST15 will send greatly increased traffic through Heslington Parish down Field Lane into Main Street West and University Road as well as into Main Street South to access the facilities there. Coupled with the suggested cycle routes through Heslington from Wheldrake, Elvington, Langwith Garden Village (ST15) and further afield (eg Fulford), the cumulative traffic impact on Heslington from the draft Local Plan is unacceptable. The disruption to Heslington Conservation Area, and to residents and businesses throughout the Parish, would be considerable with inevitable increased congestion and its consequent negative effects. Please see also positive suggestions in Supporting Documentation for Spatial Strategy MM3.17, MM3.54, MM3.58, MM3.77.



Spatial Strategy MM3.17, MM3.54, MM3.58, MM3.77

The infrastructure requirements of ST15 are very large, very expensive and very intrusive as well as ecologically damaging. This is agreed by all parties. The suggestion of extensive modification to Elvington Lane, Hull Road and "south of Grimston Bar Interchange" as the secondary access for 30% of dwellings, coupled with the additional costs of the primary access, namely a new raised GSJ on the A64 and associated link roads and necessary mitigation, brings the viability of the site into question.

The proposal as it stands is for two huge new road systems involving loss of veteran trees, building roads through BMV agricultural green belt areas, bringing traffic close to the proposed wetland mitigation area (OS10), introducing pollution from light, noise and vehicle emissions affecting ecological systems and humans across a wide area. The proposals discuss the synergy between ST15 and ST27, but have not taken into account the proximity of ST4 and ST27 to Grimston Bar Interchange. We accept that there is not capacity on Grimston Bar Interchange as it stands, but the intention already is to greatly modify access to Elvington Lane and "south of Grimston Bar." With a much smaller investment, and with far fewer damaging consequences, it should be possible to avoid introducing substantial additional new roads within GB land south of Common Lane, Heslington, while optimising Active Travel routes between ST15 and ST27 and onward.

CYC modelling suggests 25% of travel from ST15 will be to University of York and associated places of work such as the Science Park. 30% of traffic will exit via Elvington Lane. It is reasonable to assume that these will largely not be heading for University of York. In other words, more than 50% of travel will not be via a new GSJ on the A64 according to CYC modelling. Moreover CYC predicts 15% by sustainable transport including Active Travel, plus an expected continuation/increase in working from home (EX-CYC-89 Wood Group Sustainable Transport Report p 11 Principal 5). This leaves probably less than 30% car journeys from ST15 needing to access a new junction on the A64.

We suggest that CYC reviews the access needs of ST15, Campus East, ST27 and ST4 and reconsiders synergies such that a single, coherent road plan, focussed around a modified Grimston bar Interchange with costs shared by the 3 strategic sites, is made. Such a plan will meet the desire of the three strategic sites and Campus East to access A64, better promote Active Travel as the desirable option and avoid damaging local community needs for clean air, freedom of movement and the right to the enjoyment of their property.

For example, a route east from the northern tip of ST15 direct into Campus East is shorter and less disruptive than the proposed link road south of Long Lane. A route from ST4 onto the A64, or via the adjacent Park and Ride site, rather than Field Lane will incur less congestion and related problems for Badger Hill, Heslington and other neighbouring areas. ST27 is very close to the proposed works to the south of Grimson Bar and this could provide the opportunity to create a direct link from University of York to the ring road to the university's benefit, as well as provide a link to ST15 instead of the proposed further major GSJ south of Common Lane. ST4 would be less dependent on Field Lane (currently planned to be its only access) to the benefit of surrounding communities. The viability of ST15 has been a matter of debate. To reduce the amount of road infrastructure requirements from two huge projects to one huge project shared across 3 sites must be an advantage.

A raised GSJ south of Common Lane and associated link roads, will significantly harm the rural setting of Heslington Village including its Conservation Area as well as bring about an undesirable urbanisation around the perimeter of York. It would undermine the soundness of the plan for economic viability, ecological protection and historic and conservation reasons. Alternatives should be explored as we have described above which would produce a much better joined up and future-proofed transport plan with synergy advantages for all 3 of the strategic sites in Heslington Parish (ST4, ST15 and ST27).

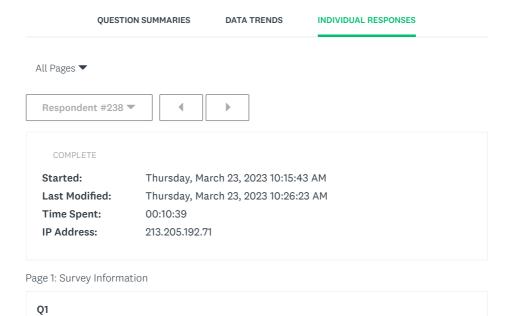
A GSJ south of Common Lane will not encourage Active Travel both because of the ease of car access onto the A64 and because Active Travel routes will be unnecessarily long. It will not create a logical and economical synergy between the infrastructures of the 3 sites. ST4 and ST27 would have no vehicular access to the A64 except via Field Lane and Hull Road, adding to congestion. Along with the associated link routes from ST27 and ST15, it will destroy a large acreage of BMV food producing land. It will be visually and auditorily prominent in an otherwise largely rural landscape. It will impact on the historic setting of York.








City of York Local Plan Modifications Consultation 2023



Do you confirm that you have read and understood the privacy notice? You must select 'Yes' in

order to take the survey.

Page 2: Register for consultation



Page 3: Your response

Q5

To which consultation document does this response relate? Please note, links shown beside each option are for associated documents.



SIGN UP FREE



Q6

To which section does this response relate?

Section 3: Spatial Strategy

Page 5: Section 2: Vision

Q7

To which modification does this response relate?

Respondent skipped this question

Page 6: Section 3: Spatial Strategy

Q8

To which modification does this response relate?

MM3.55 Policy SS13: Land West of Elvington Lane

Page 7: Section 4: Economy and Retail

Q9

To which modification does this response relate?

Respondent skipped this question

Page 8: Section 5: Housing

010

To which modification does this response relate?

Respondent skipped this question

Page 9: Section 6: Health and Wellbeing

Q11

To which modification does this response relate?

Respondent skipped this question

Page 10: Section 7: Education

Q12

To which modification does this response relate?

Respondent skipped this question

Page 11: Section 8: Placemaking, Heritage, Design and Culture

Q13

To which modification does this response relate?

Respondent skipped this question

Share Link

COPY

459 responses

Q14

To which modification does this response relate?

Respondent skipped this question

Page 13: Section 10: Managing Development in the Green Belt

015

To which modification does this response relate?

Respondent skipped this question

Page 14: Section 11: Climate Change

Q16

To which modification does this response relate?

Respondent skipped this question

Page 15: Section 12: Environmental Quality and Flood Risk

Q17

To which modification does this response relate?

Respondent skipped this question

Page 16: Section 14: Transport and Communications

Q18

To which modification does this response relate?

 $\label{lem:lemma$

Page 17: Section 15: Delivery and Monitoring

Q19

To which modification does this response relate?

 $\label{eq:Respondent} \textbf{Respondent skipped this question}$

Page 18: Proposed Policy Map Modifications

020

To which modification does this response relate?

Respondent skipped this question

Page 19: New evidence documents

Q21

To which evidence document does this response relate?

Respondent skipped this question

Page 20: Comment Form

Q22

Do you support or object to the proposed modification(s)?

Respondent skipped this question

023

If you object, please select your reason from the list below (select all that apply):

Not positively prepared - i.e. strategy will not meet development needs

Not justified - i.e. there is no evidence to justify the modification

Not effective - i.e. it won't work

Not consistent with national policy - i.e. doesn't comply with the law

Q24

Please set out the reasoning behind your support or objection: Please note there is a 1000 character limit, therefore if your reason for support or objection is longer than this, please summarise the main issues raised.

p.31 (xiv) As discussed at the hearing and agreed verbally by CYC, please see 39:00 to 42:31 on Phase 4; 13/9/22; Day 5; Matter 7; Transport; PM (1/3) – YouTube , that detailed routing of Active Travel is inappropriate at a strategic level. The precise routing of active travel routes to ST15 should be a matter of local decisions at the planning stage. We propose replacing the whole sentence with "Create safe cycle and pedestrian routes from ST15 to Heslington and the University of York, ensuring no vehicular access from ST15 to Heslington Village along these routes to maintain the character and setting of Heslington Village and to minimise impact on the narrow road traffic routes within and around the village built area." See also MM3.54 p.31 (xv) The proposal to enhance cycle routes via bridleways "near the site" and in effect across SSSI is misguided and contrary to MM3.51 (vii). We suggest deletion point (xv). Please see supporting documentation for MM3.55

Powered by SurveyMonkey

Check out our sample surveys and create your own now!

Spatial Strategy MM3.55 Supporting Documentation

(xiv) Heslington PC and individual residents have previously expressed their concerns about this promotion of mixed pedestrian, vehicle and cycle usage on very narrow rural lanes for nearly 3 miles which are trafficked by heavy machinery. See also EXCYC89 Wood Group Sustainable Transport Study p38 "Although it has very low traffic flows, Long Lane/Common Lane is currently a poor cycling environment due to its narrowness and permitted speed limit of 60mph." Numerous farming and other businesses such as Livery Yards and fishing lakes are based in the area as well as existing residents. Large farm plant, large lorries delivering or carrying out heavy goods, delivery lorries and the normal traffic for residents, makes this a hazardous route for cycling, as illustrated below.

COMMON LANE



LONG LANE





LANGWITH STRAY





LOW LANE





p.31 (xv) The proposal to enhance cycle routes via bridleways "near the site" and in effect across SSSI is misguided. The SSSI is for ground nesting birds and heathland vegetation. Encouraging cyclists through the area is contrary to previous statements re mitigation hierarchies, limiting access, protective barriers to people and pets (MM3.51 vii). Occasional mountain bikers that use these routes now are only just acceptable in terms of cycling off the bridleways and /or, widening the erosion of the bridleway to avoid marshy land. It does not seem likely that other cyclists and walkers, in far larger numbers, will be more inclined to be restricted to pathways. Please see also supporting documentation for our response to MM 3.51 (vii) copied here.

Spatial Strategy MM 3.51 Supporting Documentation

- (v) We welcome the specification of biodiversity protection for Elvington Airfield SINC and the requirement for compensatory measures WITHIN the development site of ST15. The existing assemblage of birds protected by the SINC is not mitigated by OS10 which is for wetland birds. Some bird species, e.g. skylarks, were previously displaced by the development of Campus East. New developments need to be assessed for impact on biodiversity on a time scale that includes cumulative threats over a number of years. See also MM3.53 regarding the future siting of the secondary school.
- (vii) The mitigation hierarchy for Heslington Tillmire is problematic and requires further consideration. The Tillmire is one of the few SSSIs within York. It has managed to retain its rare flora and fauna because it is not a through route between settlements and has had very few dog walkers in the area up to now.

The acknowledgement of a need for a barrier to domestic pets is laudable. The requirement of "a buffer of at last 400m from the SSSI" sounds good. But how will either of these be achieved given (a) public rights of way on bridleways run around three sides of the SSSI, including the Minster Way long distance path, and, (b) the promotion in the LP of Active Travel routes on and near the SSSI e.g. in MM3.55(xv) and EX-CYC-89 (report for CYC by Wood Group section 4.3)?

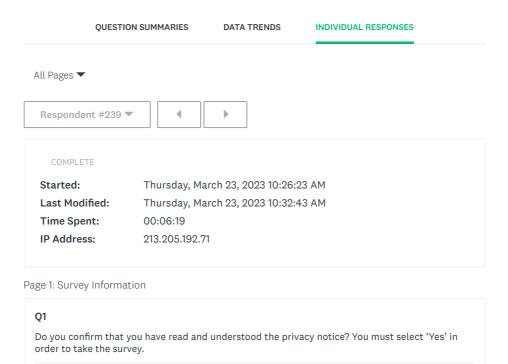
We suggest that the mitigation hierarchy is not fit for purpose because it cannot work with existing rights of way and will be undermined by proposed Active Travel routes on and near the SSSI as well as the development of a very large settlement easily within dog-walking distance of the SSSI. These contradictions between protection and access need to be resolved and a workable means of protecting the Tillmire identified. The LP as it stands will inevitably bring recreational disturbance to a highly sensitive area identified as important by its SSSI status.



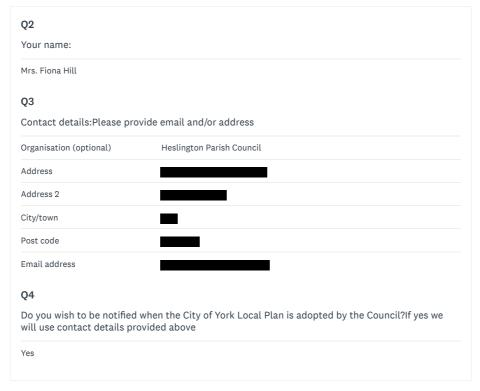




City of York Local Plan Modifications Consultation 2023



Page 2: Register for consultation



Page 3: Your response

Q5

To which consultation document does this response relate? Please note, links shown beside each option are for associated documents.



SIGN UP FREE



Q6

To which section does this response relate?

Section 3: Spatial Strategy

Page 5: Section 2: Vision

Q7

To which modification does this response relate?

Respondent skipped this question

Page 6: Section 3: Spatial Strategy

Q8

To which modification does this response relate?

MM3.56 Policy SS13: Land West of Elvington Lane

Page 7: Section 4: Economy and Retail

Q9

To which modification does this response relate?

Respondent skipped this question

Page 8: Section 5: Housing

010

To which modification does this response relate?

Respondent skipped this question

Page 9: Section 6: Health and Wellbeing

Q11

To which modification does this response relate?

Respondent skipped this question

Page 10: Section 7: Education

Q12

To which modification does this response relate?

Respondent skipped this question

Page 11: Section 8: Placemaking, Heritage, Design and Culture

Q13

To which modification does this response relate?

Respondent skipped this question

Share Link

COPY

459 responses

Q14

To which modification does this response relate?

Respondent skipped this question

Page 13: Section 10: Managing Development in the Green Belt

015

To which modification does this response relate?

Respondent skipped this question

Page 14: Section 11: Climate Change

Q16

To which modification does this response relate?

Respondent skipped this question

Page 15: Section 12: Environmental Quality and Flood Risk

Q17

To which modification does this response relate?

Respondent skipped this question

Page 16: Section 14: Transport and Communications

Q18

To which modification does this response relate?

 $\label{eq:Respondent} \textbf{Respondent skipped this question}$

Page 17: Section 15: Delivery and Monitoring

Q19

To which modification does this response relate?

 $\label{eq:Respondent} \textbf{Respondent skipped this question}$

Page 18: Proposed Policy Map Modifications

020

To which modification does this response relate?

Respondent skipped this question

Page 19: New evidence documents

Q21

To which evidence document does this response relate?

Respondent skipped this question

Page 20: Comment Form

Q22

Do you support or object to the proposed modification(s)?

Object

Q23

If you object, please select your reason from the list below (select all that apply):

Not positively prepared - i.e. strategy will not meet development needs

Not justified - i.e. there is no evidence to justify the modification

Not effective - i.e. it won't work

Q24

Please set out the reasoning behind your support or objection: Please note there is a 1000 character limit, therefore if your reason for support or objection is longer than this, please summarise the main issues raised.

p.32(xvi) Omission Langwith Stray. The original wording "dedicated secure access for existing local residents and landowners" implied all the users. Restoring Langwith Stray to the list upholds this intention. Also exclude traffic from ST15 to Langwith Stray to • protect the Tillmire SSSI and wetlands mitigation for Lower Derwent SPA/RAMSAR from traffic emissions • minimise recreational access to SSSI and in particular dog walkers and mountain bikers in order to maintain the SSSI's rare fauna and flora • ensure that Langwith Stray does not become a de facto car park for vehicles coming into it via ST15 causing obstruction for farm machinery, domestic and business users and important services such as emergency vehicles, refuse collection and Ouse and Derwent drainage board. We suggest amend (xvi) to "Ensure that vehicular access to connect existing premises only along Common Lane/Long Lane and Langwith Stray to Heslington is retained as part of the wider ST15 access arrangements."

Powered by SurveyMonkey

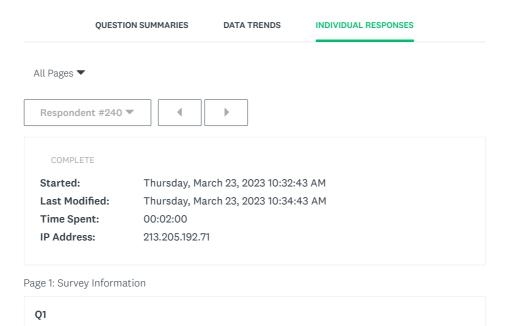
Check out our sample surveys and create your own now!







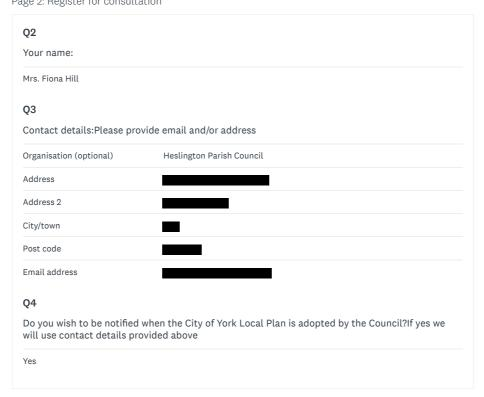
City of York Local Plan Modifications Consultation 2023



Do you confirm that you have read and understood the privacy notice? You must select 'Yes' in

Page 2: Register for consultation

order to take the survey.



Page 3: Your response

Q5

To which consultation document does this response relate? Please note, links shown beside each option are for associated documents.



SIGN UP FREE



Q6

To which section does this response relate?

Section 3: Spatial Strategy

Page 5: Section 2: Vision

Q7

To which modification does this response relate?

Respondent skipped this question

Page 6: Section 3: Spatial Strategy

Q8

To which modification does this response relate?

MM3.55 Policy SS13: Land West of Elvington Lane

Page 7: Section 4: Economy and Retail

Q9

To which modification does this response relate?

Respondent skipped this question

Page 8: Section 5: Housing

Q10

To which modification does this response relate?

Respondent skipped this question

Page 9: Section 6: Health and Wellbeing

Q11

To which modification does this response relate?

Respondent skipped this question

Page 10: Section 7: Education

Q12

To which modification does this response relate?

Respondent skipped this question

Page 11: Section 8: Placemaking, Heritage, Design and Culture

Q13

To which modification does this response relate?

Respondent skipped this question

Share Link

COPY

459 responses

Q14

To which modification does this response relate?

Respondent skipped this question

Page 13: Section 10: Managing Development in the Green Belt

015

To which modification does this response relate?

Respondent skipped this question

Page 14: Section 11: Climate Change

Q16

To which modification does this response relate?

Respondent skipped this question

Page 15: Section 12: Environmental Quality and Flood Risk

Q17

To which modification does this response relate?

Respondent skipped this question

Page 16: Section 14: Transport and Communications

Q18

To which modification does this response relate?

 $\label{eq:Respondent} \textbf{Respondent skipped this question}$

Page 17: Section 15: Delivery and Monitoring

Q19

To which modification does this response relate?

 $\label{eq:Respondent} \textbf{Respondent skipped this question}$

Page 18: Proposed Policy Map Modifications

020

To which modification does this response relate?

Respondent skipped this question

Page 19: New evidence documents

Q21

To which evidence document does this response relate?

Respondent skipped this question

Page 20: Comment Form

Q22

Do you support or object to the proposed modification(s)?

Object

Q23

If you object, please select your reason from the list below (select all that apply):

Not positively prepared - i.e. strategy will not meet development needs

Not justified - i.e. there is no evidence to justify the modification

Not effective - i.e. it won't work

Not consistent with national policy - i.e. doesn't comply with the law

Q24

Please set out the reasoning behind your support or objection: Please note there is a 1000 character limit, therefore if your reason for support or objection is longer than this, please summarise the main issues raised.

p.31 (xiv) As discussed at the hearing and agreed verbally by CYC, please see 39:00 to 42:31 on Phase 4; 13/9/22; Day 5; Matter 7; Transport; PM (1/3) – YouTube , that detailed routing of Active Travel is inappropriate at a strategic level. The precise routing of active travel routes to ST15 should be a matter of local decisions at the planning stage. We propose replacing the whole sentence with "Create safe cycle and pedestrian routes from ST15 to Heslington and the University of York, ensuring no vehicular access from ST15 to Heslington Village along these routes to maintain the character and setting of Heslington Village and to minimise impact on the narrow road traffic routes within and around the village built area." See also MM3.54 p.31 (xv) The proposal to enhance cycle routes via bridleways "near the site" and in effect across SSSI is misguided and contrary to MM3.51 (vii). We suggest deletion point (xv). Please see supporting documentation for MM3.55

Powered by SurveyMonkey

Check out our sample surveys and create your own now!

Spatial Strategy MM3.55 Supporting Documentation

(xiv) Heslington PC and individual residents have previously expressed their concerns about this promotion of mixed pedestrian, vehicle and cycle usage on very narrow rural lanes for nearly 3 miles which are trafficked by heavy machinery. See also EXCYC89 Wood Group Sustainable Transport Study p38 "Although it has very low traffic flows, Long Lane/Common Lane is currently a poor cycling environment due to its narrowness and permitted speed limit of 60mph." Numerous farming and other businesses such as Livery Yards and fishing lakes are based in the area as well as existing residents. Large farm plant, large lorries delivering or carrying out heavy goods, delivery lorries and the normal traffic for residents, makes this a hazardous route for cycling, as illustrated below.

COMMON LANE



LONG LANE





LANGWITH STRAY





LOW LANE





p.31 (xv) The proposal to enhance cycle routes via bridleways "near the site" and in effect across SSSI is misguided. The SSSI is for ground nesting birds and heathland vegetation. Encouraging cyclists through the area is contrary to previous statements re mitigation hierarchies, limiting access, protective barriers to people and pets (MM3.51 vii). Occasional mountain bikers that use these routes now are only just acceptable in terms of cycling off the bridleways and /or, widening the erosion of the bridleway to avoid marshy land. It does not seem likely that other cyclists and walkers, in far larger numbers, will be more inclined to be restricted to pathways. Please see also supporting documentation for our response to MM 3.51 (vii) copied here.

Spatial Strategy MM 3.51 Supporting Documentation

- (v) We welcome the specification of biodiversity protection for Elvington Airfield SINC and the requirement for compensatory measures WITHIN the development site of ST15. The existing assemblage of birds protected by the SINC is not mitigated by OS10 which is for wetland birds. Some bird species, e.g. skylarks, were previously displaced by the development of Campus East. New developments need to be assessed for impact on biodiversity on a time scale that includes cumulative threats over a number of years. See also MM3.53 regarding the future siting of the secondary school.
- (vii) The mitigation hierarchy for Heslington Tillmire is problematic and requires further consideration. The Tillmire is one of the few SSSIs within York. It has managed to retain its rare flora and fauna because it is not a through route between settlements and has had very few dog walkers in the area up to now.

The acknowledgement of a need for a barrier to domestic pets is laudable. The requirement of "a buffer of at last 400m from the SSSI" sounds good. But how will either of these be achieved given (a) public rights of way on bridleways run around three sides of the SSSI, including the Minster Way long distance path, and, (b) the promotion in the LP of Active Travel routes on and near the SSSI e.g. in MM3.55(xv) and EX-CYC-89 (report for CYC by Wood Group section 4.3)?

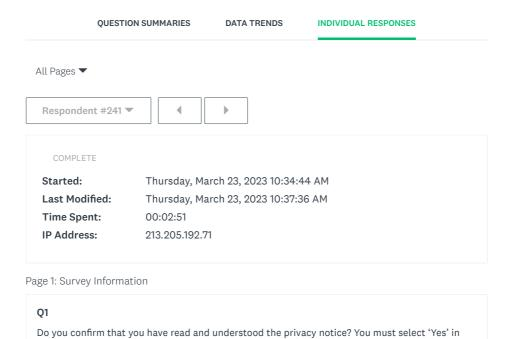
We suggest that the mitigation hierarchy is not fit for purpose because it cannot work with existing rights of way and will be undermined by proposed Active Travel routes on and near the SSSI as well as the development of a very large settlement easily within dog-walking distance of the SSSI. These contradictions between protection and access need to be resolved and a workable means of protecting the Tillmire identified. The LP as it stands will inevitably bring recreational disturbance to a highly sensitive area identified as important by its SSSI status.








City of York Local Plan Modifications Consultation 2023



order to take the survey.



Page 3: Your response

Q5

To which consultation document does this response relate? Please note, links shown beside each option are for associated documents.

Share Link COPY



SIGN UP FREE



Q6

To which section does this response relate?

Section 3: Spatial Strategy

Page 5: Section 2: Vision

Q7

To which modification does this response relate?

Respondent skipped this question

Page 6: Section 3: Spatial Strategy

Q8

To which modification does this response relate?

MM3.57 Policy SS13 explanation - paragraph 3.64

Page 7: Section 4: Economy and Retail

Q9

To which modification does this response relate?

Respondent skipped this question

Page 8: Section 5: Housing

010

To which modification does this response relate?

Respondent skipped this question

Page 9: Section 6: Health and Wellbeing

Q11

To which modification does this response relate?

Respondent skipped this question

Page 10: Section 7: Education

Q12

To which modification does this response relate?

Respondent skipped this question

Page 11: Section 8: Placemaking, Heritage, Design and Culture

Q13

To which modification does this response relate?

Respondent skipped this question

Share Link

COPY

459 responses

Q14

To which modification does this response relate?

Respondent skipped this question

Page 13: Section 10: Managing Development in the Green Belt

015

To which modification does this response relate?

Respondent skipped this question

Page 14: Section 11: Climate Change

Q16

To which modification does this response relate?

Respondent skipped this question

Page 15: Section 12: Environmental Quality and Flood Risk

Q17

To which modification does this response relate?

Respondent skipped this question

Page 16: Section 14: Transport and Communications

Q18

To which modification does this response relate?

 $\label{eq:Respondent} \textbf{Respondent skipped this question}$

Page 17: Section 15: Delivery and Monitoring

Q19

To which modification does this response relate?

 $\label{eq:Respondent} \textbf{Respondent skipped this question}$

Page 18: Proposed Policy Map Modifications

020

To which modification does this response relate?

Respondent skipped this question

Page 19: New evidence documents

Q21

To which evidence document does this response relate?

Respondent skipped this question

Page 20: Comment Form

Q22

Do you support or object to the proposed modification(s)?

Object

Q23

If you object, please select your reason from the list below (select all that apply):

Not positively prepared - i.e. strategy will not meet development needs

Q24

Please set out the reasoning behind your support or objection:Please note there is a 1000 character limit, therefore if your reason for support or objection is longer than this, please summarise the main issues raised.

Additional sentence. "Public Transport and car access to ST27 will not be via Heslington Village including Low Lane and Ox Close Lane in line with MM3.78 para 3.101" The list of sites requiring sustainable transport connections is incomplete. Please add ST4.

Powered by SurveyMonkey

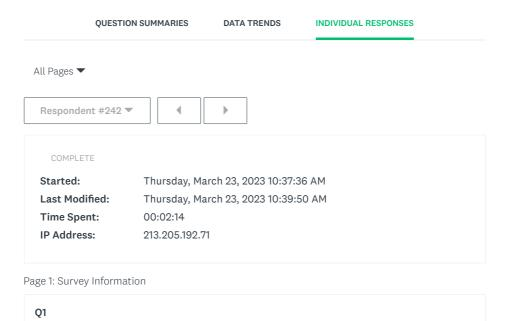
Check out our sample surveys and create your own now!





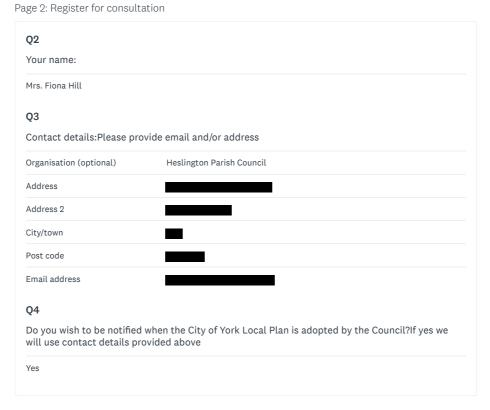


City of York Local Plan Modifications Consultation 2023



Do you confirm that you have read and understood the privacy notice? You must select 'Yes' in

order to take the survey.



Page 3: Your response

Q5

To which consultation document does this response relate? Please note, links shown beside each option are for associated documents.

Share Link COPY



SIGN UP FREE



Q6

To which section does this response relate?

Section 3: Spatial Strategy

Page 5: Section 2: Vision

Q7

To which modification does this response relate?

Respondent skipped this question

Page 6: Section 3: Spatial Strategy

Q8

To which modification does this response relate?

MM3.58 Policy SS13 explanation - paragraph 3.67

Page 7: Section 4: Economy and Retail

Q9

To which modification does this response relate?

Respondent skipped this question

Page 8: Section 5: Housing

010

To which modification does this response relate?

Respondent skipped this question

Page 9: Section 6: Health and Wellbeing

Q11

To which modification does this response relate?

Respondent skipped this question

Page 10: Section 7: Education

Q12

To which modification does this response relate?

Respondent skipped this question

Page 11: Section 8: Placemaking, Heritage, Design and Culture

Q13

To which modification does this response relate?

Respondent skipped this question

Share Link

COPY

459 responses

Q14

To which modification does this response relate?

Respondent skipped this question

Page 13: Section 10: Managing Development in the Green Belt

Q15

To which modification does this response relate?

Respondent skipped this question

Page 14: Section 11: Climate Change

Q16

To which modification does this response relate?

Respondent skipped this question

Page 15: Section 12: Environmental Quality and Flood Risk

Q17

To which modification does this response relate?

Respondent skipped this question

Page 16: Section 14: Transport and Communications

Q18

To which modification does this response relate?

 $\label{eq:Respondent} \textbf{Respondent skipped this question}$

Page 17: Section 15: Delivery and Monitoring

Q19

To which modification does this response relate?

 $\label{eq:Respondent} \textbf{Respondent skipped this question}$

Page 18: Proposed Policy Map Modifications

020

To which modification does this response relate?

Respondent skipped this question

Page 19: New evidence documents

Q21

To which evidence document does this response relate?

Respondent skipped this question

Page 20: Comment Form

Q22

Do you support or object to the proposed modification(s)?

Object

Q23

If you object, please select your reason from the list below (select all that apply):

Not positively prepared - i.e. strategy will not meet development needs

Not effective - i.e. it won't work

Q24

Please set out the reasoning behind your support or objection: Please note there is a 1000 character limit, therefore if your reason for support or objection is longer than this, please summarise the main issues raised.

p.32 Again ST4 is not integrated into the traffic planning. Add ST4 ", ST4 and Elvington Business Park (ST26)" Heslington Parish Council does not accept the need for an additional grade separated junction. In place of "The provision of a new grade separated junction onto the A64", insert "The provision of access to an upgraded Grimston Bar Interchange for ST4, ST27 and ST15, minimising disruption to existing settlements and the rural setting of York and maximising Active Travel opportunities" Please see supporting documentation. P.33 Final sentence is ambiguous and needs to be corrected.

Powered by SurveyMonkey

Check out our sample surveys and create your own now!

Spatial Strategy MM3.17

The transport and highways impact of the site development should be assessed individually and cumulatively with sites ST27 and ST15. Where necessary, proportionate mitigation will be required. This is consistent with the approach in MM3.20.

Congestion at peak times is already a problem in Heslington (see photo below). Together, the intended developments ST4, ST27, ST15 will send greatly increased traffic through Heslington Parish down Field Lane into Main Street West and University Road as well as into Main Street South to access the facilities there. Coupled with the suggested cycle routes through Heslington from Wheldrake, Elvington, Langwith Garden Village (ST15) and further afield (eg Fulford), the cumulative traffic impact on Heslington from the draft Local Plan is unacceptable. The disruption to Heslington Conservation Area, and to residents and businesses throughout the Parish, would be considerable with inevitable increased congestion and its consequent negative effects. Please see also positive suggestions in Supporting Documentation for Spatial Strategy MM3.17, MM3.54, MM3.58, MM3.77.



Spatial Strategy MM3.17, MM3.54, MM3.58, MM3.77

The infrastructure requirements of ST15 are very large, very expensive and very intrusive as well as ecologically damaging. This is agreed by all parties. The suggestion of extensive modification to Elvington Lane, Hull Road and "south of Grimston Bar Interchange" as the secondary access for 30% of dwellings, coupled with the additional costs of the primary access, namely a new raised GSJ on the A64 and associated link roads and necessary mitigation, brings the viability of the site into question.

The proposal as it stands is for two huge new road systems involving loss of veteran trees, building roads through BMV agricultural green belt areas, bringing traffic close to the proposed wetland mitigation area (OS10), introducing pollution from light, noise and vehicle emissions affecting ecological systems and humans across a wide area. The proposals discuss the synergy between ST15 and ST27, but have not taken into account the proximity of ST4 and ST27 to Grimston Bar Interchange. We accept that there is not capacity on Grimston Bar Interchange as it stands, but the intention already is to greatly modify access to Elvington Lane and "south of Grimston Bar." With a much smaller investment, and with far fewer damaging consequences, it should be possible to avoid introducing substantial additional new roads within GB land south of Common Lane, Heslington, while optimising Active Travel routes between ST15 and ST27 and onward.

CYC modelling suggests 25% of travel from ST15 will be to University of York and associated places of work such as the Science Park. 30% of traffic will exit via Elvington Lane. It is reasonable to assume that these will largely not be heading for University of York. In other words, more than 50% of travel will not be via a new GSJ on the A64 according to CYC modelling. Moreover CYC predicts 15% by sustainable transport including Active Travel, plus an expected continuation/increase in working from home (EX-CYC-89 Wood Group Sustainable Transport Report p 11 Principal 5). This leaves probably less than 30% car journeys from ST15 needing to access a new junction on the A64.

We suggest that CYC reviews the access needs of ST15, Campus East, ST27 and ST4 and reconsiders synergies such that a single, coherent road plan, focussed around a modified Grimston bar Interchange with costs shared by the 3 strategic sites, is made. Such a plan will meet the desire of the three strategic sites and Campus East to access A64, better promote Active Travel as the desirable option and avoid damaging local community needs for clean air, freedom of movement and the right to the enjoyment of their property.

For example, a route east from the northern tip of ST15 direct into Campus East is shorter and less disruptive than the proposed link road south of Long Lane. A route from ST4 onto the A64, or via the adjacent Park and Ride site, rather than Field Lane will incur less congestion and related problems for Badger Hill, Heslington and other neighbouring areas. ST27 is very close to the proposed works to the south of Grimson Bar and this could provide the opportunity to create a direct link from University of York to the ring road to the university's benefit, as well as provide a link to ST15 instead of the proposed further major GSJ south of Common Lane. ST4 would be less dependent on Field Lane (currently planned to be its only access) to the benefit of surrounding communities. The viability of ST15 has been a matter of debate. To reduce the amount of road infrastructure requirements from two huge projects to one huge project shared across 3 sites must be an advantage.

A raised GSJ south of Common Lane and associated link roads, will significantly harm the rural setting of Heslington Village including its Conservation Area as well as bring about an undesirable urbanisation around the perimeter of York. It would undermine the soundness of the plan for economic viability, ecological protection and historic and conservation reasons. Alternatives should be explored as we have described above which would produce a much better joined up and future-proofed transport plan with synergy advantages for all 3 of the strategic sites in Heslington Parish (ST4, ST15 and ST27).

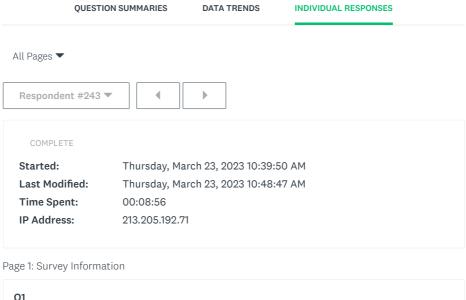
A GSJ south of Common Lane will not encourage Active Travel both because of the ease of car access onto the A64 and because Active Travel routes will be unnecessarily long. It will not create a logical and economical synergy between the infrastructures of the 3 sites. ST4 and ST27 would have no vehicular access to the A64 except via Field Lane and Hull Road, adding to congestion. Along with the associated link routes from ST27 and ST15, it will destroy a large acreage of BMV food producing land. It will be visually and auditorily prominent in an otherwise largely rural landscape. It will impact on the historic setting of York.





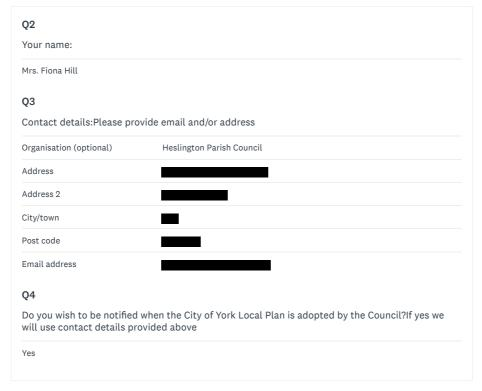


City of York Local Plan Modifications Consultation 2023



Do you confirm that you have read and understood the privacy notice? You must select 'Yes' in order to take the survey.

Page 2: Register for consultation



Page 3: Your response

To which consultation document does this response relate? Please note, links shown beside each option are for associated documents.

Share Link COPY



SIGN UP FREE



Q6

To which section does this response relate?

Section 3: Spatial Strategy

Page 5: Section 2: Vision

Q7

To which modification does this response relate?

Respondent skipped this question

Page 6: Section 3: Spatial Strategy

Q8

To which modification does this response relate?

MM3.77 Policy SS22: University of York Expansion

Page 7: Section 4: Economy and Retail

Q9

To which modification does this response relate?

Respondent skipped this question

Page 8: Section 5: Housing

010

To which modification does this response relate?

Respondent skipped this question

Page 9: Section 6: Health and Wellbeing

Q11

To which modification does this response relate?

Respondent skipped this question

Page 10: Section 7: Education

Q12

To which modification does this response relate?

Respondent skipped this question

Page 11: Section 8: Placemaking, Heritage, Design and Culture

Q13

To which modification does this response relate?

Respondent skipped this question

Share Link

COPY

459 responses

Q14

To which modification does this response relate?

Respondent skipped this question

Page 13: Section 10: Managing Development in the Green Belt

015

To which modification does this response relate?

Respondent skipped this question

Page 14: Section 11: Climate Change

Q16

To which modification does this response relate?

Respondent skipped this question

Page 15: Section 12: Environmental Quality and Flood Risk

Q17

To which modification does this response relate?

Respondent skipped this question

Page 16: Section 14: Transport and Communications

Q18

To which modification does this response relate?

 $\label{eq:Respondent} \textbf{Respondent skipped this question}$

Page 17: Section 15: Delivery and Monitoring

Q19

To which modification does this response relate?

 $\label{eq:Respondent} \textbf{Respondent skipped this question}$

Page 18: Proposed Policy Map Modifications

Q20

To which modification does this response relate?

Respondent skipped this question

Page 19: New evidence documents

Q21

To which evidence document does this response relate?

Respondent skipped this question

Page 20: Comment Form

Q22

Do you support or object to the proposed modification(s)?

Object

Q23

If you object, please select your reason from the list below (select all that apply):

Not positively prepared - i.e. strategy will not meet development needs

Not justified - i.e. there is no evidence to justify the modification

Not effective - i.e. it won't work

Not consistent with national policy - i.e. doesn't comply with the law

Q24

Please set out the reasoning behind your support or objection: Please note there is a 1000 character limit, therefore if your reason for support or objection is longer than this, please summarise the main issues raised.

p.38 Bullet 1, A landscaped mitigation buffer outside the boundary of ST27 site is unacceptable because it is a further loss of food producing BMV land at a time of food insecurity the buffer could allow creeping development it is contradicted in MM3.78 para 3.98a and 3.99a "the expansion site must provide a landscape buffer" and ambiguous in the remainder of 3.99a. Amend the wording of the first bullet point to "Create an appropriately landscaped buffer wholly within the site." Ensure that subsequent paras in MM3.78 are consistent with this. bullet 2 typo change ST5 to ST4 Bullet 3, delete "to the south of the site" Add "and ST4" to both 3 and 4. Cumulative transport impacts. Impacts should explicitly include noise and light pollution and loss of BMV land for food production as well as increased congestion, ecological and health harms. A junction south of ST27 onto the A64 is not the best plan. We suggest an alternative with fewer problems in our supporting documentation.

Powered by SurveyMonkey

Check out our sample surveys and create your own now!

Spatial Strategy MM3.17

The transport and highways impact of the site development should be assessed individually and cumulatively with sites ST27 and ST15. Where necessary, proportionate mitigation will be required. This is consistent with the approach in MM3.20.

Congestion at peak times is already a problem in Heslington (see photo below). Together, the intended developments ST4, ST27, ST15 will send greatly increased traffic through Heslington Parish down Field Lane into Main Street West and University Road as well as into Main Street South to access the facilities there. Coupled with the suggested cycle routes through Heslington from Wheldrake, Elvington, Langwith Garden Village (ST15) and further afield (eg Fulford), the cumulative traffic impact on Heslington from the draft Local Plan is unacceptable. The disruption to Heslington Conservation Area, and to residents and businesses throughout the Parish, would be considerable with inevitable increased congestion and its consequent negative effects. Please see also positive suggestions in Supporting Documentation for Spatial Strategy MM3.17, MM3.54, MM3.58, MM3.77.



Spatial Strategy MM3.17, MM3.54, MM3.58, MM3.77

The infrastructure requirements of ST15 are very large, very expensive and very intrusive as well as ecologically damaging. This is agreed by all parties. The suggestion of extensive modification to Elvington Lane, Hull Road and "south of Grimston Bar Interchange" as the secondary access for 30% of dwellings, coupled with the additional costs of the primary access, namely a new raised GSJ on the A64 and associated link roads and necessary mitigation, brings the viability of the site into question.

The proposal as it stands is for two huge new road systems involving loss of veteran trees, building roads through BMV agricultural green belt areas, bringing traffic close to the proposed wetland mitigation area (OS10), introducing pollution from light, noise and vehicle emissions affecting ecological systems and humans across a wide area. The proposals discuss the synergy between ST15 and ST27, but have not taken into account the proximity of ST4 and ST27 to Grimston Bar Interchange. We accept that there is not capacity on Grimston Bar Interchange as it stands, but the intention already is to greatly modify access to Elvington Lane and "south of Grimston Bar." With a much smaller investment, and with far fewer damaging consequences, it should be possible to avoid introducing substantial additional new roads within GB land south of Common Lane, Heslington, while optimising Active Travel routes between ST15 and ST27 and onward.

CYC modelling suggests 25% of travel from ST15 will be to University of York and associated places of work such as the Science Park. 30% of traffic will exit via Elvington Lane. It is reasonable to assume that these will largely not be heading for University of York. In other words, more than 50% of travel will not be via a new GSJ on the A64 according to CYC modelling. Moreover CYC predicts 15% by sustainable transport including Active Travel, plus an expected continuation/increase in working from home (EX-CYC-89 Wood Group Sustainable Transport Report p 11 Principal 5). This leaves probably less than 30% car journeys from ST15 needing to access a new junction on the A64.

We suggest that CYC reviews the access needs of ST15, Campus East, ST27 and ST4 and reconsiders synergies such that a single, coherent road plan, focussed around a modified Grimston bar Interchange with costs shared by the 3 strategic sites, is made. Such a plan will meet the desire of the three strategic sites and Campus East to access A64, better promote Active Travel as the desirable option and avoid damaging local community needs for clean air, freedom of movement and the right to the enjoyment of their property.

For example, a route east from the northern tip of ST15 direct into Campus East is shorter and less disruptive than the proposed link road south of Long Lane. A route from ST4 onto the A64, or via the adjacent Park and Ride site, rather than Field Lane will incur less congestion and related problems for Badger Hill, Heslington and other neighbouring areas. ST27 is very close to the proposed works to the south of Grimson Bar and this could provide the opportunity to create a direct link from University of York to the ring road to the university's benefit, as well as provide a link to ST15 instead of the proposed further major GSJ south of Common Lane. ST4 would be less dependent on Field Lane (currently planned to be its only access) to the benefit of surrounding communities. The viability of ST15 has been a matter of debate. To reduce the amount of road infrastructure requirements from two huge projects to one huge project shared across 3 sites must be an advantage.

A raised GSJ south of Common Lane and associated link roads, will significantly harm the rural setting of Heslington Village including its Conservation Area as well as bring about an undesirable urbanisation around the perimeter of York. It would undermine the soundness of the plan for economic viability, ecological protection and historic and conservation reasons. Alternatives should be explored as we have described above which would produce a much better joined up and future-proofed transport plan with synergy advantages for all 3 of the strategic sites in Heslington Parish (ST4, ST15 and ST27).

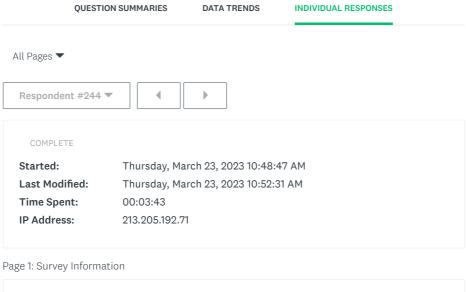
A GSJ south of Common Lane will not encourage Active Travel both because of the ease of car access onto the A64 and because Active Travel routes will be unnecessarily long. It will not create a logical and economical synergy between the infrastructures of the 3 sites. ST4 and ST27 would have no vehicular access to the A64 except via Field Lane and Hull Road, adding to congestion. Along with the associated link routes from ST27 and ST15, it will destroy a large acreage of BMV food producing land. It will be visually and auditorily prominent in an otherwise largely rural landscape. It will impact on the historic setting of York.







City of York Local Plan Modifications Consultation 2023

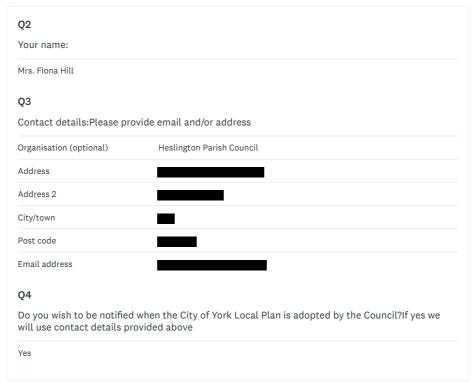


Q1

Do you confirm that you have read and understood the privacy notice? You must select 'Yes' in order to take the survey.

Yes

Page 2: Register for consultation



Page 3: Your response

Q5

To which consultation document does this response relate? Please note, links shown beside each option are for associated documents.

Share Link COPY



SIGN UP FREE



Q6

To which section does this response relate?

Section 3: Spatial Strategy

Page 5: Section 2: Vision

Q7

To which modification does this response relate?

Respondent skipped this question

Page 6: Section 3: Spatial Strategy

Q8

To which modification does this response relate?

MM3.78 Policy SS22 Explanation

Page 7: Section 4: Economy and Retail

Q9

To which modification does this response relate?

Respondent skipped this question

Page 8: Section 5: Housing

010

To which modification does this response relate?

Respondent skipped this question

Page 9: Section 6: Health and Wellbeing

Q11

To which modification does this response relate?

Respondent skipped this question

Page 10: Section 7: Education

Q12

To which modification does this response relate?

Respondent skipped this question

Page 11: Section 8: Placemaking, Heritage, Design and Culture

Q13

To which modification does this response relate?

Respondent skipped this question

Share Link

COPY

459 responses

Q14

To which modification does this response relate?

Respondent skipped this question

Page 13: Section 10: Managing Development in the Green Belt

015

To which modification does this response relate?

Respondent skipped this question

Page 14: Section 11: Climate Change

Q16

To which modification does this response relate?

Respondent skipped this question

Page 15: Section 12: Environmental Quality and Flood Risk

Q17

To which modification does this response relate?

Respondent skipped this question

Page 16: Section 14: Transport and Communications

Q18

To which modification does this response relate?

 $\label{eq:Respondent} \textbf{Respondent skipped this question}$

Page 17: Section 15: Delivery and Monitoring

Q19

To which modification does this response relate?

 $\label{eq:Respondent} \textbf{Respondent skipped this question}$

Page 18: Proposed Policy Map Modifications

Q20

To which modification does this response relate?

Respondent skipped this question

Page 19: New evidence documents

Q21

To which evidence document does this response relate?

Respondent skipped this question

Page 20: Comment Form

Q22

Do you support or object to the proposed modification(s)?

Object

Q23

If you object, please select your reason from the list below (select all that apply):

Not positively prepared - i.e. strategy will not meet development needs

Not justified - i.e. there is no evidence to justify the modification

Q24

Please set out the reasoning behind your support or objection: Please note there is a 1000 character limit, therefore if your reason for support or objection is longer than this, please summarise the main issues raised.

P39 para 3.98 Any evidence that this statement is based on should be referenced here. Sharing the evidence is important for maintaining "Town and Gown" relations on a mutually beneficial footing as was evident at the Hearings. p.40 3.98 final deleted sentence. This sentence should be reinstated and Campus 3 changed to Campus East in order to encourage student accommodation within the campus, in agreement with MM7.1 p81 policy ED1. p.41 para 3.100 Add ST4 before ST15 so "housing allocation at ST4 and ST15..." p.41 Para 3.101 HPC welcomes this assurance that there will be no new vehicular access to ST27 and Campus East via Heslington Village including Low Lane and Ox Close Lane. The suggestion of a public transport route via a GSJ on A64 south of Common lane to ST27 (EX-CYC-89) and car access as far as ST27 (ex-hs-p3-m7-el-8-langwith-quod P12) should be explicitly ruled out.

Powered by SurveyMonkey

Check out our sample surveys and create your own now!

Spatial Strategy MM3.78 Supporting Documentation

P39 para 3.98 The independent evidence for the benefits of co-location needs to be referenced for transparency, especially in the light of changes to working practice post pandemic (see EX-CYC-89 Wood Group Sustainable Transport Report p 11, Principal 5). Sharing the evidence is important for maintaining "Town and Gown" relations on a mutually beneficial footing as was evident at the Hearings.

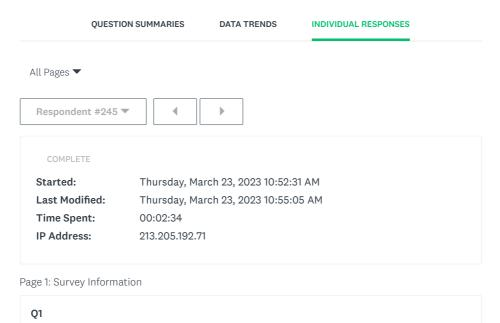
p.41 para 3.100 Consider synergies with ST4 lying adjacent to Campus East for traffic access from Grimston Bar in order to minimise congestion on Field Lane through Heslington. See also MM3.17 response and supporting documentation and MM3.54, MM3.58, MM3.77 Supporting Documentation which suggests a coherent plan for access to A64 from all 3 sites in Heslington Parish and avoiding the need for a GSJ south of ST27.





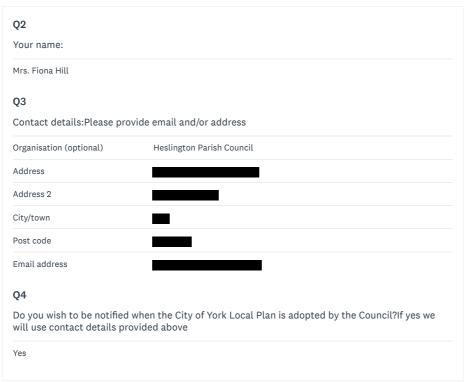


City of York Local Plan Modifications Consultation 2023



Do you confirm that you have read and understood the privacy notice? You must select 'Yes' in order to take the survey.

Page 2: Register for consultation



Page 3: Your response

To which consultation document does this response relate? Please note, links shown beside each option are for associated documents.



SIGN UP FREE



Q6

To which section does this response relate?

Section 7: Education

Page 5: Section 2: Vision

Q7

To which modification does this response relate?

Respondent skipped this question

Page 6: Section 3: Spatial Strategy

Q8

To which modification does this response relate?

Respondent skipped this question

Page 7: Section 4: Economy and Retail

Q9

To which modification does this response relate?

Respondent skipped this question

Page 8: Section 5: Housing

010

To which modification does this response relate?

Respondent skipped this question

Page 9: Section 6: Health and Wellbeing

Q11

To which modification does this response relate?

Respondent skipped this question

Page 10: Section 7: Education

Q12

To which modification does this response relate?

MM7.1 Policy ED1; University of York

Page 11: Section 8: Placemaking, Heritage, Design and Culture

Q13

To which modification does this response relate?

Respondent skipped this question

Share Link

COPY

459 responses

Q14

To which modification does this response relate?

Respondent skipped this question

Page 13: Section 10: Managing Development in the Green Belt

015

To which modification does this response relate?

Respondent skipped this question

Page 14: Section 11: Climate Change

Q16

To which modification does this response relate?

Respondent skipped this question

Page 15: Section 12: Environmental Quality and Flood Risk

Q17

To which modification does this response relate?

Respondent skipped this question

Page 16: Section 14: Transport and Communications

Q18

To which modification does this response relate?

 $\label{eq:Respondent} \textbf{Respondent skipped this question}$

Page 17: Section 15: Delivery and Monitoring

Q19

To which modification does this response relate?

 $\label{eq:Respondent} \textbf{Respondent skipped this question}$

Page 18: Proposed Policy Map Modifications

020

To which modification does this response relate?

Respondent skipped this question

Page 19: New evidence documents

Q21

To which evidence document does this response relate?

Respondent skipped this question

Page 20: Comment Form

Q22

Do you support or object to the proposed modification(s)?

Object

Q23

If you object, please select your reason from the list below (select all that apply):

Not positively prepared - i.e. strategy will not meet development needs

Not justified - i.e. there is no evidence to justify the modification

Not consistent with national policy - i.e. doesn't comply with the law

Q24

Please set out the reasoning behind your support or objection: Please note there is a 1000 character limit, therefore if your reason for support or objection is longer than this, please summarise the main issues raised.

P82 final sentence Facilities for sport etc Number this (viii) and add "Provided the land is not Best and Most Versatile (BMV) land, or in agricultural production, or a mitigation site." The rationale for this is to conserve food production around the conurbation of York and to ensure that mitigation sites are preserved from light and noise pollution from sports facilities. It also reduces the risk of sports facilities on GB sites becoming a precursor to creeping future development into the GB.

Powered by SurveyMonkey

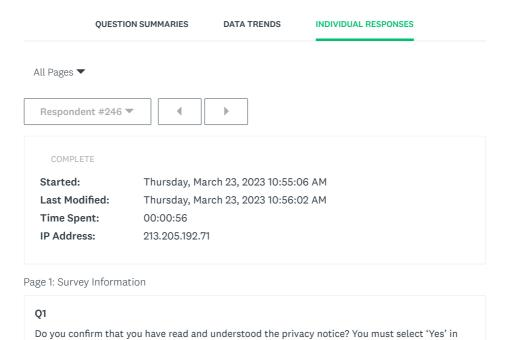
Check out our sample surveys and create your own now!








City of York Local Plan Modifications Consultation 2023



Page 2: Register for consultation

order to take the survey.



Page 3: Your response

Q5

To which consultation document does this response relate? Please note, links shown beside each option are for associated documents.

Share Link





SIGN UP FREE



Q6

To which section does this response relate?

Section 7: Education

Page 5: Section 2: Vision

Q7

To which modification does this response relate?

Respondent skipped this question

Page 6: Section 3: Spatial Strategy

Q8

To which modification does this response relate?

Respondent skipped this question

Page 7: Section 4: Economy and Retail

Q9

To which modification does this response relate?

Respondent skipped this question

Page 8: Section 5: Housing

010

To which modification does this response relate?

Respondent skipped this question

Page 9: Section 6: Health and Wellbeing

Q11

To which modification does this response relate?

Respondent skipped this question

Page 10: Section 7: Education

Q12

To which modification does this response relate?

MM7.3 Policy ED1 explanation - paragraphs 7.2a, 7.2b, 7.2c, 7.2d and 7.2e

Page 11: Section 8: Placemaking, Heritage, Design and Culture

Q13

To which modification does this response relate?

Respondent skipped this question

Share Link

COPY

459 responses

Q14

To which modification does this response relate?

Respondent skipped this question

Page 13: Section 10: Managing Development in the Green Belt

015

To which modification does this response relate?

Respondent skipped this question

Page 14: Section 11: Climate Change

Q16

To which modification does this response relate?

Respondent skipped this question

Page 15: Section 12: Environmental Quality and Flood Risk

Q17

To which modification does this response relate?

Respondent skipped this question

Page 16: Section 14: Transport and Communications

Q18

To which modification does this response relate?

 $\label{eq:Respondent} \textbf{Respondent skipped this question}$

Page 17: Section 15: Delivery and Monitoring

Q19

To which modification does this response relate?

 $\label{eq:Respondent} \textbf{Respondent skipped this question}$

Page 18: Proposed Policy Map Modifications

020

To which modification does this response relate?

Respondent skipped this question

Page 19: New evidence documents

Q21

To which evidence document does this response relate?

Respondent skipped this question

Page 20: Comment Form

Q22

Do you support or object to the proposed modification(s)?

Support

Q23

If you object, please select your reason from the list below (select all that apply):

Respondent skipped this question

Q24

Please set out the reasoning behind your support or objection:Please note there is a 1000 character limit, therefore if your reason for support or objection is longer than this, please summarise the main issues raised.

p.83 7.2d We welcome this modification to protect neighbouring York communities

Powered by SurveyMonkey

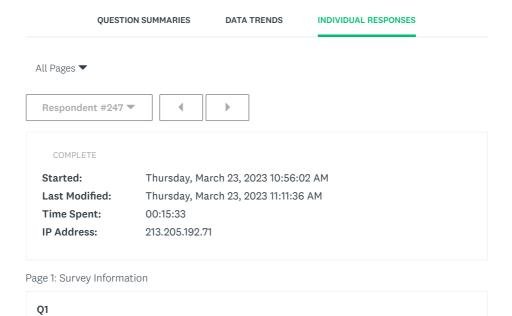
Check out our sample surveys and create your own now!








City of York Local Plan Modifications Consultation 2023



Do you confirm that you have read and understood the privacy notice? You must select 'Yes' in

order to take the survey.



Page 3: Your response

Q5

To which consultation document does this response relate? Please note, links shown beside each option are for associated documents.

Share Link COPY



SIGN UP FREE



Q6

To which section does this response relate?

Section 7: Education

Page 5: Section 2: Vision

Q7

To which modification does this response relate?

Respondent skipped this question

Page 6: Section 3: Spatial Strategy

Q8

To which modification does this response relate?

Respondent skipped this question

Page 7: Section 4: Economy and Retail

Q9

To which modification does this response relate?

Respondent skipped this question

Page 8: Section 5: Housing

010

To which modification does this response relate?

Respondent skipped this question

Page 9: Section 6: Health and Wellbeing

Q11

To which modification does this response relate?

Respondent skipped this question

Page 10: Section 7: Education

Q12

To which modification does this response relate?

MM7.4 Policy ED2: Campus West

Page 11: Section 8: Placemaking, Heritage, Design and Culture

Q13

To which modification does this response relate?

Respondent skipped this question

Share Link

COPY

459 responses

Q14

To which modification does this response relate?

Respondent skipped this question

Page 13: Section 10: Managing Development in the Green Belt

015

To which modification does this response relate?

Respondent skipped this question

Page 14: Section 11: Climate Change

Q16

To which modification does this response relate?

Respondent skipped this question

Page 15: Section 12: Environmental Quality and Flood Risk

Q17

To which modification does this response relate?

Respondent skipped this question

Page 16: Section 14: Transport and Communications

Q18

To which modification does this response relate?

 $\label{eq:Respondent} \textbf{Respondent skipped this question}$

Page 17: Section 15: Delivery and Monitoring

Q19

To which modification does this response relate?

 $\label{eq:Respondent} \textbf{Respondent skipped this question}$

Page 18: Proposed Policy Map Modifications

020

To which modification does this response relate?

Respondent skipped this question

Page 19: New evidence documents

Q21

To which evidence document does this response relate?

Respondent skipped this question

Page 20: Comment Form

Q22

Do you support or object to the proposed modification(s)?

Object

Q23

If you object, please select your reason from the list below (select all that apply):

Not positively prepared - i.e. strategy will not meet development needs

Not effective - i.e. it won't work

Q24

Please set out the reasoning behind your support or objection: Please note there is a 1000 character limit, therefore if your reason for support or objection is longer than this, please summarise the main issues raised.

p.84 Please add a fourth bullet point indicating the total number of car parking spaces across the entire university complex ie Campus West, Campus East and the Science Park as well as the proposed number for ST27. This is to indicate the true impact on surrounding infrastructure and local communities.

Powered by SurveyMonkey

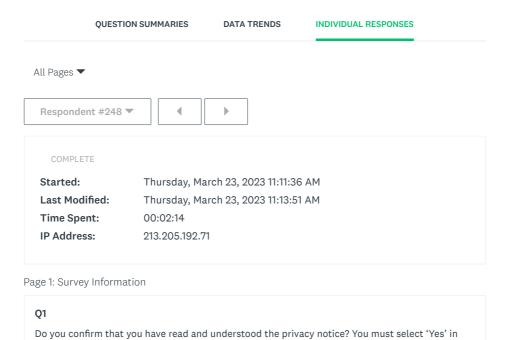
Check out our sample surveys and create your own now!








City of York Local Plan Modifications Consultation 2023



Page 2: Register for consultation

order to take the survey.



Page 3: Your response

Q5

To which consultation document does this response relate? Please note, links shown beside each option are for associated documents.

Share Link COPY



SIGN UP FREE



Q6

To which section does this response relate?

Section 7: Education

Page 5: Section 2: Vision

Q7

To which modification does this response relate?

Respondent skipped this question

Page 6: Section 3: Spatial Strategy

Q8

To which modification does this response relate?

Respondent skipped this question

Page 7: Section 4: Economy and Retail

Q9

To which modification does this response relate?

Respondent skipped this question

Page 8: Section 5: Housing

Q10

To which modification does this response relate?

Respondent skipped this question

Page 9: Section 6: Health and Wellbeing

Q11

To which modification does this response relate?

Respondent skipped this question

Page 10: Section 7: Education

Q12

To which modification does this response relate?

MM7.7 Policy ED3: Campus East

Page 11: Section 8: Placemaking, Heritage, Design and Culture

Q13

To which modification does this response relate?

Respondent skipped this question

Share Link

COPY

459 responses

Q14

To which modification does this response relate?

Respondent skipped this question

Page 13: Section 10: Managing Development in the Green Belt

Q15

To which modification does this response relate?

Respondent skipped this question

Page 14: Section 11: Climate Change

Q16

To which modification does this response relate?

Respondent skipped this question

Page 15: Section 12: Environmental Quality and Flood Risk

Q17

To which modification does this response relate?

Respondent skipped this question

Page 16: Section 14: Transport and Communications

Q18

To which modification does this response relate?

 $\label{eq:Respondent} \textbf{Respondent skipped this question}$

Page 17: Section 15: Delivery and Monitoring

Q19

To which modification does this response relate?

 $\label{eq:Respondent} \textbf{Respondent skipped this question}$

Page 18: Proposed Policy Map Modifications

020

To which modification does this response relate?

Respondent skipped this question

Page 19: New evidence documents

Q21

To which evidence document does this response relate?

Respondent skipped this question

Page 20: Comment Form

Q22

Do you support or object to the proposed modification(s)?

Object

Q23

If you object, please select your reason from the list below (select all that apply):

Not positively prepared - i.e. strategy will not meet development needs

Not justified - i.e. there is no evidence to justify the modification

Q24

Please set out the reasoning behind your support or objection: Please note there is a 1000 character limit, therefore if your reason for support or objection is longer than this, please summarise the main issues raised.

p.86 ED3 change to 23% density restriction, Campus East The lifting of the 23% restriction on building density on Campus East should be spelt out in the main modifications not left as a note. CYC have not sufficiently justified allowing both increased density of development and expansion of the University in ST27. We request the strongest possible evidence to support CYC over-ruling the Minister of State decision of 2007on both the density and the boundaries. Please see supporting documentation. p 87 (iii) p.84 Please add a fourth bullet point indicating the total number of car parking spaces across the entire university complex ie Campus West, Campus East and the Science Park as well as the proposed number for ST27. This is to indicate the true impact on surrounding infrastructure and local communities.

Powered by SurveyMonkey

Check out our sample surveys and create your own now!

Education MM7.7 Supporting Documentation

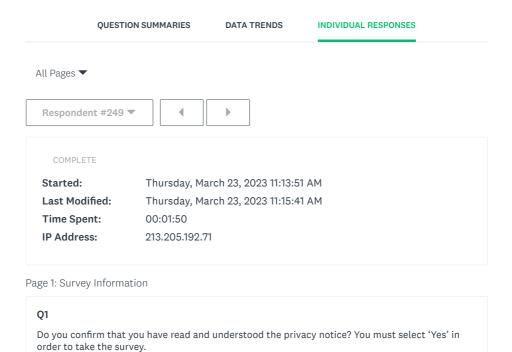
The proposal to both expand Campus East beyond the boundaries approved by the Minister of State 2007, and also to remove the density percentage restriction, can only be seen as dishonourable behaviour by CYC and the University of York. Heslington and other neighbouring communities have appealed for Campus East to be kept within its original bounds. If expansion is proven to be necessary (and we await the independent evidence for this, see MM3.78), we ask CYC to review the percentage density restriction, in the first instance, before allowing other more damaging changes. While we do not welcome an increased density of development on Campus East, in practice urbanisation within the site is a fact. The expansion of the total area of the site is far more damaging, would add to urban sprawl and impact directly on the quality of life, and right to enjoyment of their property, of existing York residents.








City of York Local Plan Modifications Consultation 2023



Page 2: Register for consultation



Page 3: Your response

Q5

To which consultation document does this response relate? Please note, links shown beside each option are for associated documents.



SIGN UP FREE



Q6

To which section does this response relate?

Section 9: Green Infrastructure

Page 5: Section 2: Vision

Q7

To which modification does this response relate?

Respondent skipped this question

Page 6: Section 3: Spatial Strategy

Q8

To which modification does this response relate?

Respondent skipped this question

Page 7: Section 4: Economy and Retail

Q9

To which modification does this response relate?

Respondent skipped this question

Page 8: Section 5: Housing

010

To which modification does this response relate?

Respondent skipped this question

Page 9: Section 6: Health and Wellbeing

Q11

To which modification does this response relate?

Respondent skipped this question

Page 10: Section 7: Education

Q12

To which modification does this response relate?

Respondent skipped this question

Page 11: Section 8: Placemaking, Heritage, Design and Culture

Q13

To which modification does this response relate?

Respondent skipped this question

Share Link

COPY

459 responses

Q14

To which modification does this response relate?

MM9.3 Policy GI2: Biodiversity and Access to Nature

Page 13: Section 10: Managing Development in the Green Belt

Q15

To which modification does this response relate?

Respondent skipped this question

Page 14: Section 11: Climate Change

Q16

To which modification does this response relate?

Respondent skipped this question

Page 15: Section 12: Environmental Quality and Flood Risk

Q17

To which modification does this response relate?

Respondent skipped this question

Page 16: Section 14: Transport and Communications

Q18

To which modification does this response relate?

 $\label{eq:Respondent} \textbf{Respondent skipped this question}$

Page 17: Section 15: Delivery and Monitoring

Q19

To which modification does this response relate?

 $\label{eq:Respondent} \textbf{Respondent skipped this question}$

Page 18: Proposed Policy Map Modifications

020

To which modification does this response relate?

Respondent skipped this question

Page 19: New evidence documents

Q21

To which evidence document does this response relate?

Respondent skipped this question

Page 20: Comment Form

Q22

Do you support or object to the proposed modification(s)?

Support

Q23

If you object, please select your reason from the list below (select all that apply):

Respondent skipped this question

Q24

Please set out the reasoning behind your support or objection:Please note there is a 1000 character limit, therefore if your reason for support or objection is longer than this, please summarise the main issues raised.

p.100 (v) We support this enhanced protection. It is important that infrastructure is taken account of when planning, particularly transport infrastructure e.g. ST15 to A64 which will impact green belt, veteran native woodland and introduce light, noise and emissions pollution. For each bullet point (i) to (v) we suggest the phrase "and its associated infrastructure" is added after "development". This would clarify that the impact of the infrastructure on biodiversity may be as great, if not greater than, the development itself and ensure that infrastructure mitigation is not overlooked or down-graded to a secondary consideration.

Powered by SurveyMonkey

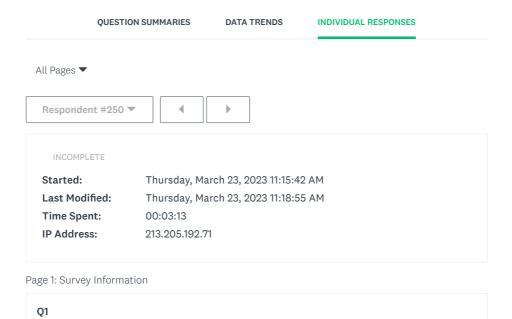
Check out our sample surveys and create your own now!







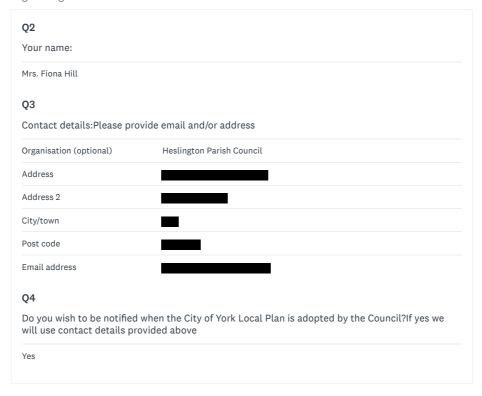
City of York Local Plan Modifications Consultation 2023



Do you confirm that you have read and understood the privacy notice? You must select 'Yes' in

Page 2: Register for consultation

order to take the survey.



Page 3: Your response

Q5

To which consultation document does this response relate? Please note, links shown beside each option are for associated documents.



SIGN UP FREE



Q6

To which section does this response relate?

Section 15: Delivery and Monitoring

Page 5: Section 2: Vision

Q7

To which modification does this response relate?

Respondent skipped this question

Page 6: Section 3: Spatial Strategy

Q8

To which modification does this response relate?

Respondent skipped this question

Page 7: Section 4: Economy and Retail

Q9

To which modification does this response relate?

Respondent skipped this question

Page 8: Section 5: Housing

010

To which modification does this response relate?

Respondent skipped this question

Page 9: Section 6: Health and Wellbeing

Q11

To which modification does this response relate?

Respondent skipped this question

Page 10: Section 7: Education

Q12

To which modification does this response relate?

Respondent skipped this question

Page 11: Section 8: Placemaking, Heritage, Design and Culture

Q13

To which modification does this response relate?

Respondent skipped this question

Share Link

COPY

459 responses

Q14

To which modification does this response relate?

Respondent skipped this question

Page 13: Section 10: Managing Development in the Green Belt

015

To which modification does this response relate?

Respondent skipped this question

Page 14: Section 11: Climate Change

Q16

To which modification does this response relate?

Respondent skipped this question

Page 15: Section 12: Environmental Quality and Flood Risk

Q17

To which modification does this response relate?

Respondent skipped this question

Page 16: Section 14: Transport and Communications

Q18

To which modification does this response relate?

 $\label{eq:Respondent} \textbf{Respondent skipped this question}$

Page 17: Section 15: Delivery and Monitoring

Q19

To which modification does this response relate?

MM15.1 Policy DM1: Infrastructure and Developer Contributions

Page 18: Proposed Policy Map Modifications

020

To which modification does this response relate?

Respondent skipped this question

Page 19: New evidence documents

Q21

To which evidence document does this response relate?

Respondent skipped this question

Page 20: Comment Form

Q22

Do you support or object to the proposed modification(s)?

Object

Q23

If you object, please select your reason from the list below (select all that apply):

Not positively prepared - i.e. strategy will not meet development needs

Not justified - i.e. there is no evidence to justify the modification

Not effective - i.e. it won't work

Not consistent with national policy - i.e. doesn't comply with the law

Q24

Please set out the reasoning behind your support or objection:Please note there is a 1000 character limit, therefore if your reason for support or objection is longer than this, please summarise the main issues raised.

p.100 (v) We support this enhanced protection. It is important that infrastructure is taken account of when planning, particularly transport infrastructure e.g. ST15 to A64 which will impact green belt, veteran native woodland and introduce light, noise and emissions pollution. For each bullet point (i) to (v) we suggest the phrase "and its associated infrastructure" is added after "development". This would clarify that the impact of the infrastructure on biodiversity may be as great, if not greater than, the development itself and ensure that infrastructure mitigation is not overlooked or down-graded to a secondary consideration.

Powered by SurveyMonkey

Check out our sample surveys and create your own now!

From: rose hilton
Sent: 06 June 2023 12:04

To: Goodall, Gail **Cc:** Pauline Bramley

Subject: Re: main modification comments submission process

This email originated from outside of the organisation. Do not click links or open attachments unless you recognise the sender and know the content is safe.

Thank you for sending this through. We appreciate being able to check what you have logged against what we submitted. We appreciate that personal details have not been redacted and will treat the material accordingly. Unfortunately one of our submitted responses is missing from your document as follows:

Delivery and Planning MM15.1

P131 15.1 It is not sound to plan at a strategic level for unviable developments. We therefore suggest the following addition to the second paragraph in this section as shown below in bold.

"Where developers demonstrate that there are exceptional circumstances, which had not arisen during the consultation and hearings processes, which justify the need for a viability assessment at the application stage, the Council will consider the assessment."

The rationale for this amendment is that doubts expressed previously about viability should not be brought forward as exceptional circumstances by developers.

As there were also a couple of repeated responses, we hope that you can confirm that this is just a slip up and we look forward to receiving your confirmation that this has indeed been logged.

wrote:

Yours Sincerely Rose Hilton

On Friday, 26 May 2023 at 11:16:29 BST, Goodall, Gail

Good Morning Rose

Further to your email, I attach Heslington Parish Council's submission to the Proposed Main Modifications consultation; this collates responses received via survey monkey with the submitted attachments.

While all submitted representations have been provided to the Planning Inspectorate, we have not yet made these publicly available. We are currently in the process of redacting contact information as per the published privacy notice. Redacted copies will be available online in due course https://www.york.gov.uk/planning-policy/local-plan-proposed-main-modifications-consultation-february-2023/4

Kind regards

Gail

Gail Goodall | Strategic Planning Policy Officer

t: | e:

City of York Council | Strategic Planning Policy

Directorate of Place | West Offices | Station Rise | York | YO1 6GA www.york.gov.uk | facebook.com/cityofyork | @CityofYork

From: rose hilton

Sent: 24 May 2023 16:22
To: localplan@york.gov.uk
Cc: Parish Council Heslington

; Pauline Bramley

Subject: Re: main modification comments submission process

This email originated from outside of the organisation. Do not click links or open attachments unless you recognise the sender and know the content is safe.

Good afternoon.

Just further to this, Alison, we were wondering whether it is possible to action as per below now? We see that the responses to the main modifications consultation are now posted on the website but there does not seem to be any easy way for members of the public to look at the submissions for a specific modification. With that in mind it would be most helpful if our submissions could be circulated back as you proposed. We do of course have draft copies but we had to make some alterations "on the hoof" to fit the on-line form so we would like exact wording to go on our website.

In case it makes it easier, below is a list of all the MMs we commented on. We do not need copies of supported documentation as we have that in PDF format.

Many thanks for your help

Rose.

MMs Spatial: 3.17, 3.51, 3.52, 3.53, 3.54, 3.55, 3.56, 3.57, 3.58, 3.77, 3.78

MMs Education 7.1, 7.3, 7.4, 7.7

MMs Green Infrastructure 9.3

MMs Delivery and Planning 15.1

On Monday, 20 March 2023 at 15:53:32 GMT, localplan@york.gov.uk wrote:

Hi Rose

Thanks for your email. The current consultation closes next Monday 27th March after which point we will have a copy of all of the responses submitted to us via our online form. Following this we will be able to extract and circulate back to you any completed records submitted by Heslington Parish Council.

With our best intentions, this may take us a few days to process the data but I am happy to ask the team to do this following the close of consultation for your records. Additionally, we will be making redacted submissions available similarly to our previous consultations. This will take more time but will be available via our consultation webpage in due course.

Regards

Alison

Alison Cooke | Head of Strategic Planning Policy (she/her)

e:

City of York Council | Strategic Planning Policy

Directorate of Place|West Offices |Station Rise |York YO1 6GA

www.york.gov.uk | facebook.com/cityofyork |@CityofYork

Working Days: Monday, Tuesday and Thursday

From: rose hilton Sent: 20 March 2023 13:26 To: localplan@york.gov.uk Cc: Parish Council Heslington ; Pauline Bramley Subject: main modification comments submission process This email originated from outside of the organisation. Do not click links or open attachments unless you recognise the sender and know the content is safe. Good Morning, Can you advise us whether or not it will be possible to save a copy of our submitted responses other than extracting them back out of the CYC site once published? This would be to enable us to save our formal responses in our records and share with our community. Thank you Rose Rose Hilton Vice Chair Heslington Parish Council Help protect the environment! please don't print this email unless you really need to.

This communication is from City of York Council.

The information contained within, and in any attachment(s), is confidential and legally privileged. It is for the exclusive use of the intended recipient(s). If you are not the intended recipient(s), please note that any form of distribution, copying or use of this communication, or the information within, is strictly prohibited and may be unlawful. Equally, you must not disclose all, or part, of its contents to any other person.

If you have received this communication in error, please return it immediately to the sender, then delete and destroy any copies of it.

City of York Council disclaims any liability for action taken in reliance on the content of this communication.

City of York Council respects your privacy. For more information on how we use your personal data, please visit https://www.york.gov.uk/privacy

Help protect the environment! please don't print this email unless you really need to.

This communication is from City of York Council.

The information contained within, and in any attachment(s), is confidential and legally privileged. It is for the exclusive use of the intended recipient(s). If you are not the intended recipient(s), please note that any form of distribution, copying or use of this communication, or the information within, is strictly prohibited and may be unlawful. Equally, you must not disclose all, or part, of its contents to any other person.

If you have received this communication in error, please return it immediately to the sender, then delete and destroy any copies of it.

City of York Council disclaims any liability for action taken in reliance on the content of this communication.

City of York Council respects your privacy. For more information on how we use your personal data, please visit https://www.york.gov.uk/privacy