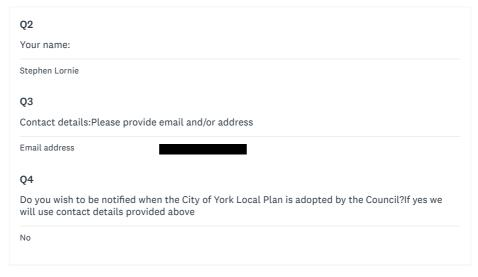




QUESTION SUMMARIES DATA TRENDS INDIVIDUAL RESPONSES All Pages ▼ Respondent #96 ▼ COMPLETE Started: Thursday, March 02, 2023 2:20:08 PM Last Modified: Thursday, March 02, 2023 2:51:07 PM Time Spent: 00:30:59 IP Address: 143.159.147.202 Page 1: Survey Information Do you confirm that you have read and understood the privacy notice? You must select 'Yes' in order to take the survey. Page 2: Register for consultation



Page 3: Your response

To which consultation document does this response relate? Please note, links shown beside each option are for associated documents.

Proposed Main Modifications - link

Page 4: Proposed Main Modifications

Q6

To which section does this response relate?

Share Link COPY





Q7

To which modification does this response relate?

Respondent skipped this question

Page 6: Section 3: Spatial Strategy

Q8

To which modification does this response relate?

MM3.1 Policy SS1: Delivering Sustainable Growth for York

Page 7: Section 4: Economy and Retail

Q9

To which modification does this response relate?

Respondent skipped this question

Page 8: Section 5: Housing

Q10

To which modification does this response relate?

Respondent skipped this question

Page 9: Section 6: Health and Wellbeing

Q11

To which modification does this response relate?

Respondent skipped this question

Page 10: Section 7: Education

Q12

To which modification does this response relate?

Respondent skipped this question

Page 11: Section 8: Placemaking, Heritage, Design and Culture

Q13

To which modification does this response relate?

Respondent skipped this question

Page 12: Section 9: Green Infrastructure

Q14

To which modification does this response relate?

Respondent skipped this question

Share Link

COPY

To which modification does this response relate?

Respondent skipped this question

Page 14: Section 11: Climate Change

Q16

To which modification does this response relate?

Respondent skipped this question

Page 15: Section 12: Environmental Quality and Flood Risk

Q17

To which modification does this response relate?

Respondent skipped this question

Page 16: Section 14: Transport and Communications

Q18

To which modification does this response relate?

Respondent skipped this question

Page 17: Section 15: Delivery and Monitoring

Q19

To which modification does this response relate?

Respondent skipped this question

Page 18: Proposed Policy Map Modifications

Q20

To which modification does this response relate?

PMM24 - Edge of Monks Cross/Vanguard Car parks (Policies Map North) link

Page 19: New evidence documents

Q21

To which evidence document does this response relate?

Respondent skipped this question

Page 20: Comment Form

Q22

Do you support or object to the proposed modification(s)?

Respondent skipped this question

Q23

If you object, please select your reason from the list below (select all that apply):

Not positively prepared - i.e. strategy will not meet development needs

Please set out the reasoning behind your support or objection:Please note there is a 1000 character limit, therefore if your reason for support or objection is longer than this, please summarise the main issues raised.

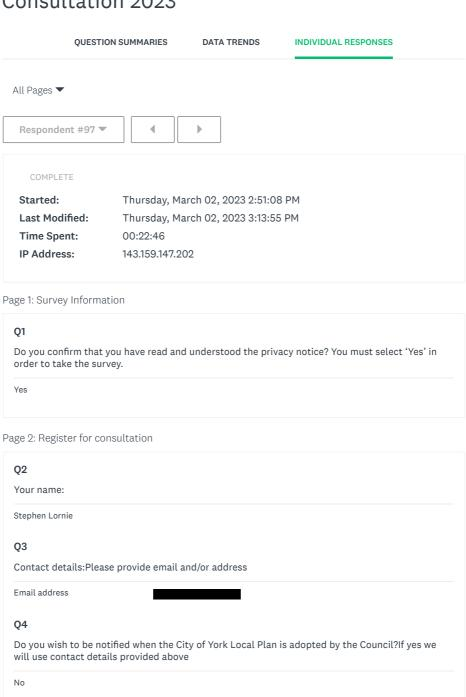
Targeting only 45% of affordable housing need is an admission that the plan fails to meet said identified need?

Powered by SurveyMonkey









Page 3: Your response

0.5

To which consultation document does this response relate? Please note, links shown beside each option are for associated documents.

Proposed Main Modifications - link

Page 4: Proposed Main Modifications

Q6

To which section does this response relate?

Share Link







Q7

To which modification does this response relate?

Respondent skipped this question

Page 6: Section 3: Spatial Strategy

Q8

To which modification does this response relate?

MM3.42 Policy SS12: Land West of Wigginton Road

Page 7: Section 4: Economy and Retail

Q9

To which modification does this response relate?

Respondent skipped this question

Page 8: Section 5: Housing

Q10

To which modification does this response relate?

Respondent skipped this question

Page 9: Section 6: Health and Wellbeing

Q11

To which modification does this response relate?

Respondent skipped this question

Page 10: Section 7: Education

Q12

To which modification does this response relate?

Respondent skipped this question

Page 11: Section 8: Placemaking, Heritage, Design and Culture

Q13

To which modification does this response relate?

Respondent skipped this question

Page 12: Section 9: Green Infrastructure

Q14

To which modification does this response relate?

 $\label{eq:Respondent} \textbf{Respondent skipped this question}$

Share Link

COPY

To which modification does this response relate?

Respondent skipped this question

Page 14: Section 11: Climate Change

Q16

To which modification does this response relate?

Respondent skipped this question

Page 15: Section 12: Environmental Quality and Flood Risk

Q17

To which modification does this response relate?

Respondent skipped this question

Page 16: Section 14: Transport and Communications

Q18

To which modification does this response relate?

Respondent skipped this question

Page 17: Section 15: Delivery and Monitoring

019

To which modification does this response relate?

Respondent skipped this question

Page 18: Proposed Policy Map Modifications

Q20

To which modification does this response relate?

Respondent skipped this question

Page 19: New evidence documents

Q21

To which evidence document does this response relate?

 $\label{eq:Respondent} \textbf{Respondent skipped this question}$

Page 20: Comment Form

Q22

Do you support or object to the proposed modification(s)?

Object

Q23

If you object, please select your reason from the list below (select all that apply):

Not positively prepared - i.e. strategy will not meet development needs

Not justified - i.e. there is no evidence to justify the modification

Q24

Please set out the reasoning behind your support or objection:Please note there is a 1000 character limit, therefore if your reason for support or objection is longer than this, please summarise the main issues raised.

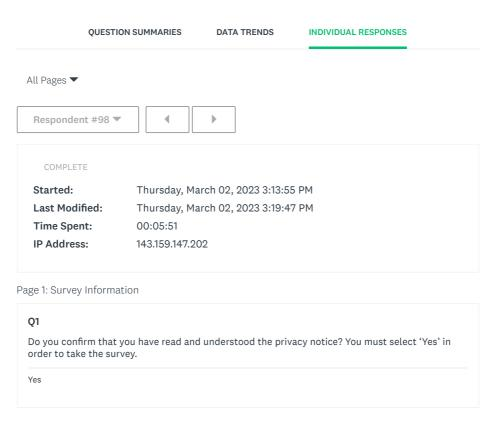
Deleting the reference to a dedicated public transport route across the A1237 ring road is contrary to commitments C-D1 and C-D7 made in York's adopted Enhanced Partnership and Bus Service Improvement Plan.

Powered by SurveyMonkey

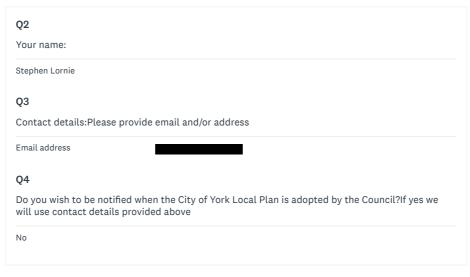








Page 2: Register for consultation



Page 3: Your response

Q5

To which consultation document does this response relate? Please note, links shown beside each option are for associated documents.

Proposed Main Modifications - link

Page 4: Proposed Main Modifications

Q6

To which section does this response relate?

Share Link







Q7

To which modification does this response relate?

Respondent skipped this question

Page 6: Section 3: Spatial Strategy

Q8

To which modification does this response relate?

MM3.44 Policy SS12: Land West of Wigginton Road

Page 7: Section 4: Economy and Retail

Q9

To which modification does this response relate?

Respondent skipped this question

Page 8: Section 5: Housing

Q10

To which modification does this response relate?

Respondent skipped this question

Page 9: Section 6: Health and Wellbeing

Q11

To which modification does this response relate?

Respondent skipped this question

Page 10: Section 7: Education

Q12

To which modification does this response relate?

Respondent skipped this question

Page 11: Section 8: Placemaking, Heritage, Design and Culture

Q13

To which modification does this response relate?

Respondent skipped this question

Page 12: Section 9: Green Infrastructure

Q14

To which modification does this response relate?

Respondent skipped this question

Share Link

COPY

To which modification does this response relate?

Respondent skipped this question

Page 14: Section 11: Climate Change

Q16

To which modification does this response relate?

Respondent skipped this question

Page 15: Section 12: Environmental Quality and Flood Risk

Q17

To which modification does this response relate?

Respondent skipped this question

Page 16: Section 14: Transport and Communications

Q18

To which modification does this response relate?

Respondent skipped this question

Page 17: Section 15: Delivery and Monitoring

Q19

To which modification does this response relate?

Respondent skipped this question

Page 18: Proposed Policy Map Modifications

Q20

To which modification does this response relate?

Respondent skipped this question

Page 19: New evidence documents

Q21

To which evidence document does this response relate?

 $\label{eq:Respondent} \textbf{Respondent skipped this question}$

Page 20: Comment Form

Q22

Do you support or object to the proposed modification(s)?

Respondent skipped this question

Q23

If you object, please select your reason from the list below (select all that apply):

Not positively prepared - i.e. strategy will not meet development needs

Not justified - i.e. there is no evidence to justify the modification

Q24

Please set out the reasoning behind your support or objection:Please note there is a 1000 character limit, therefore if your reason for support or objection is longer than this, please summarise the main issues raised.

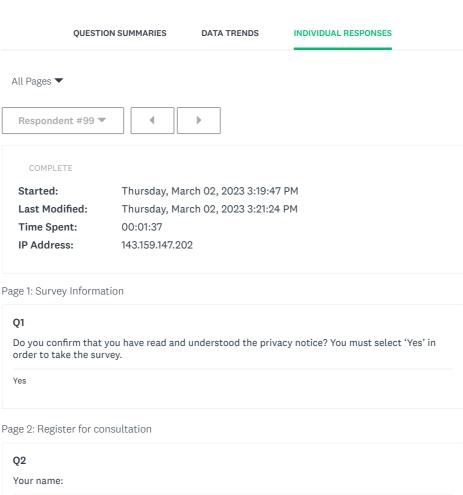
As the proposed Plan only covers a finite number of years and future editions are likely to make further amendments to Green Belt boundaries to permit further developments, it seems odd to require one of the few wholly new settlements to install boundary features that would preclude further extension of the settlement. Indeed, earlier drafts of the plan envisaged such further extension at this site via inclusion of adjacent "safeguarded" land (removed from the greenbelt but not allocated for development during the plan).

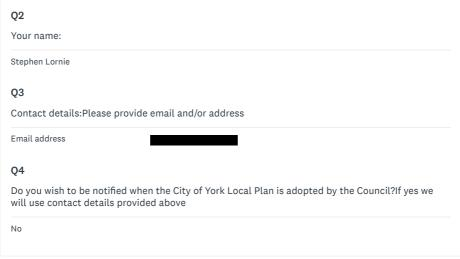
Powered by SurveyMonkey











Page 3: Your response

0.5

To which consultation document does this response relate? Please note, links shown beside each option are for associated documents.

Proposed Main Modifications - link

Page 4: Proposed Main Modifications

Q6

To which section does this response relate?

Share Link







Q7

To which modification does this response relate?

Respondent skipped this question

Page 6: Section 3: Spatial Strategy

Q8

To which modification does this response relate?

MM3.49 Policy SS13: Land West of Elvington Lane

Page 7: Section 4: Economy and Retail

Q9

To which modification does this response relate?

Respondent skipped this question

Page 8: Section 5: Housing

Q10

To which modification does this response relate?

Respondent skipped this question

Page 9: Section 6: Health and Wellbeing

Q11

To which modification does this response relate?

Respondent skipped this question

Page 10: Section 7: Education

Q12

To which modification does this response relate?

Respondent skipped this question

Page 11: Section 8: Placemaking, Heritage, Design and Culture

Q13

To which modification does this response relate?

Respondent skipped this question

Page 12: Section 9: Green Infrastructure

Q14

To which modification does this response relate?

 $\label{eq:Respondent} \textbf{Respondent skipped this question}$

Share Link

COPY

To which modification does this response relate?

Respondent skipped this question

Page 14: Section 11: Climate Change

Q16

To which modification does this response relate?

Respondent skipped this question

Page 15: Section 12: Environmental Quality and Flood Risk

Q17

To which modification does this response relate?

Respondent skipped this question

Page 16: Section 14: Transport and Communications

Q18

To which modification does this response relate?

Respondent skipped this question

Page 17: Section 15: Delivery and Monitoring

Q19

To which modification does this response relate?

Respondent skipped this question

Page 18: Proposed Policy Map Modifications

Q20

To which modification does this response relate?

Respondent skipped this question

Page 19: New evidence documents

Q21

To which evidence document does this response relate?

 $\label{eq:Respondent} \textbf{Respondent skipped this question}$

Page 20: Comment Form

Q22

Do you support or object to the proposed modification(s)?

Object

Q23

If you object, please select your reason from the list below (select all that apply):

Not positively prepared - i.e. strategy will not meet development needs $% \left\{ 1,2,\ldots ,n\right\}$

Not justified - i.e. there is no evidence to justify the modification

Q24

Please set out the reasoning behind your support or objection:Please note there is a 1000 character limit, therefore if your reason for support or objection is longer than this, please summarise the main issues raised.

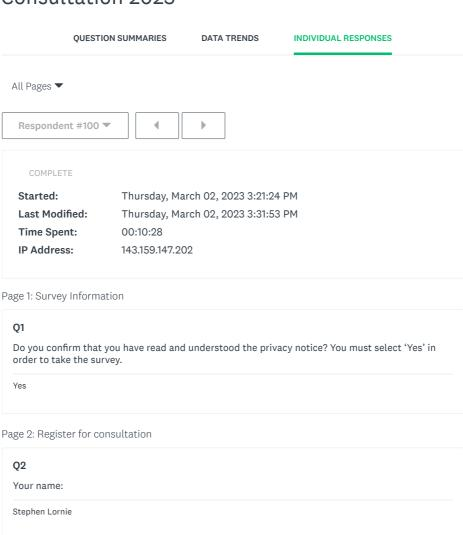
As the proposed Plan only covers a finite number of years and future editions are likely to make further amendments to Green Belt boundaries to permit further developments, it seems odd to require one of the few wholly new settlements to install boundary features that would preclude further extension of the settlement. Indeed, earlier drafts of the plan envisaged such further extension at this site via inclusion of adjacent "safeguarded" land (removed from the greenbelt but not allocated for development during the plan).

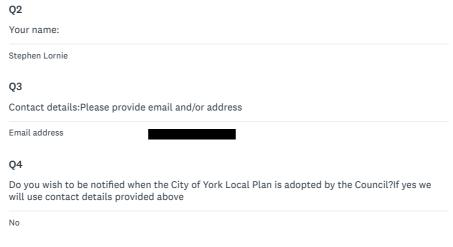
Powered by SurveyMonkey











Page 3: Your response

0.5

To which consultation document does this response relate? Please note, links shown beside each option are for associated documents.

Proposed Main Modifications - link

Page 4: Proposed Main Modifications

Q6

To which section does this response relate?

Share Link









To which modification does this response relate?

Respondent skipped this question

Page 6: Section 3: Spatial Strategy

Q8

To which modification does this response relate?

MM3.78 Policy SS22 Explanation

Page 7: Section 4: Economy and Retail

Q9

To which modification does this response relate?

Respondent skipped this question

Page 8: Section 5: Housing

Q10

To which modification does this response relate?

Respondent skipped this question

Page 9: Section 6: Health and Wellbeing

Q11

To which modification does this response relate?

Respondent skipped this question

Page 10: Section 7: Education

Q12

To which modification does this response relate?

Respondent skipped this question

Page 11: Section 8: Placemaking, Heritage, Design and Culture

Q13

To which modification does this response relate?

Respondent skipped this question

Page 12: Section 9: Green Infrastructure

Q14

To which modification does this response relate?

 $\label{eq:Respondent} \textbf{Respondent skipped this question}$

Share Link

COPY

To which modification does this response relate?

Respondent skipped this question

Page 14: Section 11: Climate Change

Q16

To which modification does this response relate?

Respondent skipped this question

Page 15: Section 12: Environmental Quality and Flood Risk

Q17

To which modification does this response relate?

Respondent skipped this question

Page 16: Section 14: Transport and Communications

Q18

To which modification does this response relate?

Respondent skipped this question

Page 17: Section 15: Delivery and Monitoring

019

To which modification does this response relate?

Respondent skipped this question

Page 18: Proposed Policy Map Modifications

Q20

To which modification does this response relate?

Respondent skipped this question

Page 19: New evidence documents

Q21

To which evidence document does this response relate?

 $\label{eq:Respondent} \textbf{Respondent skipped this question}$

Page 20: Comment Form

Q22

Do you support or object to the proposed modification(s)?

Object

Q23

If you object, please select your reason from the list below (select all that apply):

Respondent skipped this question

Please set out the reasoning behind your support or objection:Please note there is a 1000 character limit, therefore if your reason for support or objection is longer than this, please summarise the main issues raised.

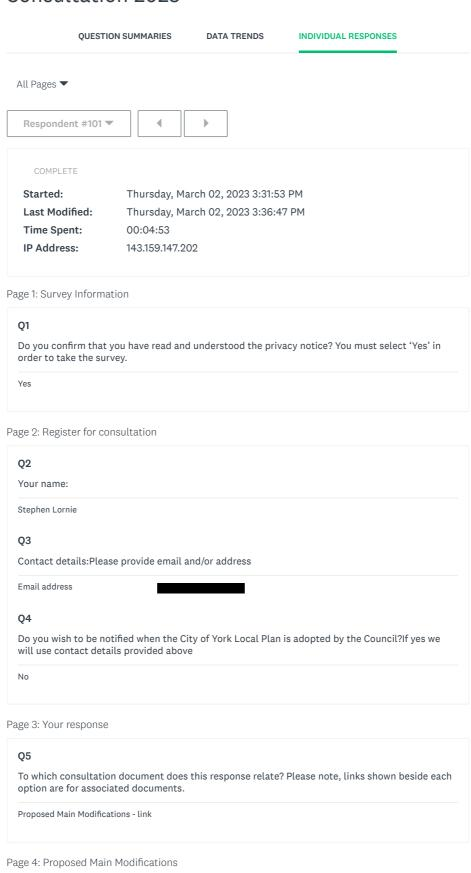
Paragraphs 3.98a and 3.98b seem somewhat repetitive, particularly with regard to boundary mitigation/treatment along the A64. Has this policy change been thoroughly proof-read??

Powered by SurveyMonkey









Share Link

Q6

COPY

To which section does this response relate?





Q7

To which modification does this response relate?

Respondent skipped this question

Page 6: Section 3: Spatial Strategy

Q8

To which modification does this response relate?

Respondent skipped this question

Page 7: Section 4: Economy and Retail

Q9

To which modification does this response relate?

MM4.8 Policy EC5 Explanation - paragraph 4.17

Page 8: Section 5: Housing

Q10

To which modification does this response relate?

Respondent skipped this question

Page 9: Section 6: Health and Wellbeing

Q11

To which modification does this response relate?

Respondent skipped this question

Page 10: Section 7: Education

Q12

To which modification does this response relate?

Respondent skipped this question

Page 11: Section 8: Placemaking, Heritage, Design and Culture

Q13

To which modification does this response relate?

Respondent skipped this question

Page 12: Section 9: Green Infrastructure

Q14

To which modification does this response relate?

 $\label{eq:Respondent} \textbf{Respondent skipped this question}$

Share Link

COPY

To which modification does this response relate?

Respondent skipped this question

Page 14: Section 11: Climate Change

Q16

To which modification does this response relate?

Respondent skipped this question

Page 15: Section 12: Environmental Quality and Flood Risk

Q17

To which modification does this response relate?

Respondent skipped this question

Page 16: Section 14: Transport and Communications

Q18

To which modification does this response relate?

Respondent skipped this question

Page 17: Section 15: Delivery and Monitoring

019

To which modification does this response relate?

Respondent skipped this question

Page 18: Proposed Policy Map Modifications

Q20

To which modification does this response relate?

Respondent skipped this question

Page 19: New evidence documents

Q21

To which evidence document does this response relate?

Respondent skipped this question

Page 20: Comment Form

Q22

Do you support or object to the proposed modification(s)?

Object

Q23

If you object, please select your reason from the list below (select all that apply):

Not justified - i.e. there is no evidence to justify the modification

Please set out the reasoning behind your support or objection:Please note there is a 1000 character limit, therefore if your reason for support or objection is longer than this, please summarise the main issues raised.

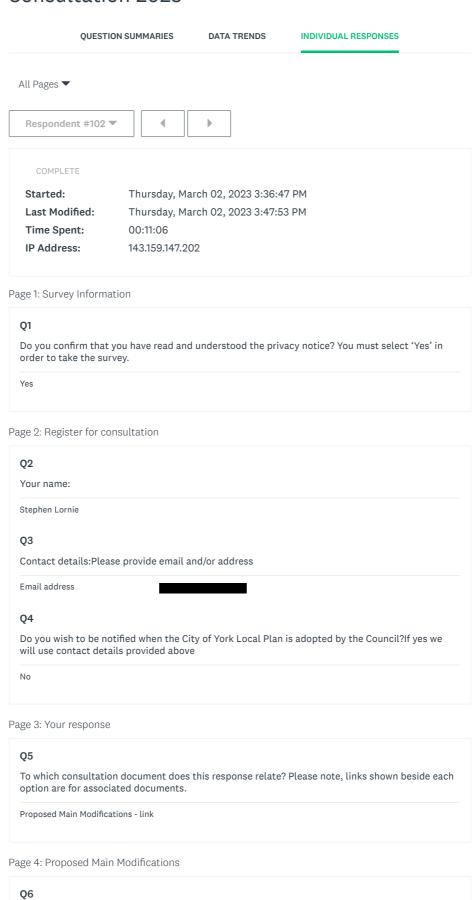
New paragraph seems poorly worded/structured - despite the rationale being "to provide clarity".

Powered by SurveyMonkey









Share Link

COPY

To which section does this response relate?



5

Q7

To which modification does this response relate?

Respondent skipped this question

Page 6: Section 3: Spatial Strategy

Q8

To which modification does this response relate?

Respondent skipped this question

Page 7: Section 4: Economy and Retail

Q9

To which modification does this response relate?

Respondent skipped this question

Page 8: Section 5: Housing

Q10

To which modification does this response relate?

MM5.7 Policy H2 explanation

Page 9: Section 6: Health and Wellbeing

Q11

To which modification does this response relate?

Respondent skipped this question

Page 10: Section 7: Education

Q12

To which modification does this response relate?

Respondent skipped this question

Page 11: Section 8: Placemaking, Heritage, Design and Culture

Q13

To which modification does this response relate?

Respondent skipped this question

Page 12: Section 9: Green Infrastructure

Q14

To which modification does this response relate?

 $\label{eq:Respondent} \textbf{Respondent skipped this question}$

Share Link

COPY

To which modification does this response relate?

Respondent skipped this question

Page 14: Section 11: Climate Change

Q16

To which modification does this response relate?

Respondent skipped this question

Page 15: Section 12: Environmental Quality and Flood Risk

Q17

To which modification does this response relate?

Respondent skipped this question

Page 16: Section 14: Transport and Communications

Q18

To which modification does this response relate?

Respondent skipped this question

Page 17: Section 15: Delivery and Monitoring

019

To which modification does this response relate?

Respondent skipped this question

Page 18: Proposed Policy Map Modifications

Q20

To which modification does this response relate?

Respondent skipped this question

Page 19: New evidence documents

Q21

To which evidence document does this response relate?

Respondent skipped this question

Page 20: Comment Form

Q22

Do you support or object to the proposed modification(s)?

Object

Q23

If you object, please select your reason from the list below (select all that apply):

Not justified - i.e. there is no evidence to justify the modification

Please set out the reasoning behind your support or objection:Please note there is a 1000 character limit, therefore if your reason for support or objection is longer than this, please summarise the main issues raised.

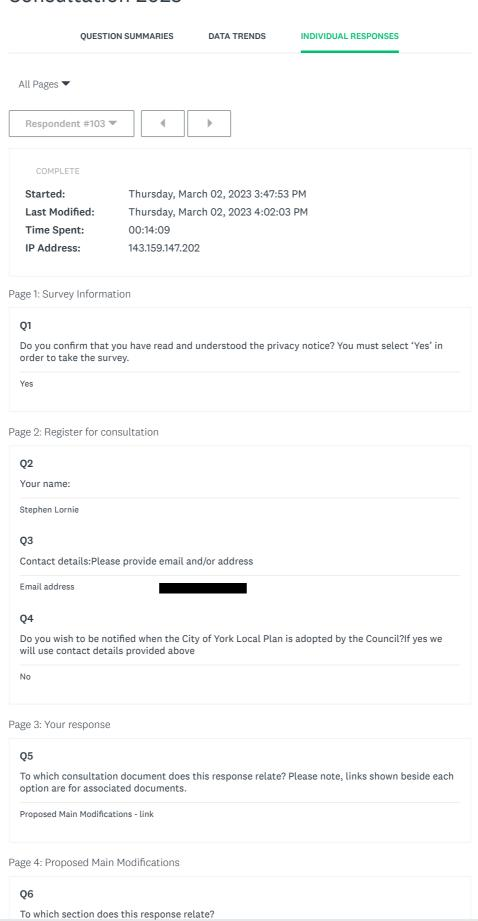
How come Figure 5.2 for density zones has been replaced/updated but the following Figure 5.3 for high frequency public transport corridors has not - despite dating from 2014? That's almost 10 years ago now! Surely this ought to also be updated to reflect a more recent picture of public transport in the city (accepting that "covid" impacts and recent government interventions around bus subsidies are still in flux).

Powered by SurveyMonkey









Share Link

COPY





Q7

To which modification does this response relate?

Respondent skipped this question

Page 6: Section 3: Spatial Strategy

Q8

To which modification does this response relate?

Respondent skipped this question

Page 7: Section 4: Economy and Retail

Q9

To which modification does this response relate?

Respondent skipped this question

Page 8: Section 5: Housing

Q10

To which modification does this response relate?

MM5.22 Policy H10 explanation

Page 9: Section 6: Health and Wellbeing

Q11

To which modification does this response relate?

Respondent skipped this question

Page 10: Section 7: Education

Q12

To which modification does this response relate?

Respondent skipped this question

Page 11: Section 8: Placemaking, Heritage, Design and Culture

Q13

To which modification does this response relate?

Respondent skipped this question

Page 12: Section 9: Green Infrastructure

Q14

To which modification does this response relate?

Respondent skipped this question

Share Link

COPY

To which modification does this response relate?

Respondent skipped this question

Page 14: Section 11: Climate Change

Q16

To which modification does this response relate?

Respondent skipped this question

Page 15: Section 12: Environmental Quality and Flood Risk

Q17

To which modification does this response relate?

Respondent skipped this question

Page 16: Section 14: Transport and Communications

Q18

To which modification does this response relate?

Respondent skipped this question

Page 17: Section 15: Delivery and Monitoring

019

To which modification does this response relate?

Respondent skipped this question

Page 18: Proposed Policy Map Modifications

Q20

To which modification does this response relate?

Respondent skipped this question

Page 19: New evidence documents

Q21

To which evidence document does this response relate?

 $\label{eq:Respondent} \textbf{Respondent skipped this question}$

Page 20: Comment Form

Q22

Do you support or object to the proposed modification(s)?

Object

Q23

If you object, please select your reason from the list below (select all that apply):

Not positively prepared - i.e. strategy will not meet development needs

Not justified - i.e. there is no evidence to justify the modification

Q24

Please set out the reasoning behind your support or objection:Please note there is a 1000 character limit, therefore if your reason for support or objection is longer than this, please summarise the main issues raised.

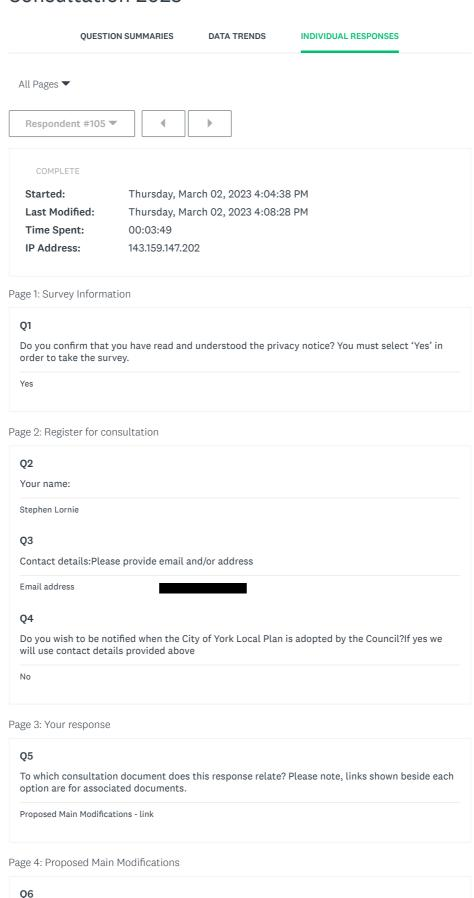
How does deletion of the "artificial subdivision" section of the explanation interact with the addition of the "obviously linked" clause in the actual policy (MM5.21)? It strikes me that artificial subdivision is likely to be one of the key reasons for including the additional clause in the policy, so why remove it from the explanation? Having the wording in the explanation gives weight to the policy and avoids doubt if that clause is ever used to challenge a developer.

Powered by SurveyMonkey









Share Link

COPY

To which section does this response relate?





Q7

To which modification does this response relate?

Respondent skipped this question

Page 6: Section 3: Spatial Strategy

Q8

To which modification does this response relate?

Respondent skipped this question

Page 7: Section 4: Economy and Retail

Q9

To which modification does this response relate?

Respondent skipped this question

Page 8: Section 5: Housing

Q10

To which modification does this response relate?

Respondent skipped this question

Page 9: Section 6: Health and Wellbeing

Q11

To which modification does this response relate?

MM6.4 Policy HW1 explanation - paragraph 6.10

Page 10: Section 7: Education

Q12

To which modification does this response relate?

Respondent skipped this question

Page 11: Section 8: Placemaking, Heritage, Design and Culture

Q13

To which modification does this response relate?

Respondent skipped this question

Page 12: Section 9: Green Infrastructure

Q14

To which modification does this response relate?

 $\label{eq:Respondent} \textbf{Respondent skipped this question}$

Share Link

COPY

To which modification does this response relate?

Respondent skipped this question

Page 14: Section 11: Climate Change

Q16

To which modification does this response relate?

Respondent skipped this question

Page 15: Section 12: Environmental Quality and Flood Risk

Q17

To which modification does this response relate?

Respondent skipped this question

Page 16: Section 14: Transport and Communications

Q18

To which modification does this response relate?

Respondent skipped this question

Page 17: Section 15: Delivery and Monitoring

019

To which modification does this response relate?

Respondent skipped this question

Page 18: Proposed Policy Map Modifications

Q20

To which modification does this response relate?

Respondent skipped this question

Page 19: New evidence documents

Q21

To which evidence document does this response relate?

Respondent skipped this question

Page 20: Comment Form

Q22

Do you support or object to the proposed modification(s)?

Object

Q23

If you object, please select your reason from the list below (select all that apply):

Respondent skipped this question

Please set out the reasoning behind your support or objection:Please note there is a 1000 character limit, therefore if your reason for support or objection is longer than this, please summarise the main issues raised.

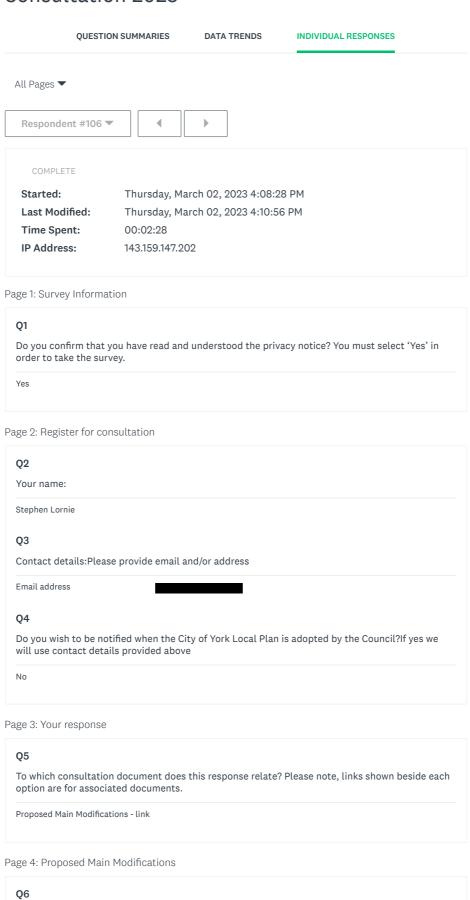
Poor drafting in this section (marked with **, e.g. these two sentences: "Only in such circumstances, and when no alternative community use is possible, a loss of commercial facilities **will** be permitted. Evidence that the facilities have been appropriately marketed for a minimum of **a** two years without success will be required to demonstrate they are unviable."

Powered by SurveyMonkey









To which section does this response relate?

Share Link







Q7

To which modification does this response relate?

Respondent skipped this question

Page 6: Section 3: Spatial Strategy

Q8

To which modification does this response relate?

Respondent skipped this question

Page 7: Section 4: Economy and Retail

Q9

To which modification does this response relate?

Respondent skipped this question

Page 8: Section 5: Housing

Q10

To which modification does this response relate?

Respondent skipped this question

Page 9: Section 6: Health and Wellbeing

Q11

To which modification does this response relate?

MM6.5 Policy HW2: New Community Facilities

Page 10: Section 7: Education

Q12

To which modification does this response relate?

Respondent skipped this question

Page 11: Section 8: Placemaking, Heritage, Design and Culture

Q13

To which modification does this response relate?

Respondent skipped this question

Page 12: Section 9: Green Infrastructure

Q14

To which modification does this response relate?

Respondent skipped this question

Share Link

COPY

To which modification does this response relate?

Respondent skipped this question

Page 14: Section 11: Climate Change

Q16

To which modification does this response relate?

Respondent skipped this question

Page 15: Section 12: Environmental Quality and Flood Risk

Q17

To which modification does this response relate?

Respondent skipped this question

Page 16: Section 14: Transport and Communications

Q18

To which modification does this response relate?

Respondent skipped this question

Page 17: Section 15: Delivery and Monitoring

Q19

To which modification does this response relate?

Respondent skipped this question

Page 18: Proposed Policy Map Modifications

Q20

To which modification does this response relate?

Respondent skipped this question

Page 19: New evidence documents

Q21

To which evidence document does this response relate?

 $\label{eq:Respondent} \textbf{Respondent skipped this question}$

Page 20: Comment Form

Q22

Do you support or object to the proposed modification(s)?

Respondent skipped this question

Q23

If you object, please select your reason from the list below (select all that apply):

Please set out the reasoning behind your support or objection:Please note there is a 1000 character limit, therefore if your reason for support or objection is longer than this, please summarise the main issues raised.

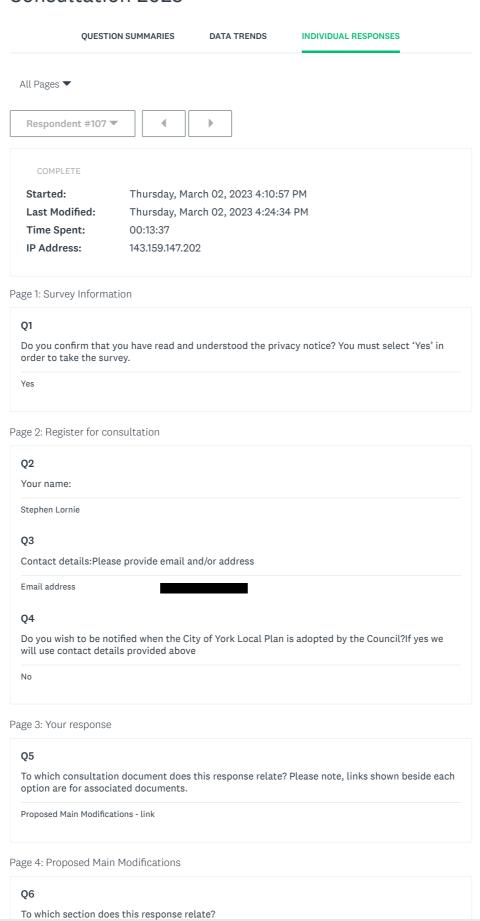
Addition "..where on site provision.." should be a new sentence.

Powered by SurveyMonkey









Share Link

COPY





Q7

To which modification does this response relate?

Respondent skipped this question

Page 6: Section 3: Spatial Strategy

Q8

To which modification does this response relate?

Respondent skipped this question

Page 7: Section 4: Economy and Retail

Q9

To which modification does this response relate?

Respondent skipped this question

Page 8: Section 5: Housing

Q10

To which modification does this response relate?

Respondent skipped this question

Page 9: Section 6: Health and Wellbeing

Q11

To which modification does this response relate?

MM6.9 Policy HW4: Childcare provision

Page 10: Section 7: Education

Q12

To which modification does this response relate?

Respondent skipped this question

Page 11: Section 8: Placemaking, Heritage, Design and Culture

Q13

To which modification does this response relate?

Respondent skipped this question

Page 12: Section 9: Green Infrastructure

Q14

To which modification does this response relate?

 $\label{eq:Respondent} \textbf{Respondent skipped this question}$

Share Link

COPY

To which modification does this response relate?

Respondent skipped this question

Page 14: Section 11: Climate Change

Q16

To which modification does this response relate?

Respondent skipped this question

Page 15: Section 12: Environmental Quality and Flood Risk

Q17

To which modification does this response relate?

Respondent skipped this question

Page 16: Section 14: Transport and Communications

Q18

To which modification does this response relate?

Respondent skipped this question

Page 17: Section 15: Delivery and Monitoring

Q19

To which modification does this response relate?

Respondent skipped this question

Page 18: Proposed Policy Map Modifications

Q20

To which modification does this response relate?

Respondent skipped this question

Page 19: New evidence documents

Q21

To which evidence document does this response relate?

Respondent skipped this question

Page 20: Comment Form

Q22

Do you support or object to the proposed modification(s)?

Respondent skipped this question

Q23

If you object, please select your reason from the list below (select all that apply):

Please set out the reasoning behind your support or objection:Please note there is a 1000 character limit, therefore if your reason for support or objection is longer than this, please summarise the main issues raised.

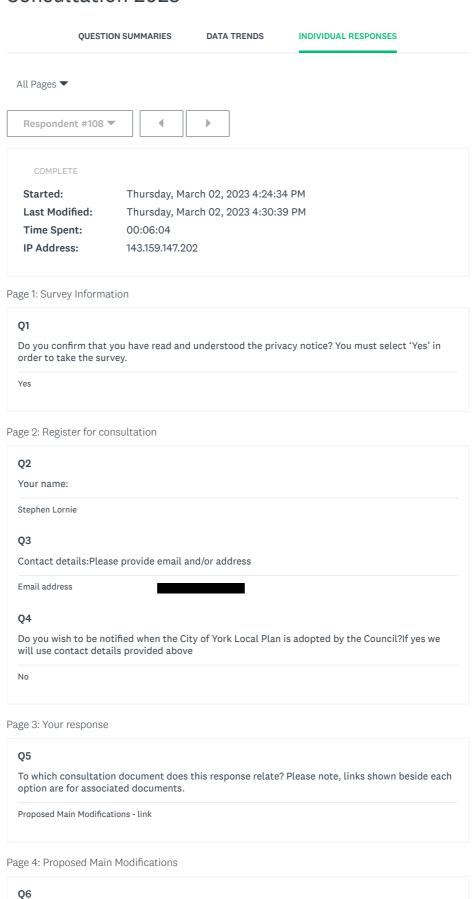
RE addition of "This will be secured as part of the planning permission or S106 agreement." - is this S106 or CIL? (separate consultation ongoing)

Powered by SurveyMonkey









Share Link

COPY

To which section does this response relate?





Q7

To which modification does this response relate?

Respondent skipped this question

Page 6: Section 3: Spatial Strategy

Q8

To which modification does this response relate?

Respondent skipped this question

Page 7: Section 4: Economy and Retail

Q9

To which modification does this response relate?

Respondent skipped this question

Page 8: Section 5: Housing

Q10

To which modification does this response relate?

Respondent skipped this question

Page 9: Section 6: Health and Wellbeing

Q11

To which modification does this response relate?

MM6.10 Policy HW5: Healthcare services

Page 10: Section 7: Education

Q12

To which modification does this response relate?

Respondent skipped this question

Page 11: Section 8: Placemaking, Heritage, Design and Culture

Q13

To which modification does this response relate?

Respondent skipped this question

Page 12: Section 9: Green Infrastructure

Q14

To which modification does this response relate?

Respondent skipped this question

Share Link

COPY

To which modification does this response relate?

Respondent skipped this question

Page 14: Section 11: Climate Change

Q16

To which modification does this response relate?

Respondent skipped this question

Page 15: Section 12: Environmental Quality and Flood Risk

Q17

To which modification does this response relate?

Respondent skipped this question

Page 16: Section 14: Transport and Communications

Q18

To which modification does this response relate?

Respondent skipped this question

Page 17: Section 15: Delivery and Monitoring

Q19

To which modification does this response relate?

Respondent skipped this question

Page 18: Proposed Policy Map Modifications

Q20

To which modification does this response relate?

Respondent skipped this question

Page 19: New evidence documents

Q21

To which evidence document does this response relate?

Respondent skipped this question

Page 20: Comment Form

Q22

Do you support or object to the proposed modification(s)?

Respondent skipped this question

Q23

If you object, please select your reason from the list below (select all that apply):

Please set out the reasoning behind your support or objection:Please note there is a 1000 character limit, therefore if your reason for support or objection is longer than this, please summarise the main issues raised.

What happens when a development site policy or granted planning permission sees a need for additional healthcare services but the respective service (e.g. NHS or other) declines to deliver/co-fund those services?

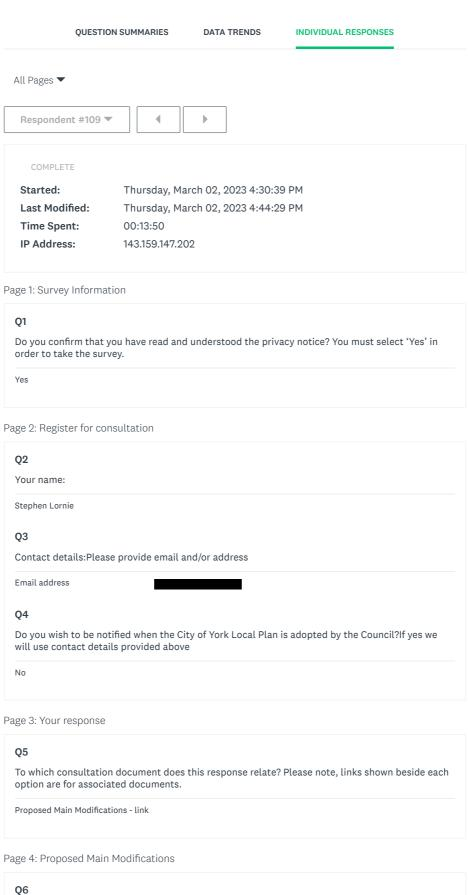
E.g. recent concerns around Lowfield Green and Bishopthorpe. https://yorkmix.com/concern-as-york-health-hub-is-scrapped-as-residents-wait-eight-weeks-to-see-a-gp/ https://www.yorklibdems.org.uk/news/article/only-bishopthorpe-gp-practice-at-risk-of-closure

Powered by SurveyMonkey









Ý

Share Link

To which section does this response relate?

COPY





Q7

To which modification does this response relate?

Respondent skipped this question

Page 6: Section 3: Spatial Strategy

Q8

To which modification does this response relate?

Respondent skipped this question

Page 7: Section 4: Economy and Retail

Q9

To which modification does this response relate?

Respondent skipped this question

Page 8: Section 5: Housing

Q10

To which modification does this response relate?

Respondent skipped this question

Page 9: Section 6: Health and Wellbeing

Q11

To which modification does this response relate?

MM6.11 Policy HW5: Healthcare services

Page 10: Section 7: Education

Q12

To which modification does this response relate?

Respondent skipped this question

Page 11: Section 8: Placemaking, Heritage, Design and Culture

Q13

To which modification does this response relate?

Respondent skipped this question

Page 12: Section 9: Green Infrastructure

Q14

To which modification does this response relate?

 $\label{eq:Respondent} \textbf{Respondent skipped this question}$

Share Link

COPY

To which modification does this response relate?

Respondent skipped this question

Page 14: Section 11: Climate Change

Q16

To which modification does this response relate?

Respondent skipped this question

Page 15: Section 12: Environmental Quality and Flood Risk

Q17

To which modification does this response relate?

Respondent skipped this question

Page 16: Section 14: Transport and Communications

Q18

To which modification does this response relate?

Respondent skipped this question

Page 17: Section 15: Delivery and Monitoring

Q19

To which modification does this response relate?

Respondent skipped this question

Page 18: Proposed Policy Map Modifications

Q20

To which modification does this response relate?

Respondent skipped this question

Page 19: New evidence documents

Q21

To which evidence document does this response relate?

Respondent skipped this question

Page 20: Comment Form

Q22

Do you support or object to the proposed modification(s)?

Respondent skipped this question

Q23

If you object, please select your reason from the list below (select all that apply):

Please set out the reasoning behind your support or objection:Please note there is a 1000 character limit, therefore if your reason for support or objection is longer than this, please summarise the main issues raised.

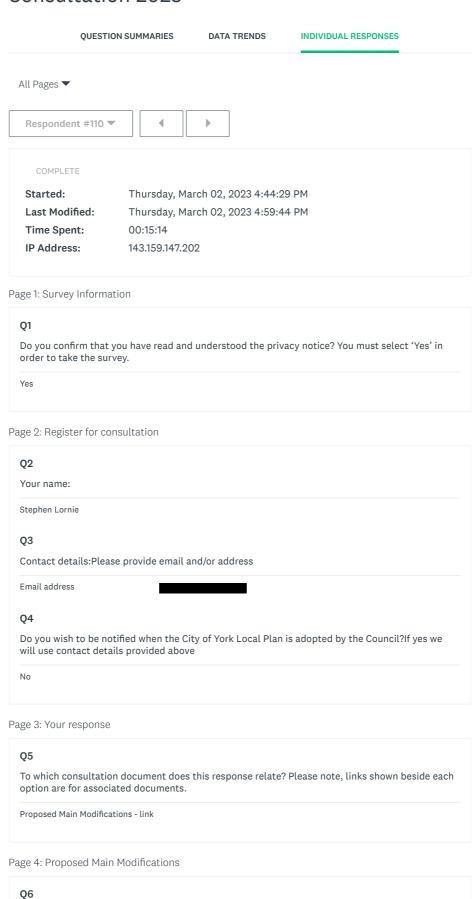
Does the York Hospital site have sufficient space to redevelop and/or expand to meet the needs of York as a growing city? There was speculation last year that any development might ideally be on an entirely different site! https://www.yorkpress.co.uk/news/19997627.old-tired-york-hospital-may-replaced-entirely-new-site/

Powered by SurveyMonkey









Share Link

COPY

To which section does this response relate?





Q7

To which modification does this response relate?

Respondent skipped this question

Page 6: Section 3: Spatial Strategy

Q8

To which modification does this response relate?

Respondent skipped this question

Page 7: Section 4: Economy and Retail

Q9

To which modification does this response relate?

Respondent skipped this question

Page 8: Section 5: Housing

Q10

To which modification does this response relate?

Respondent skipped this question

Page 9: Section 6: Health and Wellbeing

Q11

To which modification does this response relate?

Respondent skipped this question

Page 10: Section 7: Education

Q12

To which modification does this response relate?

MM7.6 Figure 7.1

Page 11: Section 8: Placemaking, Heritage, Design and Culture

Q13

To which modification does this response relate?

Respondent skipped this question

Page 12: Section 9: Green Infrastructure

Q14

To which modification does this response relate?

Respondent skipped this question

Share Link

COPY

To which modification does this response relate?

Respondent skipped this question

Page 14: Section 11: Climate Change

Q16

To which modification does this response relate?

Respondent skipped this question

Page 15: Section 12: Environmental Quality and Flood Risk

Q17

To which modification does this response relate?

Respondent skipped this question

Page 16: Section 14: Transport and Communications

Q18

To which modification does this response relate?

Respondent skipped this question

Page 17: Section 15: Delivery and Monitoring

019

To which modification does this response relate?

Respondent skipped this question

Page 18: Proposed Policy Map Modifications

Q20

To which modification does this response relate?

Respondent skipped this question

Page 19: New evidence documents

Q21

To which evidence document does this response relate?

Respondent skipped this question

Page 20: Comment Form

Q22

Do you support or object to the proposed modification(s)?

Object

Q23

If you object, please select your reason from the list below (select all that apply):

Please set out the reasoning behind your support or objection:Please note there is a 1000 character limit, therefore if your reason for support or objection is longer than this, please summarise the main issues raised.

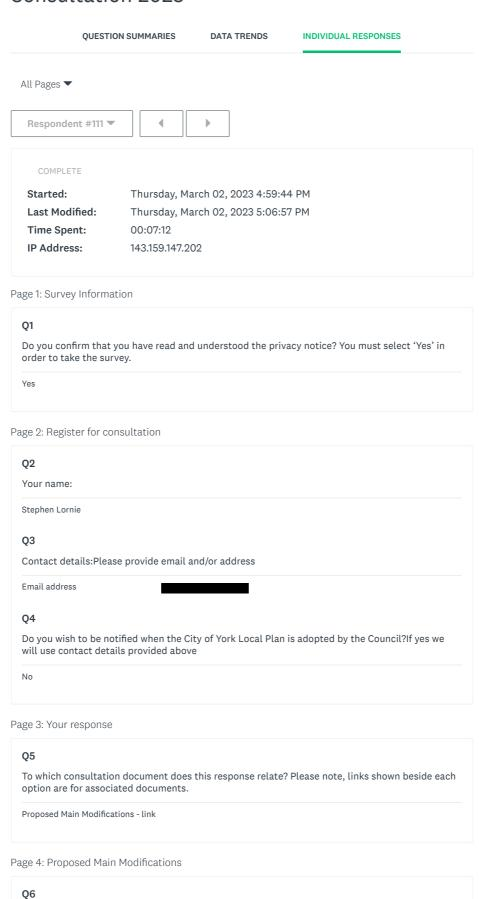
New version of Figure 7.1 does not have a clear distinction between Campus East and Campus West - which is surely an important detail given the separate policies relevant to each site??

Powered by SurveyMonkey









Share Link

COPY

To which section does this response relate?





Q7

To which modification does this response relate?

Respondent skipped this question

Page 6: Section 3: Spatial Strategy

Q8

To which modification does this response relate?

Respondent skipped this question

Page 7: Section 4: Economy and Retail

Q9

To which modification does this response relate?

Respondent skipped this question

Page 8: Section 5: Housing

Q10

To which modification does this response relate?

Respondent skipped this question

Page 9: Section 6: Health and Wellbeing

Q11

To which modification does this response relate?

Respondent skipped this question

Page 10: Section 7: Education

Q12

To which modification does this response relate?

Respondent skipped this question

Page 11: Section 8: Placemaking, Heritage, Design and Culture

Q13

To which modification does this response relate?

MM8.1 Policy D1: Placemaking

Page 12: Section 9: Green Infrastructure

Q14

To which modification does this response relate?

 $\label{eq:Respondent} \textbf{Respondent skipped this question}$

Share Link

COPY

To which modification does this response relate?

Respondent skipped this question

Page 14: Section 11: Climate Change

Q16

To which modification does this response relate?

Respondent skipped this question

Page 15: Section 12: Environmental Quality and Flood Risk

Q17

To which modification does this response relate?

Respondent skipped this question

Page 16: Section 14: Transport and Communications

Q18

To which modification does this response relate?

Respondent skipped this question

Page 17: Section 15: Delivery and Monitoring

019

To which modification does this response relate?

Respondent skipped this question

Page 18: Proposed Policy Map Modifications

Q20

To which modification does this response relate?

Respondent skipped this question

Page 19: New evidence documents

Q21

To which evidence document does this response relate?

Respondent skipped this question

Page 20: Comment Form

Q22

Do you support or object to the proposed modification(s)?

Object

Q23

If you object, please select your reason from the list below (select all that apply):

Please set out the reasoning behind your support or objection:Please note there is a 1000 character limit, therefore if your reason for support or objection is longer than this, please summarise the main issues raised.

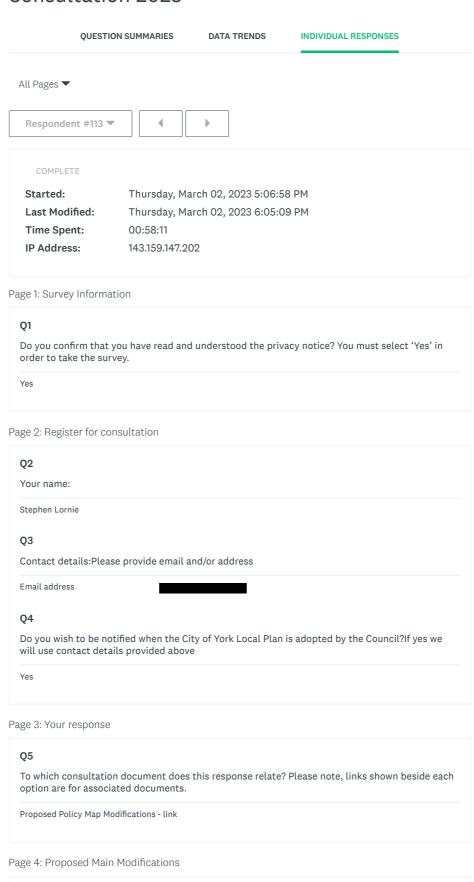
Revised wording would be clearer if "will be refused" comes before the bullet points rather than tagged onto the end of the final bullet.

Powered by SurveyMonkey









Share Link

Q6

COPY

To which section does this response relate?





Q7

To which modification does this response relate?

Respondent skipped this question

Page 6: Section 3: Spatial Strategy

Q8

To which modification does this response relate?

Respondent skipped this question

Page 7: Section 4: Economy and Retail

09

To which modification does this response relate?

Respondent skipped this question

Page 8: Section 5: Housing

Q10

To which modification does this response relate?

Respondent skipped this question

Page 9: Section 6: Health and Wellbeing

Q11

To which modification does this response relate?

Respondent skipped this question

Page 10: Section 7: Education

Q12

To which modification does this response relate?

Respondent skipped this question

Page 11: Section 8: Placemaking, Heritage, Design and Culture

Q13

To which modification does this response relate?

Respondent skipped this question

Page 12: Section 9: Green Infrastructure

Q14

To which modification does this response relate?

 $\label{eq:Respondent} \textbf{Respondent skipped this question}$

Share Link

COPY

To which modification does this response relate?

Respondent skipped this question

Page 14: Section 11: Climate Change

Q16

To which modification does this response relate?

Respondent skipped this question

Page 15: Section 12: Environmental Quality and Flood Risk

Q17

To which modification does this response relate?

Respondent skipped this question

Page 16: Section 14: Transport and Communications

Q18

To which modification does this response relate?

Respondent skipped this question

Page 17: Section 15: Delivery and Monitoring

Q19

To which modification does this response relate?

Respondent skipped this question

Page 18: Proposed Policy Map Modifications

Q20

To which modification does this response relate?

PMM24 - Edge of Monks Cross/Vanguard Car parks (Policies Map North) link

Page 19: New evidence documents

Q21

To which evidence document does this response relate?

Respondent skipped this question

Page 20: Comment Form

Q22

Do you support or object to the proposed modification(s)?

Respondent skipped this question

Q23

If you object, please select your reason from the list below (select all that apply):

Please set out the reasoning behind your support or objection:Please note there is a 1000 character limit, therefore if your reason for support or objection is longer than this, please summarise the main issues raised.

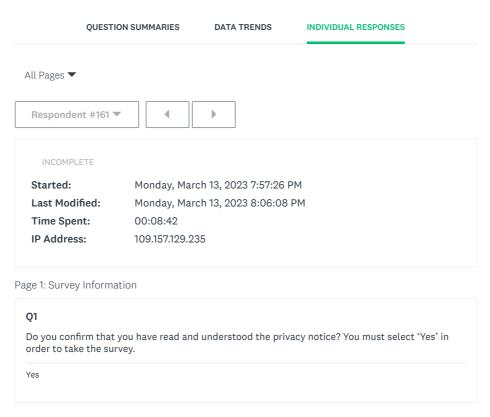
The policy map as shown in PMM24 shows the Existing Openspace at Huntington Stadium has not been corrected to reflect the redevelopment of the stadium site. The pitch is now in a slightly different location than before, and as it is now surrounded on all four sides by stands does it really count as open space??

Powered by SurveyMonkey

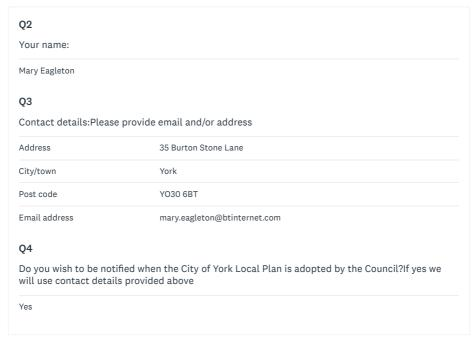








Page 2: Register for consultation



Page 3: Your response

Q5

To which consultation document does this response relate? Please note, links shown beside each option are for associated documents.

Proposed Policy Map Modifications - link

Share Link COPY





Respondent skipped this question

Page 5: Section 2: Vision

Q7

To which modification does this response relate?

Respondent skipped this question

Page 6: Section 3: Spatial Strategy

Q8

To which modification does this response relate?

Respondent skipped this question

Page 7: Section 4: Economy and Retail

Q9

To which modification does this response relate?

Respondent skipped this question

Page 8: Section 5: Housing

Q10

To which modification does this response relate?

 $\label{eq:Respondent} \textbf{Respondent skipped this question}$

Page 9: Section 6: Health and Wellbeing

Q11

To which modification does this response relate?

Respondent skipped this question

Page 10: Section 7: Education

Q12

To which modification does this response relate?

Respondent skipped this question

Page 11: Section 8: Placemaking, Heritage, Design and Culture

Q13

To which modification does this response relate?

Respondent skipped this question

Page 12: Section 9: Green Infrastructure

COPY

Respondent skipped this question

Page 13: Section 10: Managing Development in the Green Belt

Q15

To which modification does this response relate?

Respondent skipped this question

Page 14: Section 11: Climate Change

Q16

To which modification does this response relate?

Respondent skipped this question

Page 15: Section 12: Environmental Quality and Flood Risk

Q17

To which modification does this response relate?

Respondent skipped this question

Page 16: Section 14: Transport and Communications

Q18

To which modification does this response relate?

Respondent skipped this question

Page 17: Section 15: Delivery and Monitoring

Q19

To which modification does this response relate?

Respondent skipped this question

Page 18: Proposed Policy Map Modifications

Q20

To which modification does this response relate?

PMM18 - St. Peter's School (Policies Map North) link

Page 19: New evidence documents

Q21

To which evidence document does this response relate?

Respondent skipped this question

Page 20: Comment Form

Q22

Do you support or object to the proposed modification(s)?

Object

If you object, please select your reason from the list below (select all that apply):

Not positively prepared - i.e. strategy will not meet development needs

Not justified - i.e. there is no evidence to justify the modification $% \left(1\right) =\left(1\right) \left(1$

Q24

Please set out the reasoning behind your support or objection:Please note there is a 1000 character limit, therefore if your reason for support or objection is longer than this, please summarise the main issues raised.

Will not 'conserve and enhance the environment' or York's historic character and will encourage car travel rather than walking or cycling by the river.

Powered by SurveyMonkey