

City of York Local Plan

Proposed Policy Map Modifications

January 2023

Introduction

- 1. The City of York Local Plan was submitted to the Planning Inspectorate in May 2018 with the Local Plan Examination in Public (EiP) commencing in November 2019. There have been four phases of examination hearing sessions with the last closing in September 2022.
- Since the opening of the EIP in 2019, CYC has published and consulted on a series of 'Proposed Modifications' to both the Local Plan itself and the accompanying Local Plan Policies Map (formerly the 'Proposals Map'). These consultations were undertaken in June 2019 [EX/CYC/20] and April 2021 [EX/CYC/58].
- 3. A further schedule of proposed modifications to the Local Plan was published July 2022 [EX/CYC/93a] with a consolidated Proposed Modifications Schedule published on 31 August 2022 [EX/CYC/111]. A Consolidated Policy Map Modifications Schedule was published September 2022 [EX/CYC113]. These three schedules were published on the Local Plan examination website but were not subject to formal consultation.
- 4. CYC is now formally consulting on a consolidated set of Policy Map Modifications as part of the last stage of public consultation on the Local Plan before submitting to the Planning Inspectorate for final consideration.
- 5. This consultation includes <u>all</u> proposed modifications to the Policy Map the Council intend to progress and supersedes all previously issued proposed amendments to the policy map. Where proposed modifications that were published previously are not included in this document, the Council no longer intends to progress them.
- 6. It is also intended to add the boundaries of both the conservation areas and areas of archaeological importance, rather than denoting these areas using a star. However, for the purposes of clarity and ease these are not shown on the maps within this schedule.
- 7. This schedule contains all proposed modifications to the Local Plan policy map in five sections:
 - Strategic Sites Policy Map Amendments
 - Other Policy Map Amendments
 - Greenbelt Boundary Policy Map Amendments (Policies Map North)
 - Greenbelt Boundary Policy Map Amendments (Policies Map South)
 - Additional Amendments
- 8. This Map Modifications Schedule is intended for reference only. As part of the consultation, an online interactive version is available on https://www.york.gov.uk/localplanconsultation2023. Once the Policy Map is adopted a complete online interactive version will be available.

Note: This schedule supersedes all previous policy map modifications schedules.

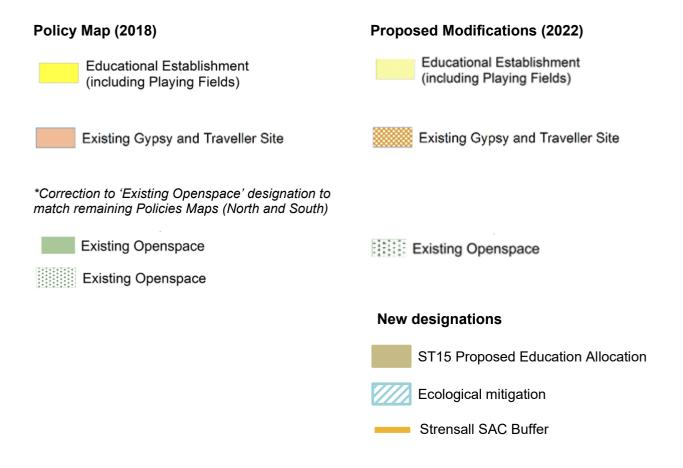
Contents

1. Strate	gic sites policy amendments	9
PMM1	ST15 (Policies Map South)	10
PMM2	ST16 (Policies Map South)	11
PMM3	ST32 (Policies Map City Centre)	12
PMM4	ST35 (Policies Map North)	13
2. Other	Policy Map amendments	14
PMM5	H22 (Policies Map North)	15
PMM6	H23 (Policies Map North)	16
PMM7	H56 (Policies Map North)	17
PMM8	H59 (Policies Map North)	18
PMM9	Strensall Common Special Area of Conservation (SAC) 400m Buffer (Polices Map North)	
PMM10	Strensall Common Special Area of Conservation (SAC) 5500m Buffer (Polices Map North)	
3. Green	belt Boundary amendments (Policies Map North)	21
PMM11	Strensall (Policies Map North)	22
PMM12	Windy Ridge, Huntington (Policies Map North)	23
PMM13	Jockey Lane (Policies Map North)	24
PMM14	Land to the rear of Osbaldwick Village (Policies Map North)	25
PMM15	Land at Hull Road, north of Grimston Bar (Policies Map North)	26
PMM16	Acomb Water Works (Policies Map North)	27
PMM17	Knapton Village (Policies Map North)	28
PMM18	St. Peter's School (Policies Map North)	29
PMM19	Homestead Park (Policies Map North)	30
PMM20	Clifton Park Hospital (Policies Map North)	31
PMM21	Burton Green Primary School (Policies Map North)	32
PMM22	Nestle Factory (Policies Map North)	33
PMM23	The Poppleton Centre (Policies Map North)	34
PMM24	Edge of Monks Cross/Vanguard Car parks (Policies Map North)	35
PMM25	Pottery Lane (Policies Map North)	36
PMM26	Osbaldwick Gypsy and Traveller Site (Policies Map North)	37
PMM27	Derwent Valley Industrial Estate (Policies Map North)	38
PMM28	Stockton on the Forest (Policies Map North)	39
PMM29	York Cricket Club Boundary (Policies Map North)	40
	belt Boundary amendments (Policies Map South)	
PMM30	Imphal Barracks (Policies Map South)	
PMM31	Askham Bryan (Policies Map South)	
PMM32	Moor Lane, Woodthorpe (Policies Map South)	44

PMM33	Little Hob Moor (Policies Map South)	45
PMM34	Campleshon Road Open Space (Policies Map South)	46
PMM35	Elvington Industrial Estate, Elvington (Policies Map South)	47
PMM36	South of Askham Bar Park and Ride (Policies Map South)	48
PMM37	University of York Campus East Western Boundary (Policies Map South)	49
PMM38	Heslington (Policies Map South)	50
PMM39	Heslington, Lane south of University of York Campus West(Policies Map South)	
PMM40	Heslington Road and the Retreat (Policies Map South)	52
PMM41	Germany Beck and Fordlands Road (Policies Map South)	53
PMM42	Rowntree Park (Policies Map South)	54
PMM43	Scarcroft Allotments (Policies Map South)	55
PMM44	York College (Policies Map South)	56
PMM45	Lord Deramores School, Heslington (Policies Map South)	57
PMM46	Elvington Airfield Industrial Estate (Policies Map South)	58
5. Additio	onal amendments	59
PMM47	Vale of York Academy and Bootham Junior School (Policies Map North)	60
PMM48	Haxby Road Primary Academy and Greenfields Community Garden(Policies Map North)	
PMM49	Robert Wilkinson Primary Academy, Strensall (Policies Map North)	62
PMM50	St Peters School (Policies Map North)	63
PMM51	Poppleton Ousebank Primary School (Policies Map North)	64
PMM52	Haxby Proposed Train Station (Policies Map North)	65
PMM53	Scarborough Bridge (Policies Map City Centre)	66
PMM54	The Minster School (Policies Map City Centre)	67
PMM55	Millfield Industrial Estate, Wheldrake (Policies Map South)	68
PMM56	St. Leonard's Hospice, Dringhouses (Policies Map South)	69
PMM57	New Walk Orchard Park (Policies Map South)	70
PMM58	Nelson's Lane Nursing Home, Dringhouses (Policies Map South)	71
PMM59	Acomb Primary School (Policies Map South)	72
PMM60	Hob Stone Court, Hob Moor (Policies Map South)	73
PMM61	Westfield School (Policies Map South)	74
PMM62	Westfield Marsh Open Space (Policies Map South)	75
PMM63	York High School (Policies Map South)	76
PMM64	The Mount School (Policies Map South)	77
PMM65	Conservation Areas	78
PMM66	Areas of Archaeological Interest	81
PMM67	Strensall Common Special Area of Conservation (400m buffer)	82
PMM68	Strensall Common Special Area of Conservation (5500m buffer)	83

Map Key

Policy map key has been updated to reflect corrections and updates to designations of proposed modifications.



Full key shown on page 7 of this document.

Map Key

Policy Maps – North and South (2018)

★ Area of Archeological Importance

Historic Parks and Gardens

City of York Boundary City Centre Boundary - See Seperate Inset Map	Green Infrastructure (Section 9) Existing Openspace	
Spatial Strategy	Proposed New Openspace	
Indicative Strategic Site Access	Nationally Significant Nature Conservation Sites (SAC/SPA/RAMSAR/SSSI)	
Economy and Retail (Section 4)	Sites of Importance to Nature Conservation	
District Retail Centre	(Sincs)	
Strategic Employment	Candidate Sites of Importance to Nature Conservation (Candidate Sincs)	
General Employment	,	
Mixed Use	Local Nature Reserves	
Housing (Section 5)	Managing Apropriate Development	
Strategic Housing	in the Green Belt (Section 10)	
General Housing	Greenbelt	
Student Housing	Waste and Minerals (Section 13)	
Residential Extra Care (C3b)	★ Household Waste and Recycling Sites	
Existing Gypsy and Traveller Site	Transport and Communication (Section 14)	
Proposed Travelling Showpeople Site	Proposed New Railway Stations	
Health and Wellbeing (Section 6)	Existing Park and Ride	
Existing Health Care Facilities	Existing Park and Ride with Potential for Expansion	
	Existing Park and Ride with Potential for Relocation	
Proposed Health Care Facilities	Potential New Bridge/Enhancement	
Education (Section 7)	 Proposed Roundabout Junction Improvements 	
Educational Establishment	 Proposed Strategic Junction Improvements 	
(including Playing Fields) Askham Bryan and York Colleges	Land Safeguarded for Potential Future Transport Schemes	
Existing University Campuses	Strategic Pedestrian/Cycle Corridor Improvements	
Placemaking, Heritage, Design and Culture (Section 9) Conservation Areas		

Policy Map - City Centre inset (2018)

(City Centre Inset)				
	and Outside City Centre			
(;	See Proposals Map North and South)			
	City Centre Boundary			
Economy and Retail (Section 4)				
— F	Primary Shopping Frontage			
<u> </u>	Secondary Shopping Frontage			
Y	ork - Primary Shopping Area			
N.	flixed Use Site (ST5)			
	Castle Gateway Oportunity Area (ST20)			
Housing (Section 5)				
S	Strategic Housing			
(General Housing			
Education (Section 7)				
	Educational Establishment			
· .	Including Playing Fields)			
	Iniversity Campus			
	aking, Heritage, Design ture (Section 9)			
* A	rea of Archaeological Importance			
• (Conservation Area			
	listoric Park and Garden			
N	/linster Precinct			
Green In	frastructure (Section 9)			
E	Existing Openspace			
	Candidiate Site Of Importance to Nature Conservation (Candidate SINC)			
Transport and Communication (Section 14)				
🗾 Y	∕ork Railway Station			
)(F	otential New Bridge/Enhancement			
)(h	ndicative Location for Potential New Bridge			
	Strategic Pedestrian and Cycle mprovement Corridor			

Map Key

Proposed Modifications (2022)

,	
City of York Boundary	Green Infrastructure (Section 9)
City Centre Boundary - See Seperate Inset Map	Existing Openspace
Spatial Strategy	Proposed New Openspace
Indicative Strategic Site Access	Nationally Significant Nature Conservation Sites
Economy and Retail (Section 4)	(SAC/SPA/RAMSAR/SSSI)
District Retail Centre	Sites of Importance to Nature Conservation (Sincs)
Strategic Employment	Candidate Sites of Importance to Nature Conservation
General Employment	(Candidate Sincs)
Mixed Use	Local Nature Reserves
Housing (Section 5)	Ecological mitigation
Strategic Housing	Strensall SAC Buffer
General Housing	Managing Apropriate Development
Student Housing	in the Green Belt (Section 10)
Residential Extra Care (C3b)	Greenbelt
Existing Gypsy and Traveller Site	Waste and Minerals (Section 13)
Proposed Travelling Showpeople Site	★ Household Waste and Recycling Sites
Health and Wallhains (Section 6)	Transport and Communication (Section 14)
Health and Wellbeing (Section 6)	Proposed New Railway Stations
Existing Health Care Facilities	Existing Park and Ride
Proposed Health Care Facilities	Existing Park and Ride with Potential for Expansion
Education (Section 7)	Existing Park and Ride with Potential for Relocation
Educational Establishment	 Proposed Roundabout Junction Improvements
(including Playing Fields)	 Proposed Strategic Junction Improvements
Askham Bryan and York Colleges	Land Safeguarded for Potential Future Transport Schemes
Existing University Campuses	Strategic Pedestrian/Cycle Corridor Improvements
Placemaking, Heritage, Design	▼ York Railway Station
and Culture (Section 9)	Potential New Bridge/Enhancement
Historic Park and Garden	Indicative Location for Potential New Bridge
Minster Precinct	,

1. Strategic sites policy amendments

Name

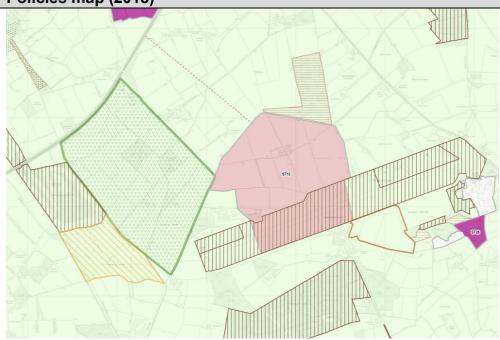
PMM1 ST15 (Policies Map South)

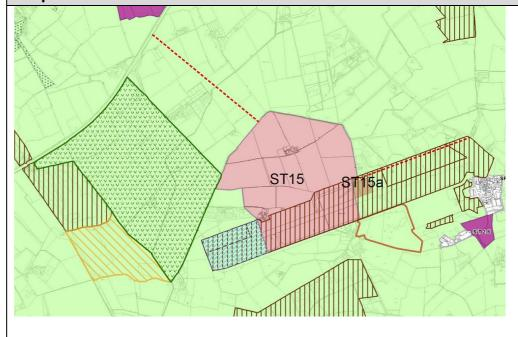
Reason

To reflect modifications proposed to Policy SS13 on the Policy Map:

- Addition of ST15a as a secondary school allocation if required onsite;
- Addition of the western part of the runway as an ecological mitigation area;
- Amendments to the boundary of OS10 to rationalise the SE boundary with the adjoining SINC
- Addition of indicative second strategic site access to Elvington Lane.

Policies map (2018)





Name

PMM2 ST16 (Policies Map South)

Reason

To update site allocation to reflect current build out of site.

Note: land at York Racecourse and Campleshon Road Open Space map modifications are shown at PMM34 of this schedule.

Policies map boundary (2018)





Name

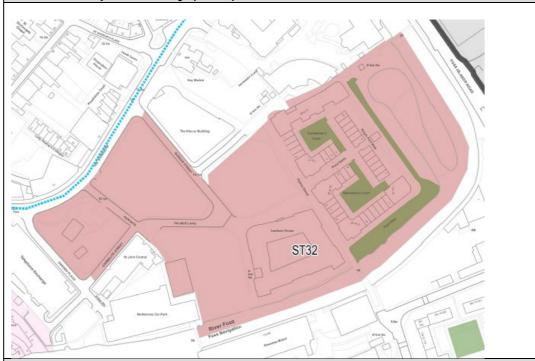
PMM3 ST32 (Policies Map City Centre)

Reason

Update to the allocation site boundary to exclude areas that have already been built out.

Note: The denotation of open space has been updated to be consistent with the designations on the North and South policy maps.

Policies map boundary (2018)





Name

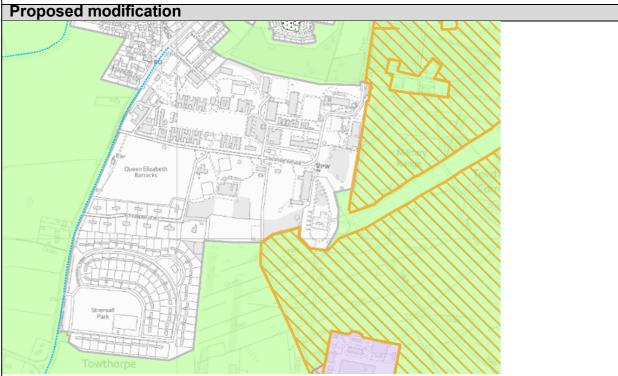
PMM4 ST35 (Policies Map North)

Reason

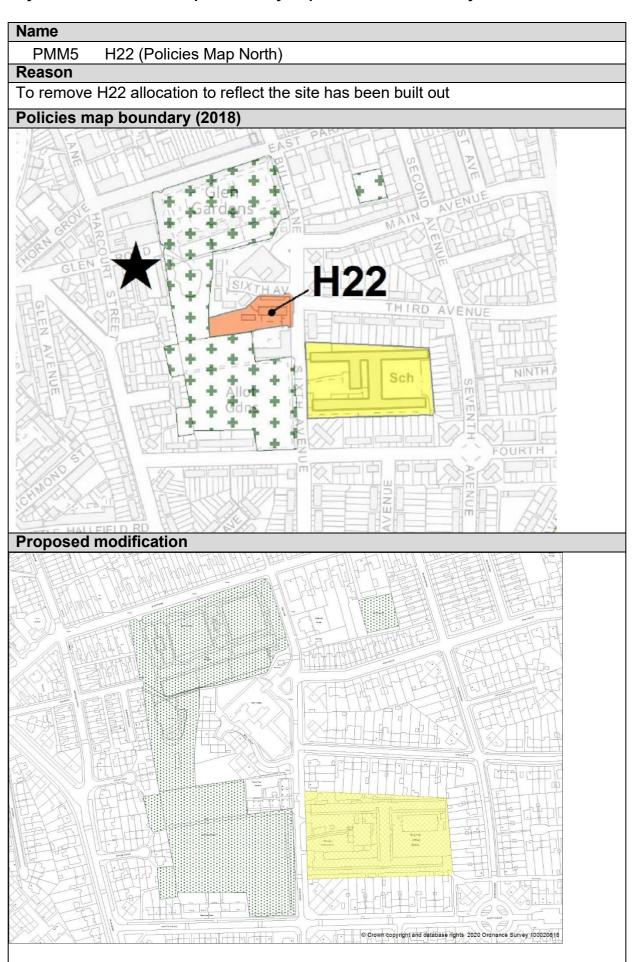
To remove ST35 and the associated new open space allocation in accordance with the proposed deletion of the allocation and Strategic Site Policy SS19 [as detailed in MM3.70]. Note that Green Belt boundary modifications are shown at PMM11 of this schedule.

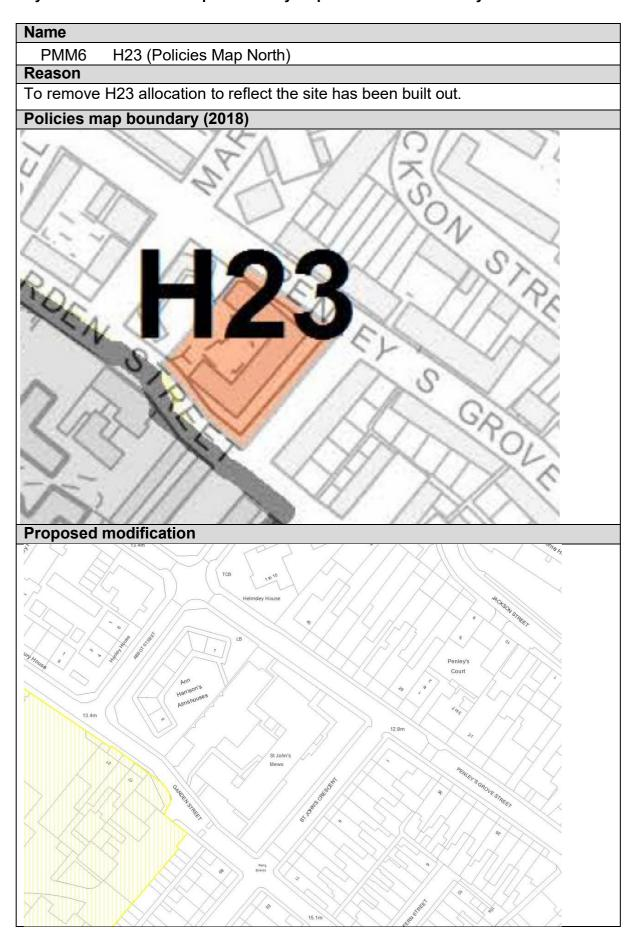
Policies map boundary (2018)





2. Other Policy Map amendments





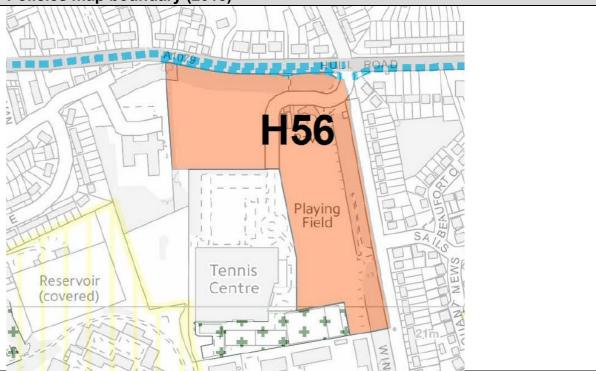
Name

PMM7 H56 (Policies Map North)

Reason

To remove H56 allocation to reflect the site has been built out and incorporate new greenscapes into existing open space allocation adjacent.

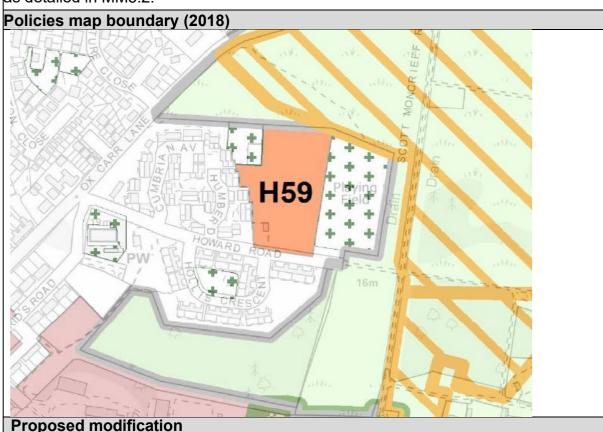
Policies map boundary (2018)

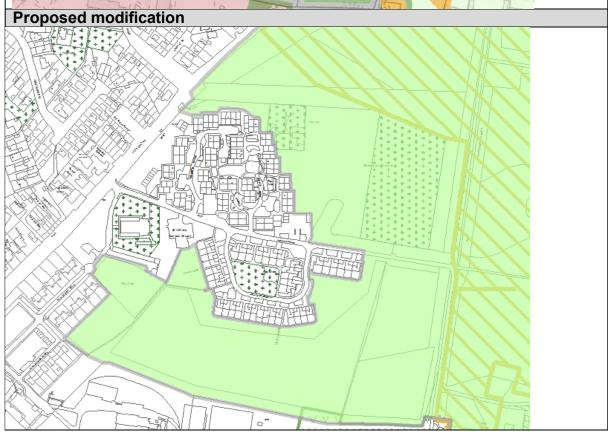




Name PMM8 H59 (Policies Map North) Reason

To remove H59 allocation in accordance with the proposed deletion of the allocation as detailed in MM5.2.



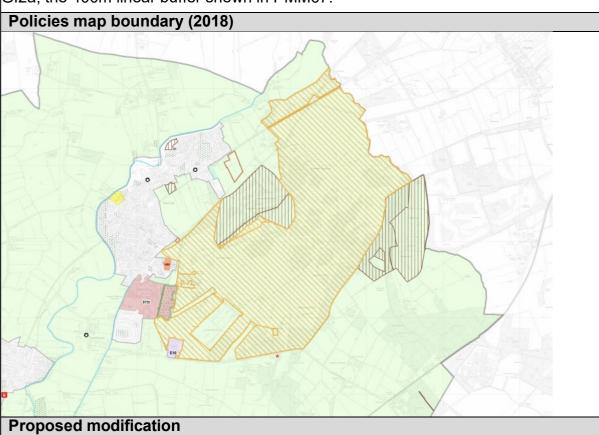


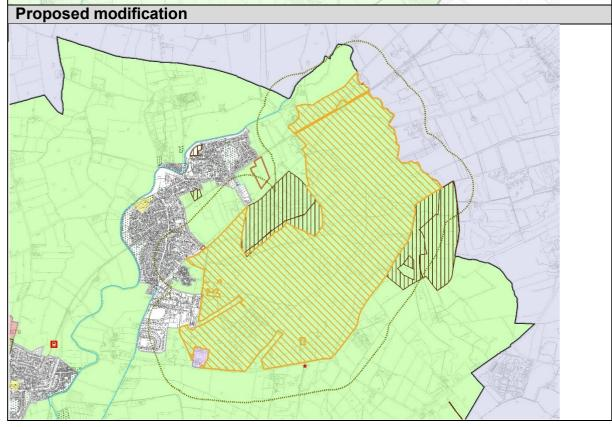
Name

PMM9 Strensall Common Special Area of Conservation (SAC) 400m Buffer (Polices Map North)

Reason

To include 400m buffer zone from the SAC boundary in accordance with Policy GI2a; the 400m linear buffer shown in PMM67.



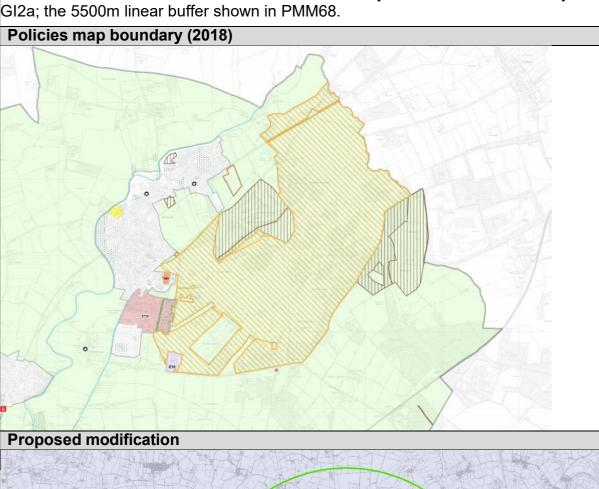


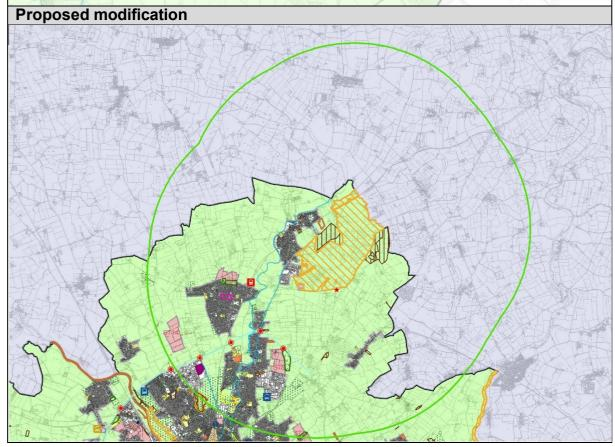
Name

PMM10 Strensall Common Special Area of Conservation (SAC) 5500m Buffer (Polices Map North)

Reason

To include 5500m buffer zone from the SAC boundary in accordance with Policy GI2a; the 5500m linear buffer shown in PMM68.





3. Greenbelt Boundary amendments (Policies Map North)

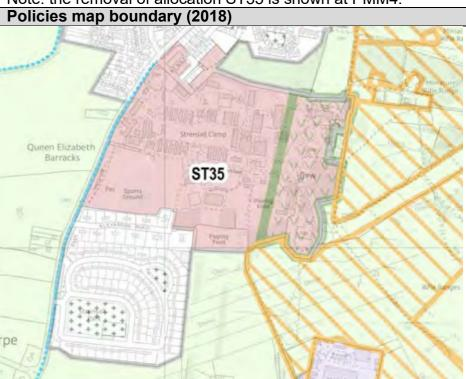
Name

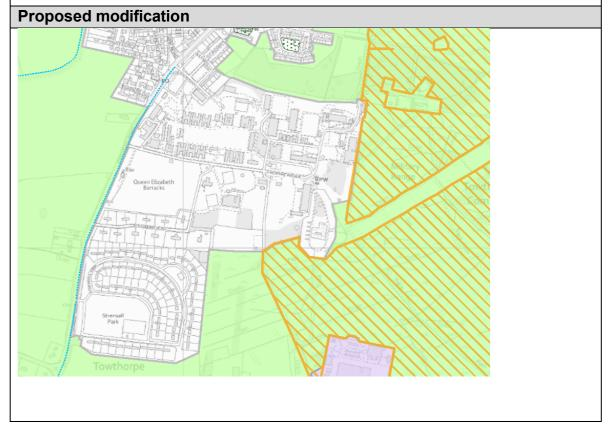
PMM11 Strensall (Policies Map North)

Reason

To amend the Green Belt boundary to follow the line of fencing at the eastern side of the barracks site, removing existing buildings from the Green Belt in accordance with Green Belt methodology.

Note: the removal of allocation ST35 is shown at PMM4.





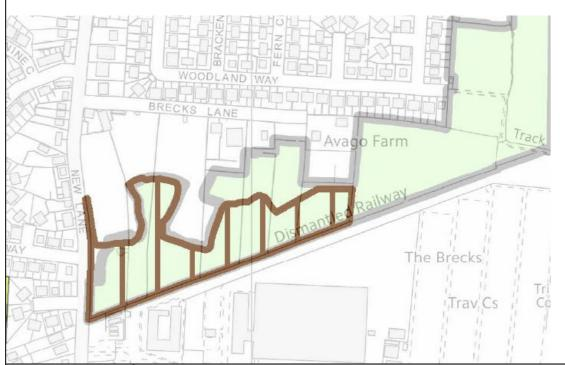
Name

PMM12 Windy Ridge, Huntington (Policies Map North)

Reason

Amendment to the Green Belt boundary to reflect completed development south of Brecks Lane.

Policies map boundary (2018)



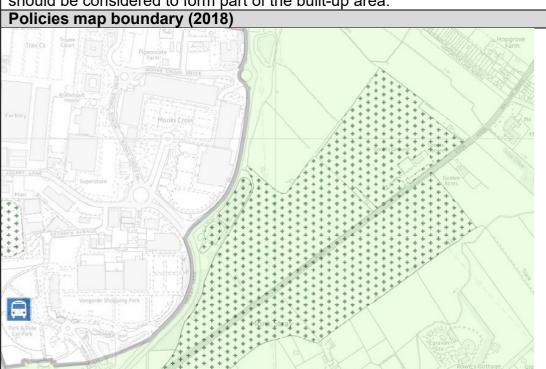


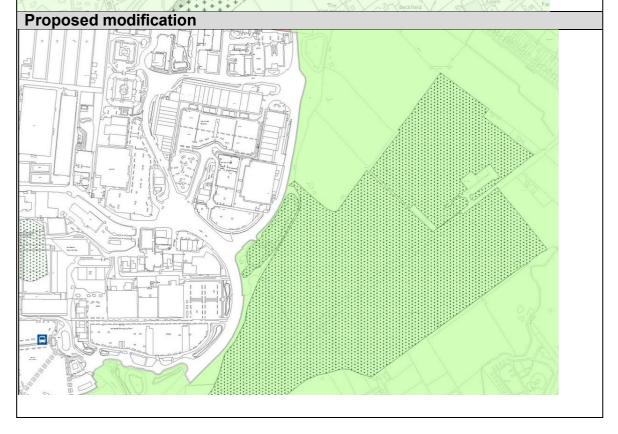
Name

PMM13 Jockey Lane (Policies Map North)

Reason

Amendment to the Green Belt boundary to include the road infrastructure in accordance with the Green Belt methodology. The methodology indicates that where the metalled surfaces of roads are in proximity to urban uses, they should be considered to form part of the built-up area.



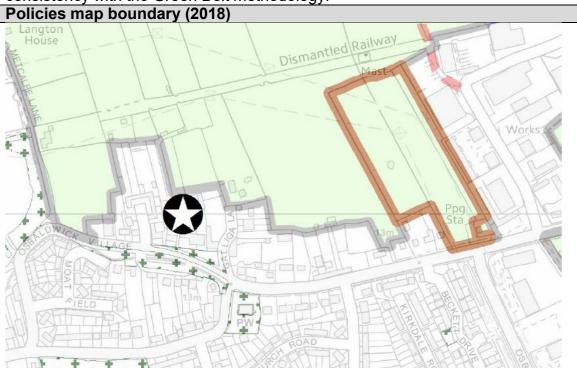


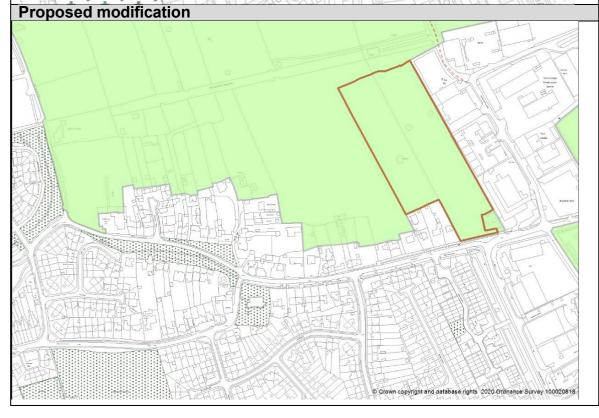
Name

PMM14 Land to the rear of Osbaldwick Village (Policies Map North)

Reason

Amendment to the Green Belt boundary to closely follow the main urban area as represented by identifiable built structures to the North of Osbaldwick Village for consistency with the Green Belt methodology.





Name

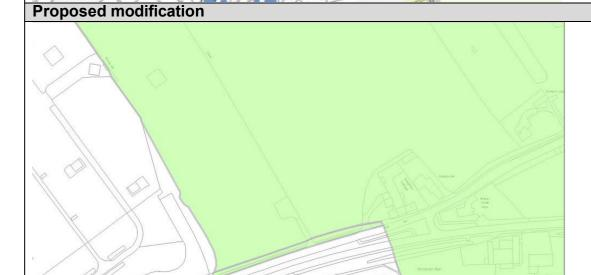
PMM15 Land at Hull Road, north of Grimston Bar (Policies Map North)

Reason

Amendment to the Green Belt boundary to align with the limit of the urban area to the east of Grimston Bar Park and Ride, for consistency with the Green Belt methodology.

Policies map boundary (2018)





Name

PMM16 Acomb Water Works (Policies Map North)

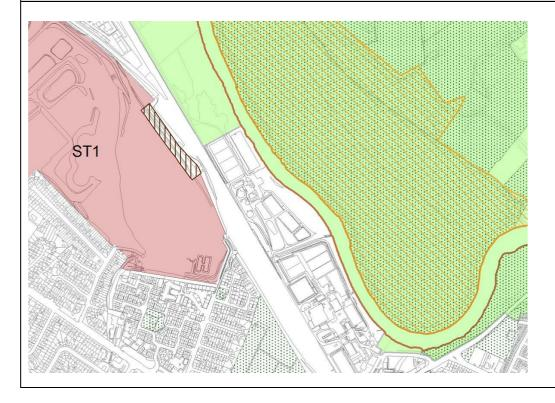
Reason

Amendment to the Green Belt boundary to follow the fenced edge of Acomb Water Works and the river banks.

Policies map boundary (2018)



Proposed



Name

PMM17 Knapton Village (Policies Map North)

Reason

This urban area exhibits a high degree of openness, and contributes to the openness of Green Belt. It is recommended that Knapton be included within the Green Belt for consistency with the Green Belt methodology.

Policies map boundary (2018)



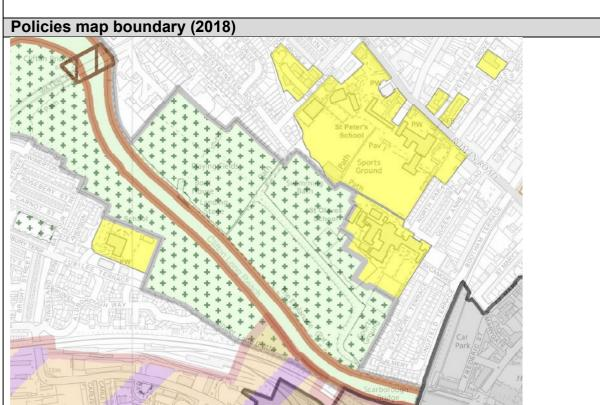


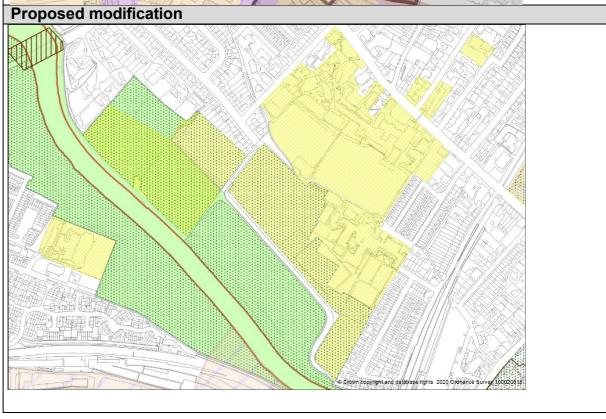
Name

PMM18 St. Peter's School (Policies Map North)

Reason

Amendment to the Green Belt boundary to follow the flood defenses to the south of the site. Modification to the yellow education allocation is shown at PMM50.





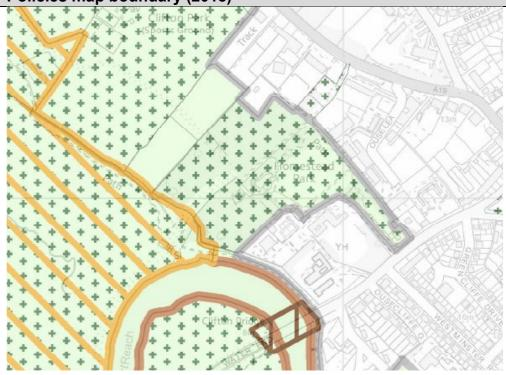
Name

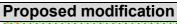
PMM19 Homestead Park (Policies Map North)

Reason

Amendment to the Green Belt boundary to follow the walled and fenced edge of the formal gardens of Homestead Park, for consistency with the Green Belt methodology

Policies map boundary (2018)





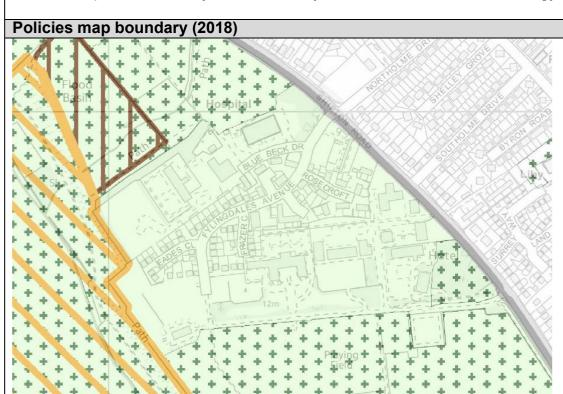


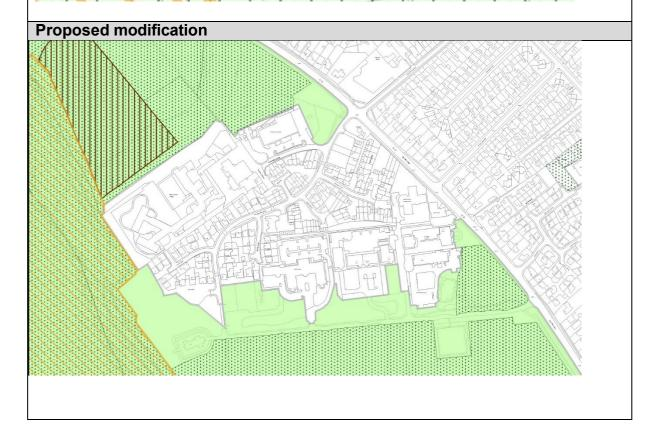
Name

PMM20 Clifton Park Hospital (Policies Map North)

Reason

Amendment to the Green Belt boundary around Clifton Park Hospital to follow the built development boundary for consistency with the Green Belt methodology.





Name

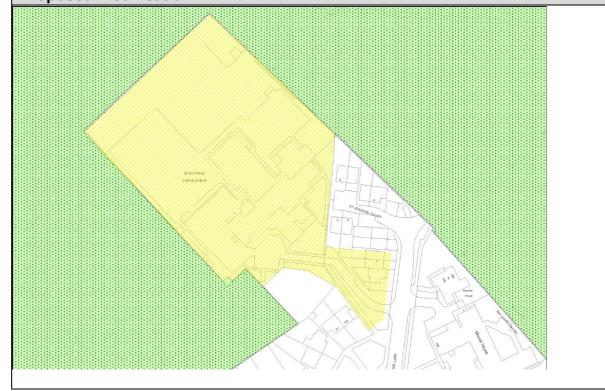
PMM21 Burton Green Primary School (Policies Map North)

Reason

Amendment to the Green Belt boundary to follow the curtilage of the school site. The education designation is extended across the whole of the school site for consistency in approach with other educational sites.

Policies map boundary (2018)



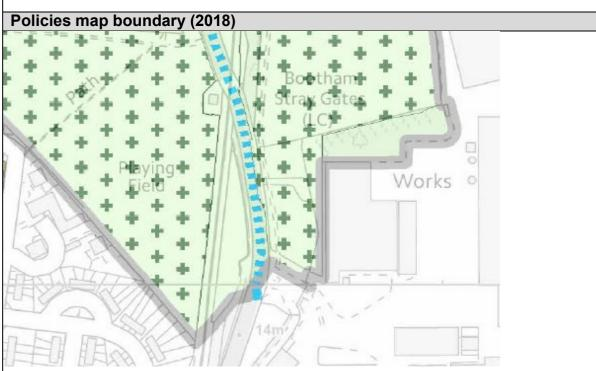


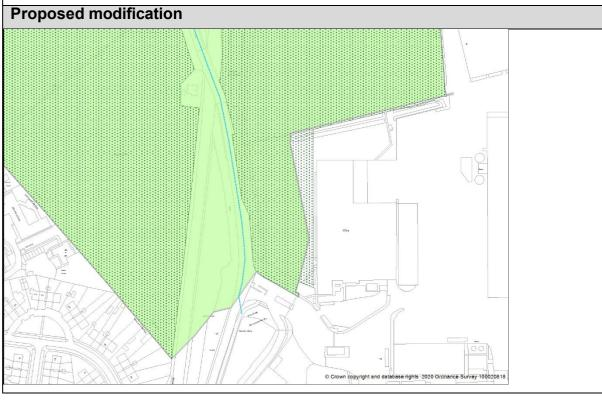
Name

PMM22 Nestle Factory (Policies Map North)

Reason

Amendment to the Green Belt boundary to follow the fenced boundary around the factory for consistency with the Green Belt methodology.



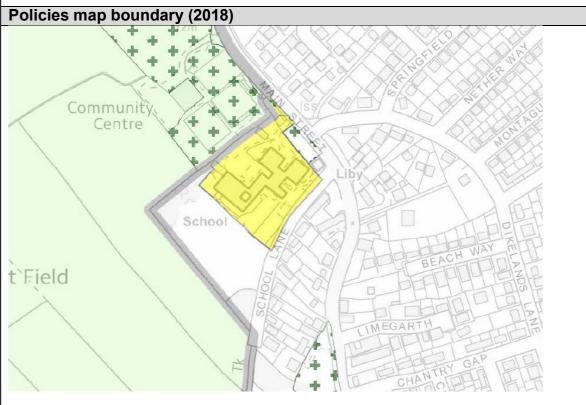


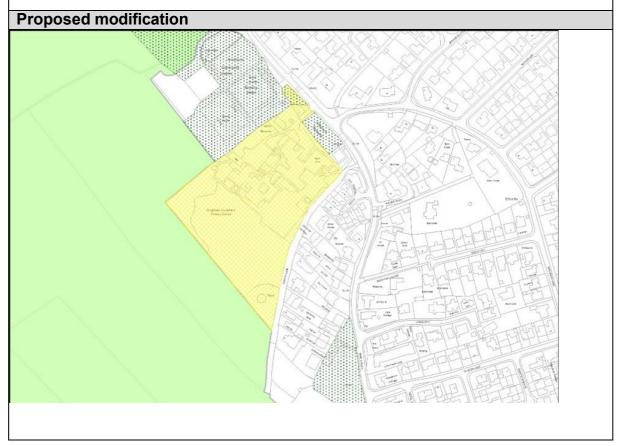
Name

PMM23 The Poppleton Centre (Policies Map North)

Reason

The main built form of the Poppleton Sports Centre to be excluded from the Green Belt in recognition that it does not to contribute to openness (see EX/CYC/120b). Amendments to Poppleton Ousebank Primary School are shown at PMM51.



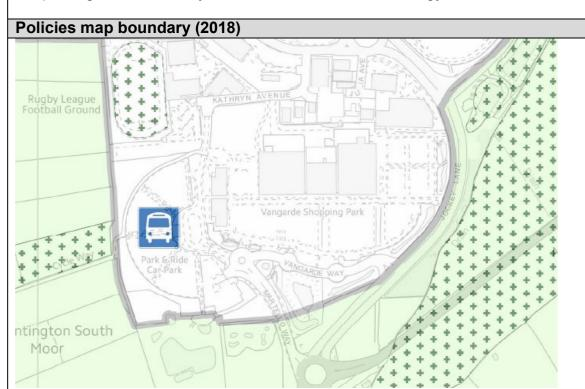


Name

PMM24 Edge of Monks Cross/Vanguard Car parks (Policies Map North)

Reason

Amendment to the Green Belt boundary to follow the built carriageway edge and car parking for consistency with the Green Belt methodology.





Name

PMM25 Pottery Lane (Policies Map North)

Reason

Amendment to the Green Belt boundary to follow the rear of the properties on Pottery Lane for consistency with the Green Belt methodology.

Policies map boundary (2018)






Name

PMM26 Osbaldwick Gypsy and Traveller Site (Policies Map North)

Reason

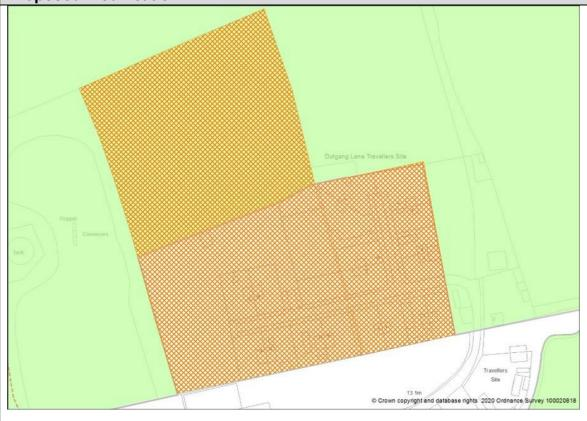
Amendment to the Green Belt boundary to follow the northernmost boundary of the area of the site that benefits from planning permission

Note: the extent of the Gypsy and Traveller site designation is unchanged from the submitted Plan.









Name PMM27 Derwent Valley Industrial Estate (Policies Map North) Reason Amendment to the Green Belt boundary to follow the defined field boundary for consistency with the Green Belt methodology. Policies map boundary (2018) The Intakes **Proposed modification** © Crown copyright and database rights 2020 Ordnance Survey 100020818

City of York Local Plan Proposed Policy Map Modifications January 2023 Name Stockton on the Forest (Policies Map North) PMM28 Reason Amendment to the Green Belt boundary to follow the fenced edge of the development for consistency with the Green Belt methodology. Policies map boundary (2018) Golf Course Stockton Hall Hospital **Proposed modification**

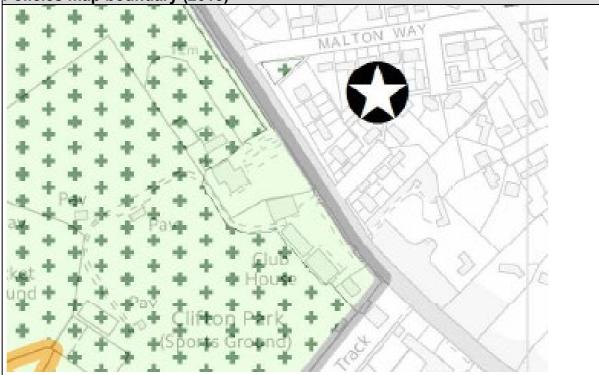
Name

PMM29 York Cricket Club Boundary (Policies Map North)

Reason

For consistency with the Green Belt methodology the buildings forming York Sports Club are to be excluded from Green Belt.

Policies map boundary (2018)





4. Greenbelt Boundary amendments (Policies Map South)

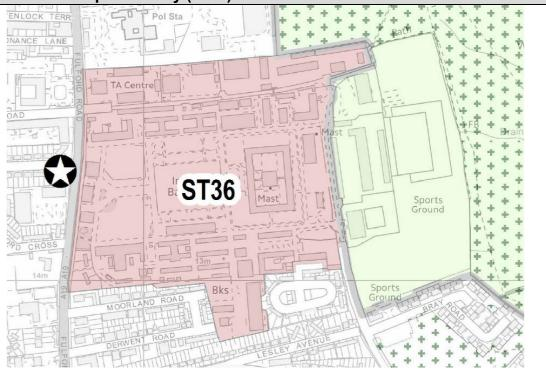
Name

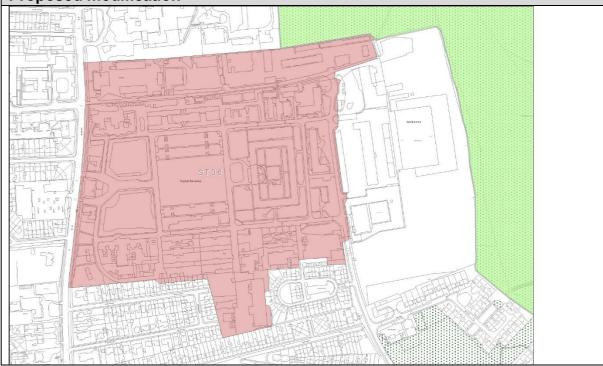
PMM30 Imphal Barracks (Policies Map South)

Reason

To exclude land east of the allocation from the Green Belt for consistency with the Green Belt methodology (see EX/CYC/120b).

Policies map boundary (2018)



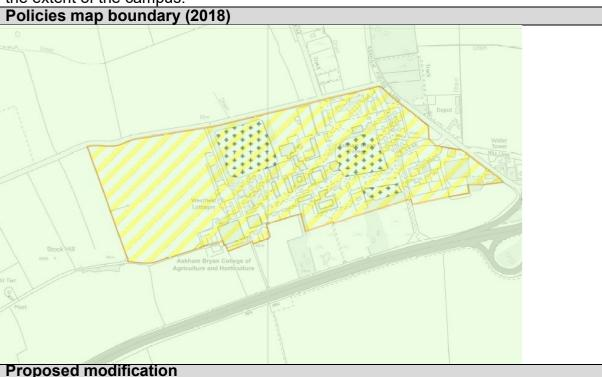


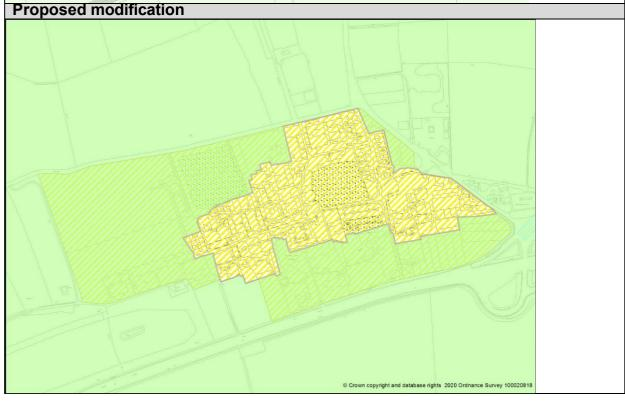
Name

PMM31 Askham Bryan (Policies Map South)

Reason

To exclude the central built up area of the campus from Green Belt (shown in darker yellow) for consistency with the Green Belt methodology with regards to the approach for boundary setting of developed areas within the Green Belt. The area allocated as educational land (shown as lighter yellow) is also extended to more accurately reflect the extent of the campus.



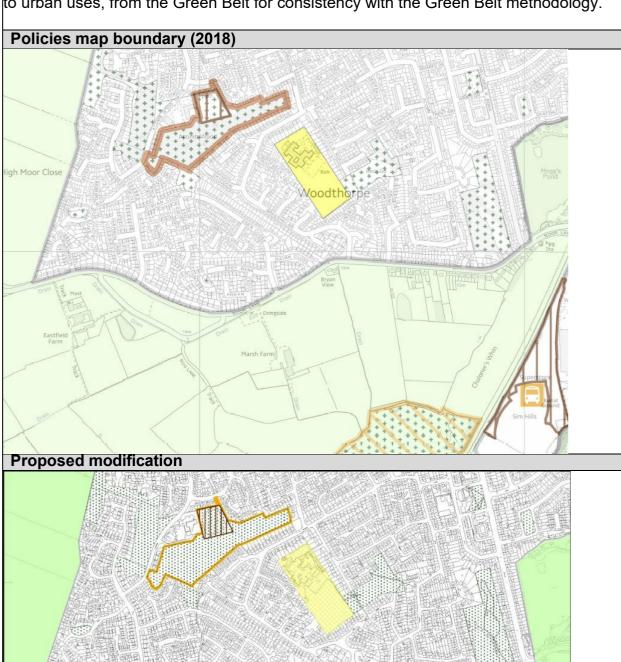


Name

PMM32 Moor Lane, Woodthorpe (Policies Map South)

Reason

Amend the boundary to exclude the metalled surfaces of roads, which are in proximity to urban uses, from the Green Belt for consistency with the Green Belt methodology.

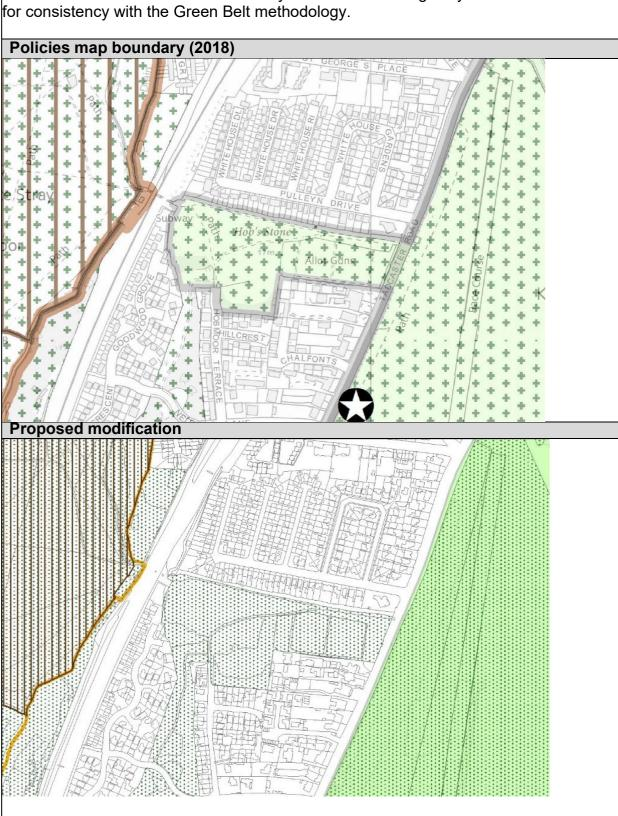


Name

PMM33 Little Hob Moor (Policies Map South)

Reason

Amendment to the Green Belt boundary to follow the carriageway of Tadcaster Road



Name

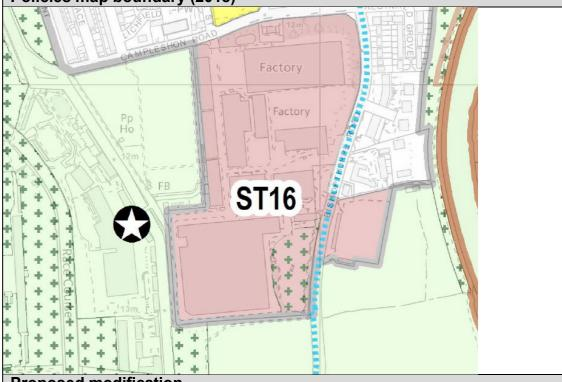
PMM34 Campleshon Road Open Space (Policies Map South)

Reason

York Racecourse Stands to be excluded from Green Belt and land at Campleshon Road is identified as new open space associated with York racecourse and excluded from Green Belt.

Note: amendments to ST16 are addressed under PMM2 in this schedule.







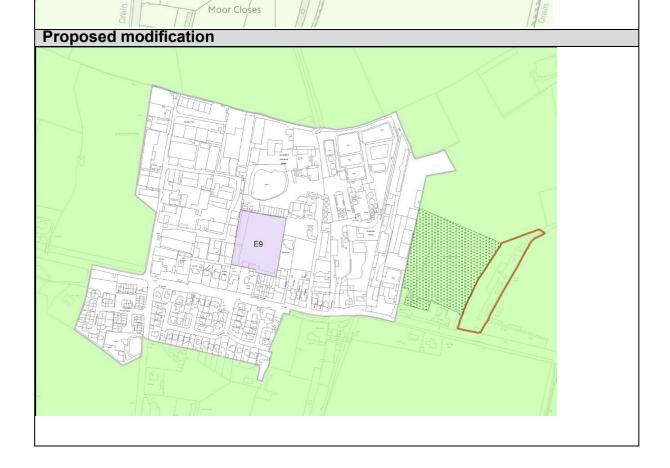
Name

PMM35 Elvington Industrial Estate, Elvington (Policies Map South)

Reason

Amendment to the Green Belt boundary to follow recognizable features on the ground for consistency with the Green Belt methodology.

Policies map boundary (2018) Elvington Industrial Estate Industrial Estate Laveracks Industrial Estate Works Playing Reid Camp (disused)



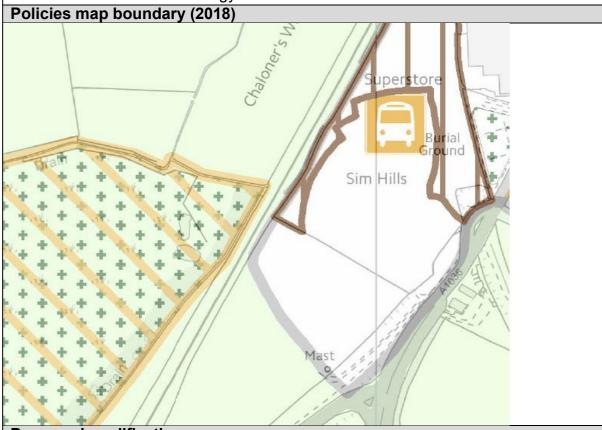
Elm Tree Farm

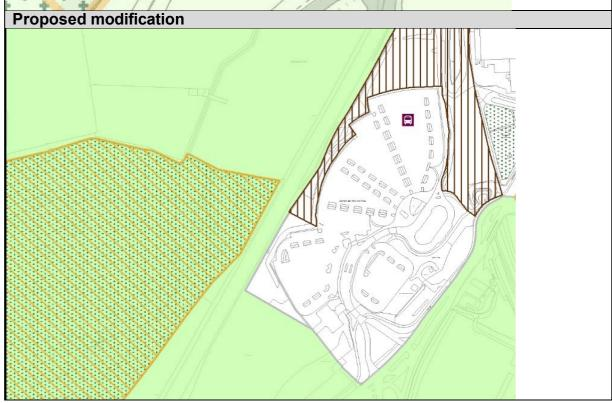
Name

PMM36 South of Askham Bar Park and Ride (Policies Map South)

Reason

To reflect changes to the new Askham Bar Park & Ride boundary for consistency with the Green Belt methodology.



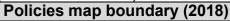


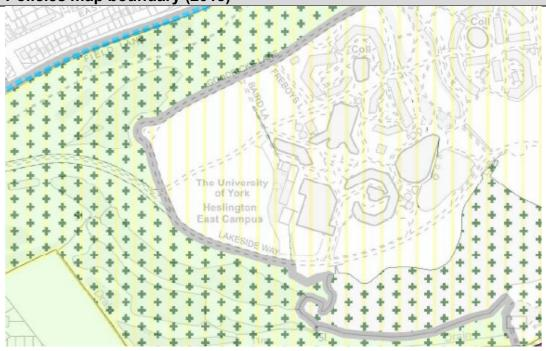
Name

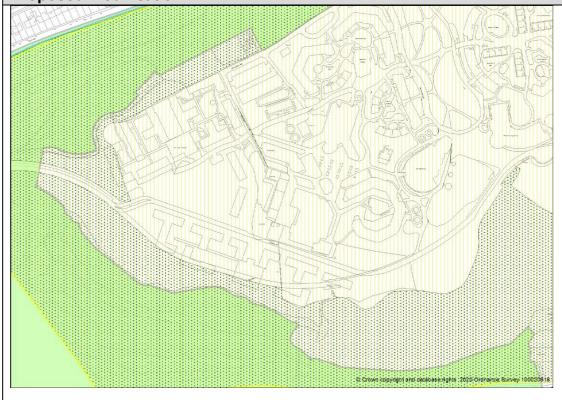
PMM37 University of York Campus East Western Boundary (Policies Map South)

Reason

Amendment to the Green Belt boundary to follow the northern lake side and the built edge of consented development for consistency with the Green Belt methodology (see EX/CYC/120b).







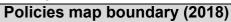
Name

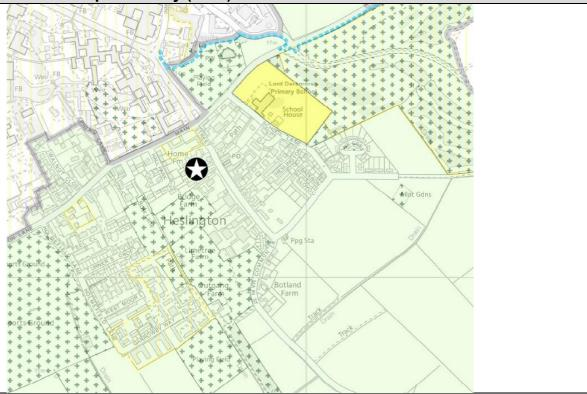
PMM38 Heslington (Policies Map South)

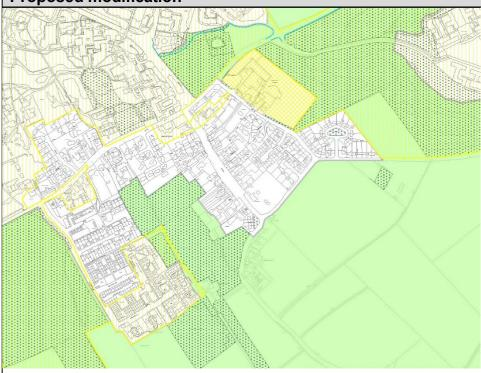
Reason

Amendment to the Green Belt boundary to follow the edge of dense built development for consistency with the Green Belt methodology.

Note: Green Belt boundary modification to Lord Deramores School is shown at PMM45.





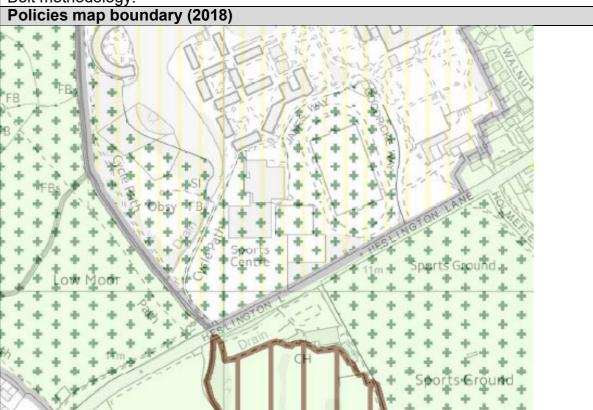


Name

PMM39 Heslington, Lane south of University of York Campus West (Policies Map South)

Reason

Amendment to the Green Belt boundary to include the metaled surface of the road within the urban area, excluding it from Green Belt for consistency with the Green Belt methodology.





Name

PMM40 Heslington Road and the Retreat (Policies Map South)

Reason

Amendment to the Green Belt boundary to follow the metaled surface of the road within the urban area and the edge of the built development of The Retreat, excluding it from Green Belt for consistency with the Green Belt methodology.

Policies map boundary (2018)



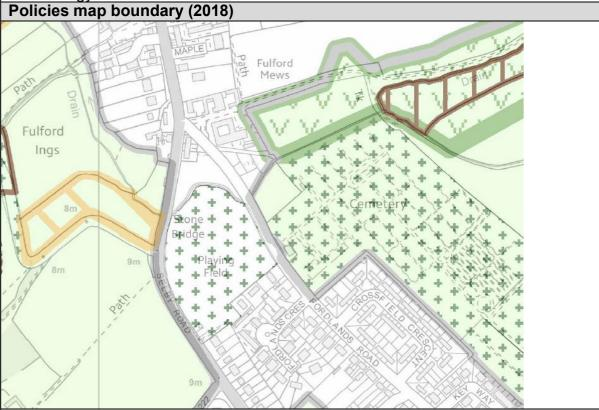


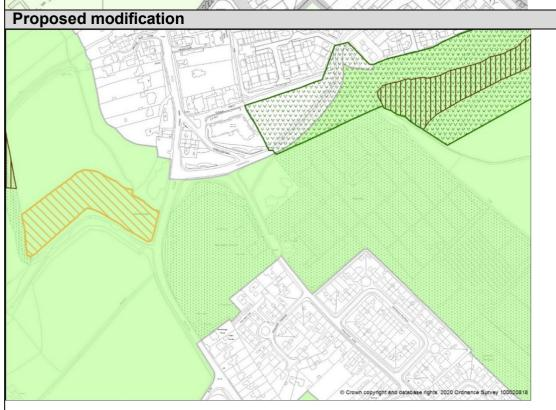
Name

PMM41 Germany Beck and Fordlands Road (Policies Map South)

Reason

Amendment to the Green Belt boundary to follow the southern edge of Thornton Road and the built up edge to the north of Fordlands Road Estate with the Recreation Ground included within Green Belt for consistency with the Green Belt methodology.





Name

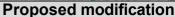
PMM42 Rowntree Park (Policies Map South)

Reason

Amendment to the Green Belt boundary to follow the fencing around Rowntree Park and link with the Green Belt boundary on the east side of the river at this point for consistency with the Green Belt methodology

Policies map boundary (2018)





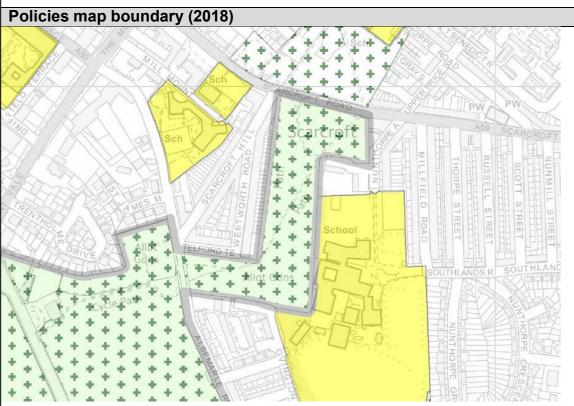


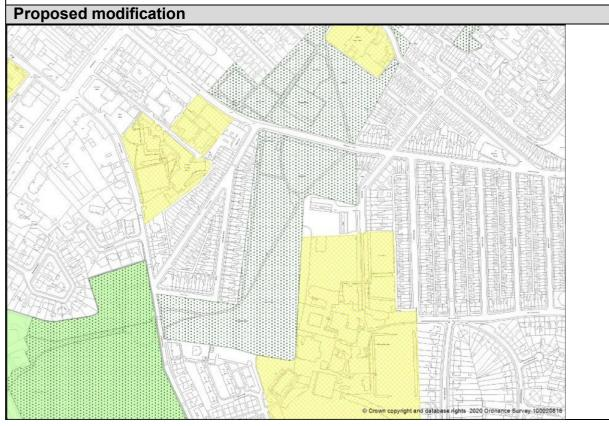
Name

PMM43 Scarcroft Allotments (Policies Map South)

Reason

Amendment to the Green Belt boundary to continue following the western edge of Albermarle Road for consistency with the Green Belt methodology.



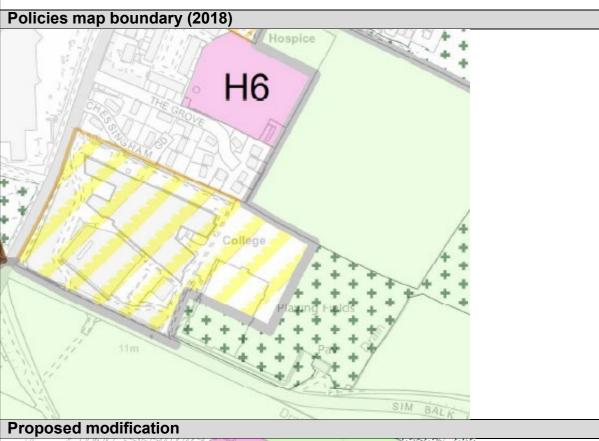


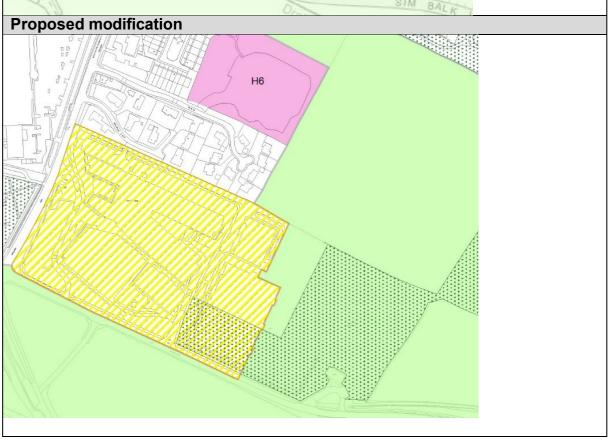
Name

PMM44 York College (Policies Map South)

Reason

Amendment to the boundary to follow the currently identifiable features of the edge of the existing sports pitch to the east and the northern carriageway of Sim Balk Lane to the south for consistency with the Green Belt methodology.





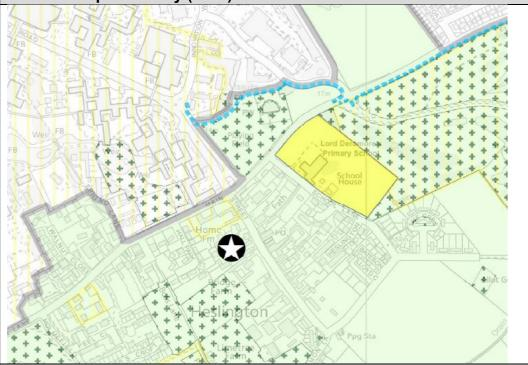
Name

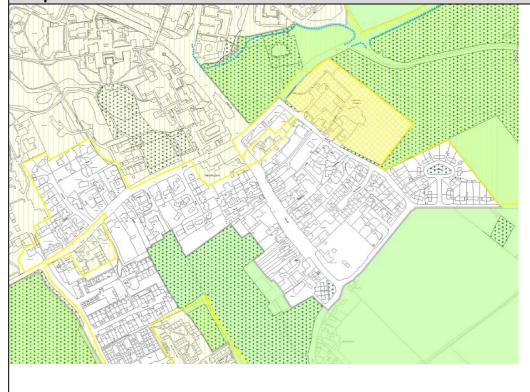
PMM45 Lord Deramores School, Heslington (Policies Map South)

Reason

Amendment to the Green Belt boundary should follow the edge of the curtilage of the school site for consistency with the Green Belt methodology (see EX.CYC/120b). Green Belt boundary modification to Heslington is shown at PMM38.







Name

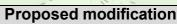
PMM46 Elvington Airfield Industrial Estate (Policies Map South)

Reason

Amendment to the Green Belt boundary to the north to follow the edge of carriageway, in-setting the metalled road for consistency with the Green Belt methodology.

Policies map boundary (2018)







5. Additional amendments

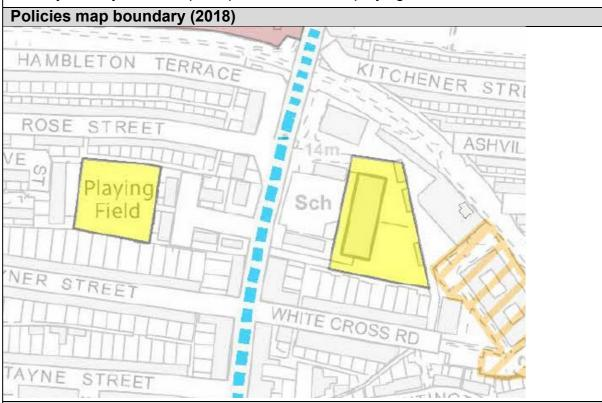
Name PMM47 Vale of York Academy and Bootham Junior School (Policies Map North) Reason Extension of the education allocations across the whole of the school grounds and removal of open space designation for clarity. Policies map boundary (2018) School **H58** Sports Ground School Clifton **Proposed modification**

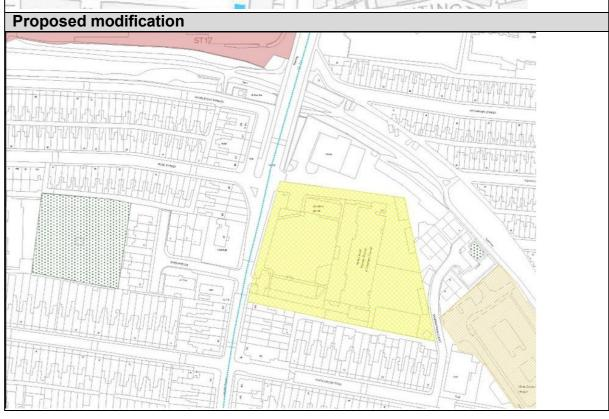
Name

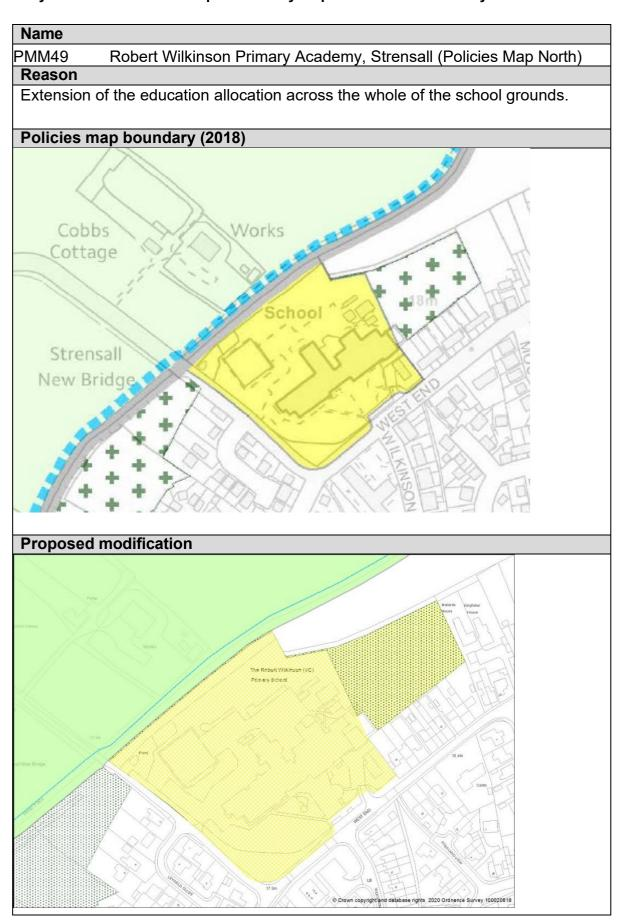
PMM48 Haxby Road Primary Academy and Greenfields Community Garden (Policies Map North)

Reason

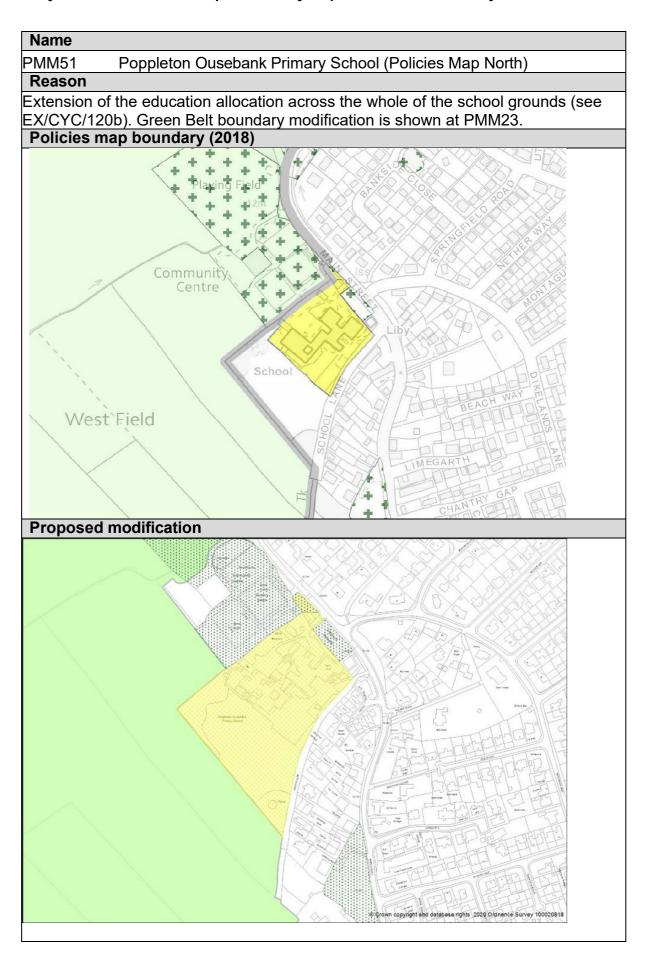
Extension of the education allocations across the whole of the school grounds and to correctly identify land as open space, rather than playing fields.

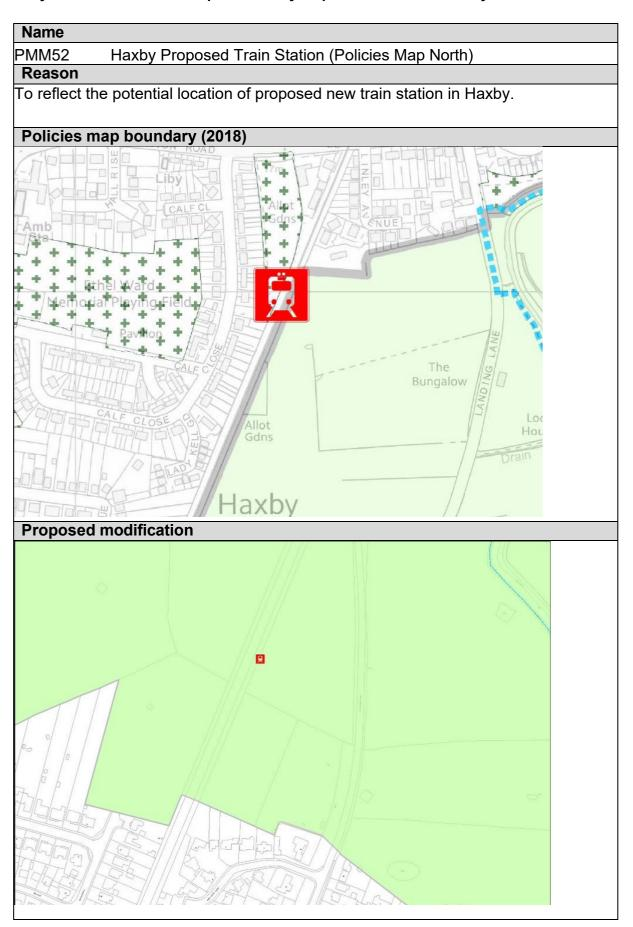






City of York Local Plan Proposed Policy Map Modifications January 2023 Name St Peters School (Policies Map North) PMM50 Reason Extension of the education allocation (yellow) to include the full extent of the school grounds. Modification to the Green Belt boundary is shown at PMM18. Policies map boundary (2018) **Proposed modification**





Name Scarborough Bridge (Policies Map City Centre) PMM53 Reason Clarification to reflect that bridge improvements have been completed. Note: Correction to Open Space designation to match north and south policies maps Policies map boundary (2018) Proposed modification

Name The Minster School (Policies Map City Centre) PMM54 Reason Update to reflect sites no longer in education use. Note: Correction to Open Space designation to match north and south policies maps Policies map boundary (2018) EBVRAÇVM ROMAN LEGIONARY FORTRESS **Proposed modification** The Minster

City of York Local Plan Proposed Policy Map Modifications January 2023

Name PMM55 Millfield Industrial Estate, Wheldrake (Policies Map South) Reason Removal of employment designation to reflect the site has been built out. Policies map boundary (2018) **E8 ST33** Millfield Industrial Estate **Proposed modification** ST33

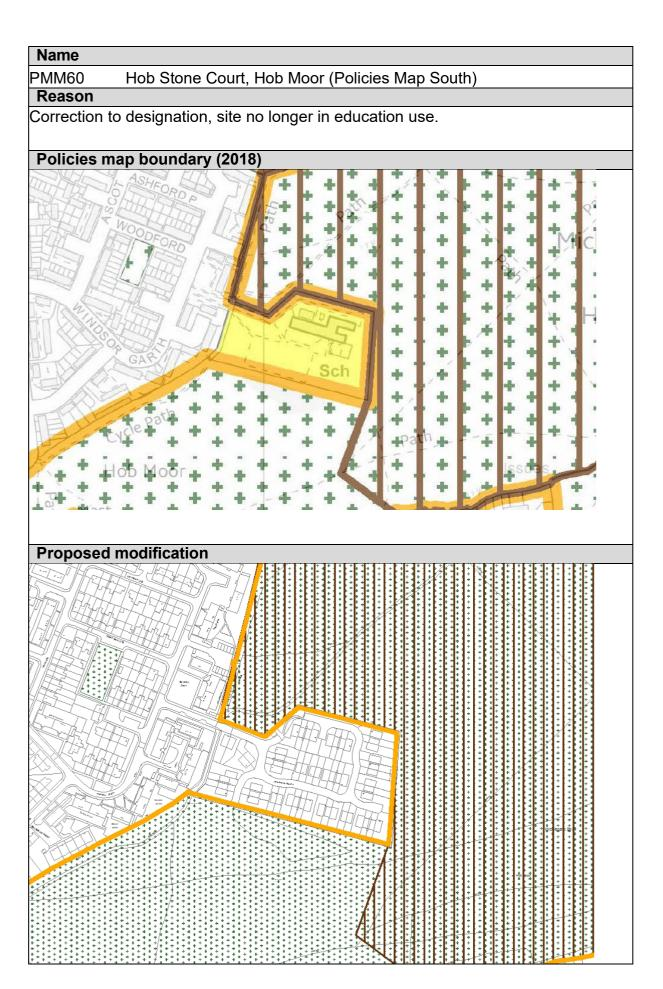
City of York Local Plan Proposed Policy Map Modifications January 2023

Name PMM56 St. Leonard's Hospice, Dringhouses (Policies Map South) Reason For consistency, the existing healthcare facility allocation has been removed from the site. Policies map boundary (2018) **H8** Hospice **H6 Proposed modification** Н6

Name New Walk Orchard Park (Policies Map South) PMM57 Reason Clarification to reflect the site at Love Lane is not a Gypsy and Traveller site. Policies map boundary (2018) 8m Proposed modification

Name Nelson's Lane Nursing Home, Dringhouses (Policies Map South) PMM58 Reason For consistency, the existing healthcare facility allocation has been removed from the site. Correction to greenspace designation is addressed in PMM33. Policies map boundary (2018) **Proposed modification**

Name PMM59 Acomb Primary School (Policies Map South) Reason Extension of the education allocation across the whole of the school grounds, for consistency. Policies map boundary (2018) FIRTREE Acomb JAMES Primary Schoo NURSERY **Proposed modification**



Name Westfield School (Policies Map South) PMM61 Reason It is proposed that the education allocation follows the boundary of the school grounds. The open space modification of Westfield Marsh is addressed in PMM62. Policies map boundary (2018) GRANGE inV. **Proposed modification**

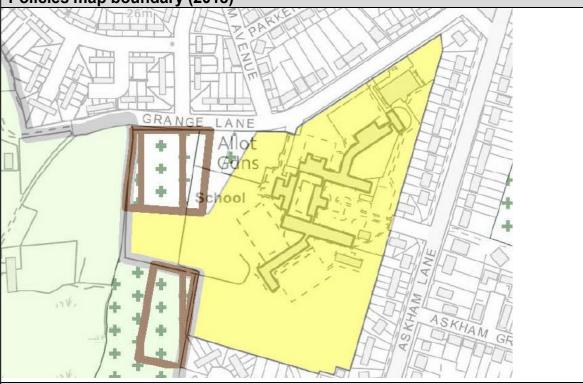
Name

PMM62 Westfield Marsh Open Space (Policies Map South)

Reason

Open space allocation to follow the boundary of the school grounds. The education modification of Westfield School is addressed in PMM61.

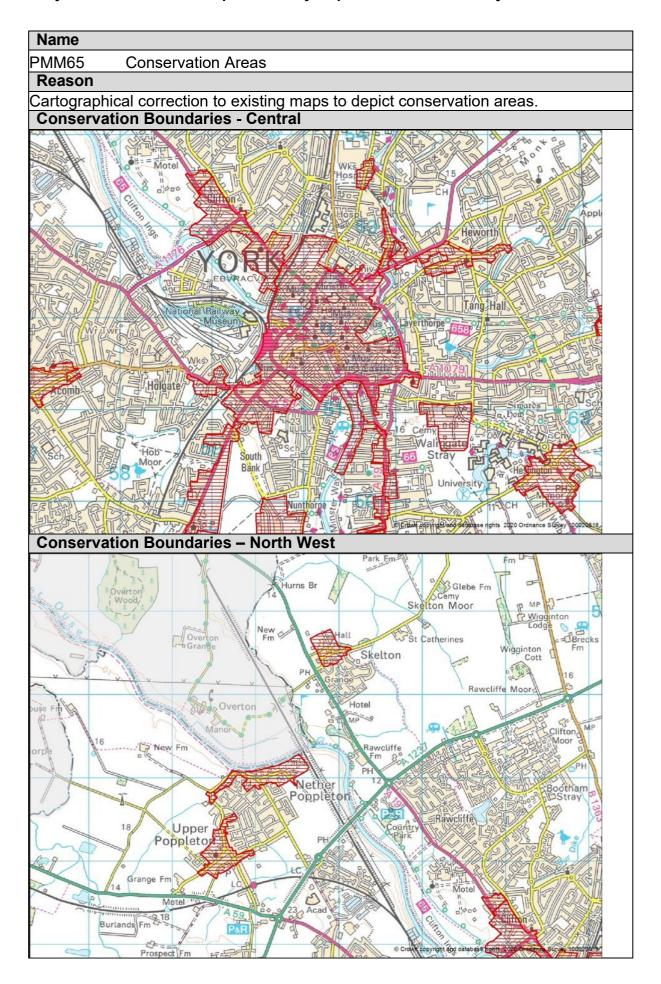
Policies map boundary (2018)

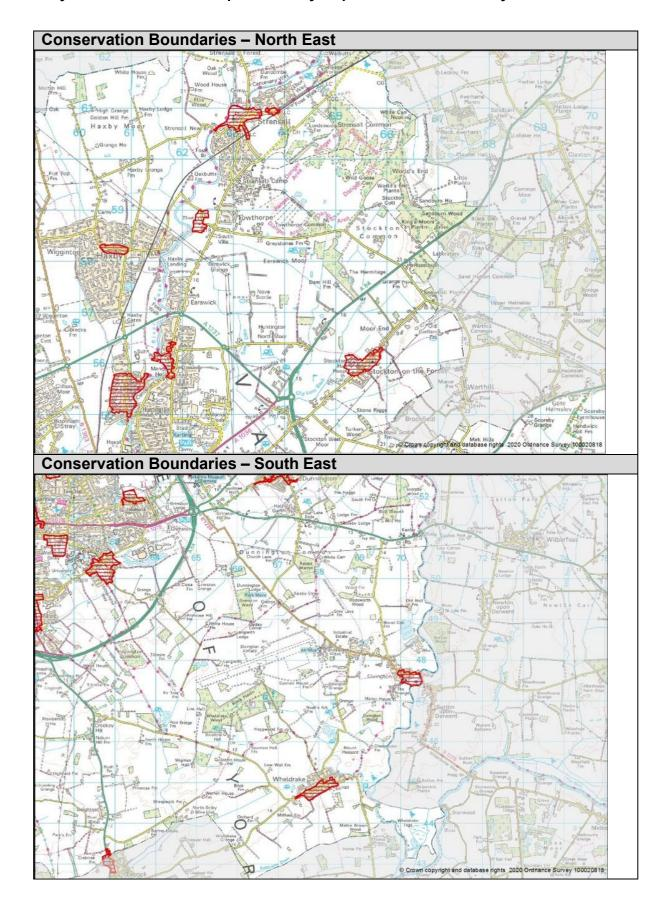


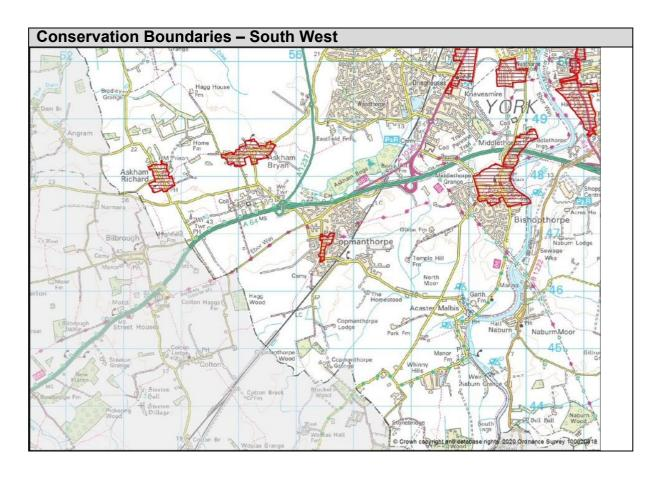


Name York High School (Policies Map South) PMM63 Reason Extension of the education allocation across the whole of the school grounds, for consistency. Policies map boundary (2018) Sports Centre York High School **Proposed modification**

Name PMM64 The Mount School (Policies Map South) Reason Education allocation (yellow) modified to reflect the extent of the school grounds Policies map boundary (2018) School TOWTON AVE **Proposed modification**








Name

PMM66 Areas of Archaeological Interest

Reason

Cartographical correction to existing maps to depict areas of archaeological interest.

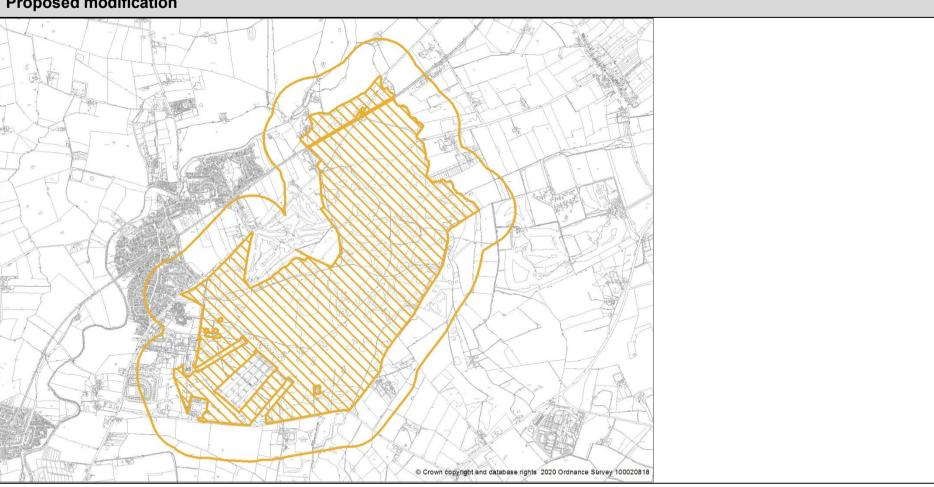


Name

Strensall Common Special Area of Conservation (400m buffer) PMM67

Reason

To include a 400m linear distance buffer from the SAC boundary in accordance with Policy GI2a.



Name

PMM68 Strensall Common Special Area of Conservation (5500m buffer)

Reason

To include a 5.5km linear distance buffer from the SAC boundary in accordance with Policy GI2a.

