

City of York Local Plan

Phase 4 Consolidated Policy Map Modifications

September 2022

Introduction

- 1. The City of York Local Plan was submitted for examination in public in May 2018.
- 2. The Council (CYC) has prepared various changes that may need to be made to the Plan in order for it to be found sound. CYC consulted on a series of 'Proposed Modifications' in June 2019 [EX/CYC/20] and April 2021 [EX/CYC/58]. A further schedule was published July 2022 [EX/CYC/93a].
- 3. This Policy Map schedule should be read in conjunction with the **Phase 4 Modifications Schedule (August 2022)** and supersedes all previous policy map modifications schedules.
- 4. The modification reference number will be updated when a final list of modifications is agreed with the Inspectors.

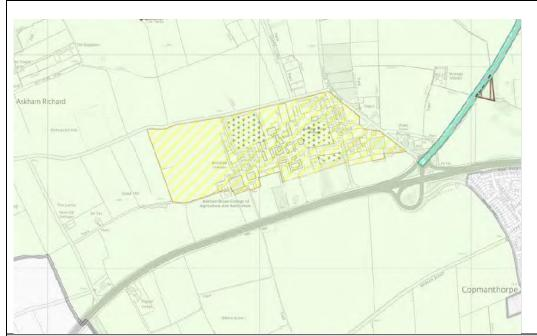
Name

193 – Askham Bryan (Policies Map South)

Reason

To remove the central built up area of the campus from greenbelt (shown in darker yellow) and extend the area of land surrounding the college allocated as educational land (shown as lighter yellow).

Policies map boundary (2018)





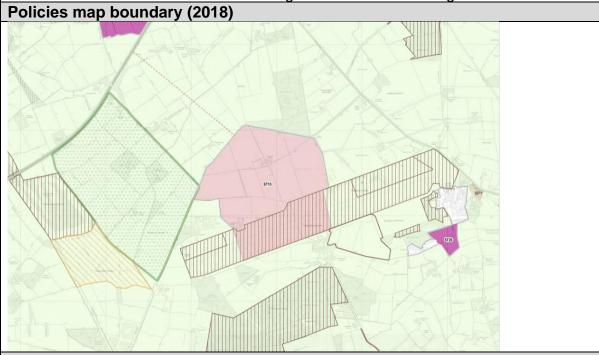
Name

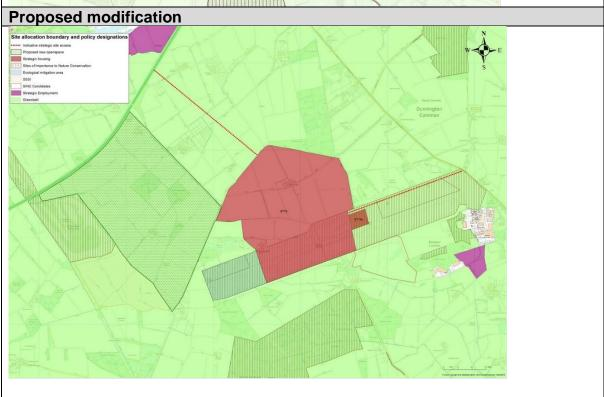
194 - ST15 (Policies Map South)

Reason

To include changes as outlined in SoGC [EX/SoGC/21] to policies map;

- Addition of ST15a as a secondary school allocation if required onsite;
- Addition of the western part of the runway as an ecological mitigation area;
- Amendments to the boundary of OS10 to rationalise the SE boundary with the adjoining SINC
- Addition indicative second strategic site access to Elvington Lane.





Name

195 – ST35 (Policies Map North)

Reason

To remove ST35 allocation and update green belt boundary east of site.

Policies map boundary (2018)



Proposed modification

Queen Elizabeth Barracks

Ouen Elizabeth Barracks

Ouen Elizabeth Barracks

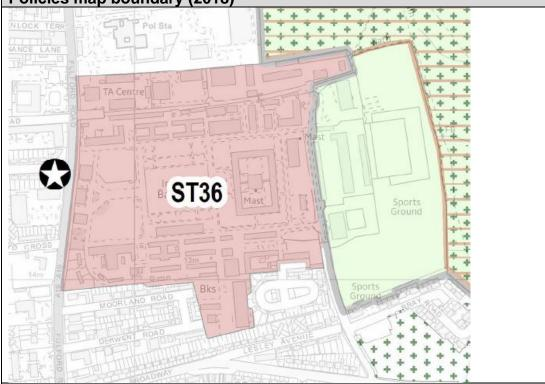
Name

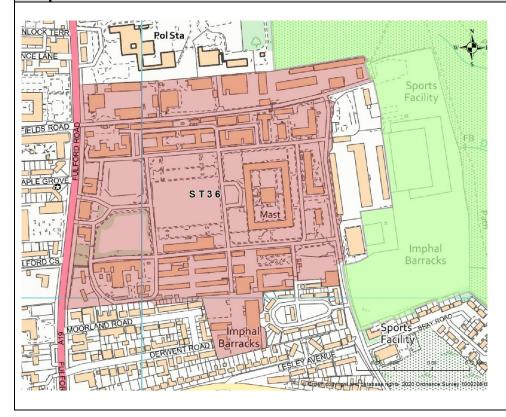
196 - ST36 (Policies Map South)

Reason

To remove the area east of allocation from the greenbelt. See justification as set out in Phase 3 Matter 2 Hearing Statement.

Policies map boundary (2018)



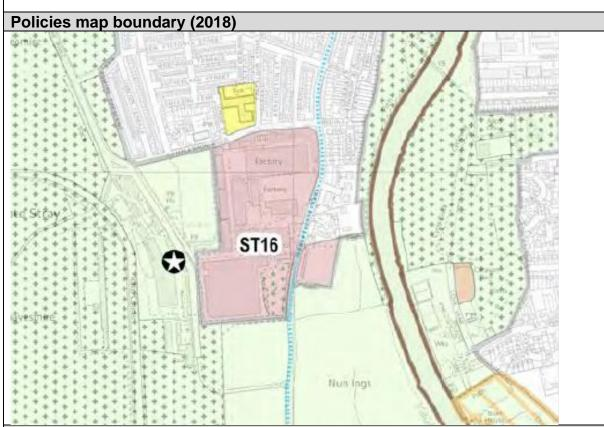


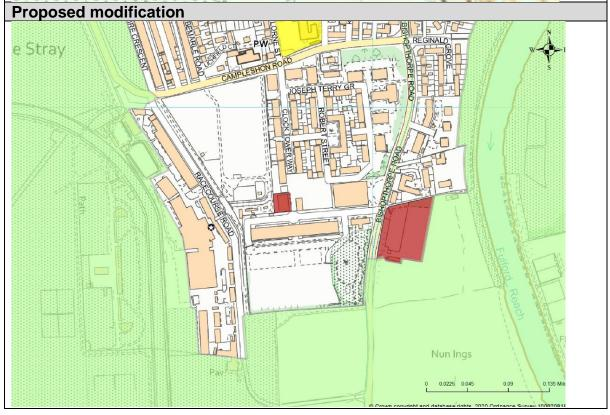
Name

197 - ST16 (Policies Map South)

Reason

To update site allocation to reflect current build out of site. Amendments to greenbelt boundary are addressed under 208 in this schedule.





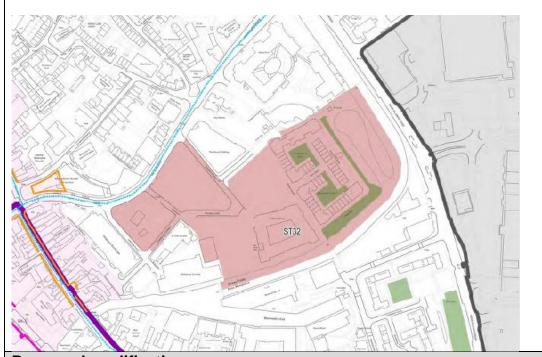
Name

198 – ST32 (Policies Map City Centre)

Reason

To update existing build out of site and update allocation site boundary.

Policies map boundary (2018)





Name

199 – H56 (Policies Map North)

Reason

To remove H56 allocation to reflect the site has been built out and incorporate new greenscapes into existing open space allocation adjacent.

Policies map boundary (2018)





Name

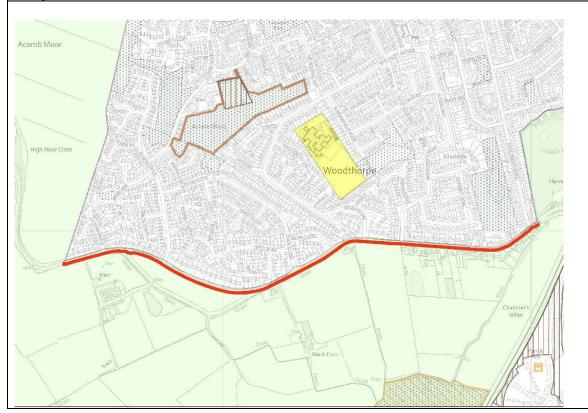
200 – Moor Lane, Woodthorpe (Policies Map South)

Reason

Consistency with the Green Belt methodology. The methodology indicates that where the metalled surfaces of roads are in proximity to urban uses, they should be considered to form part of the built-up area. [As proposed in EX/CYC/58]

Policies map boundary (2018)





Name

201 – Windy Ridge, Huntington (Policies Map North)

Reason

Consistency: To represent changes since first drafted to reflect completed planning permission. [As proposed in EX/CYC/58]

Policies map boundary (2018)



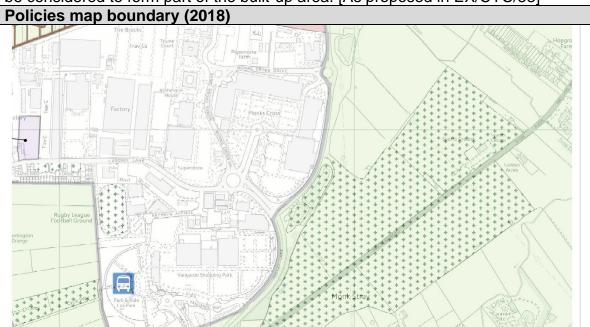


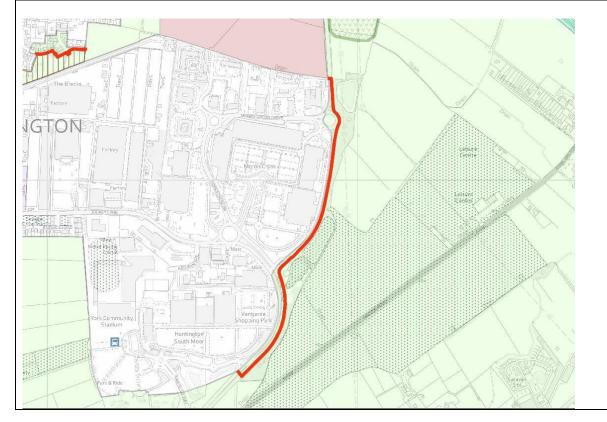
Name

202 - Jockey Lane (Policies Map North)

Reason

Consistency with the Green Belt methodology. The methodology indicates that where the metalled surfaces of roads are in proximity to urban uses, they should be considered to form part of the built-up area. [As proposed in EX/CYC/58]





Name

203 – Land to the rear of Osbaldwick Village (Policies Map North)

Reason

Consistency with the Green Belt methodology. It is proposed that the boundary should closely follow the main urban area as represented by identifiable built structures to the North of Osbaldwick Village. [As proposed in EX/CYC/58]

Policies map boundary (2018)





Name

204 – Land at Hull Rd, north of Grimston Bar (Policies Map North)

Reason

Consistency with the Green Belt methodology. It is proposed that the boundary should align with the limit of the urban area to the south at Grimston Bar Park and Ride [As proposed in EX/CYC/58]

Policies map boundary (2018)





Name

205 - Little Hob Moor (Policies Map South)

Reason

Consistency with the Green Belt methodology. It is proposed that the boundary should follow the carriageway of Tadcaster Road. [As proposed in EX/CYC/58]

Policies map boundary (2018)





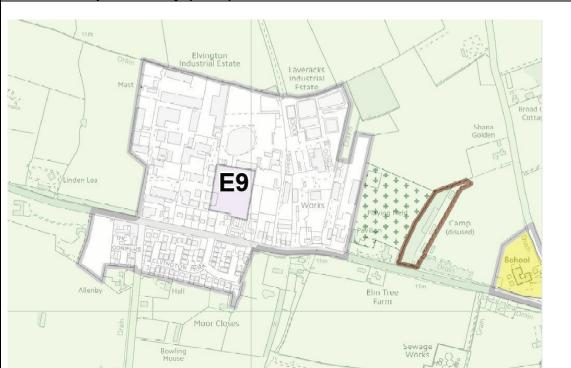
Name

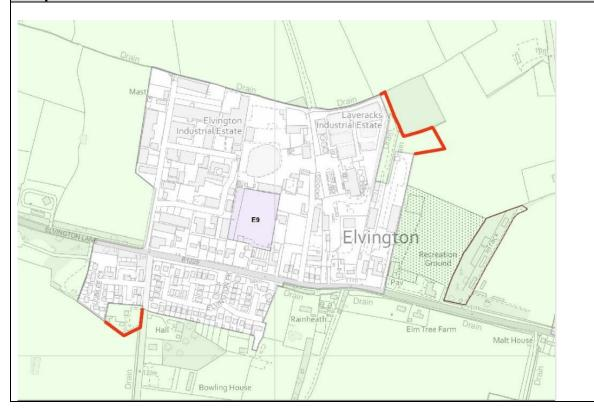
206 – Elvington Industrial Estate, Elvington (Policies Map South)

Reason

Consistency with the Green Belt methodology. Proposed changes to follow recognisable features on the ground. [As proposed in EX/CYC/58]

Policies map boundary (2018)





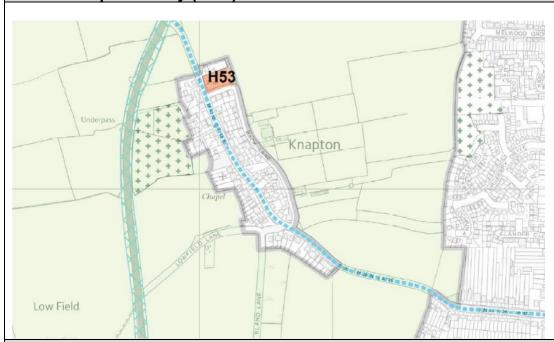
Name

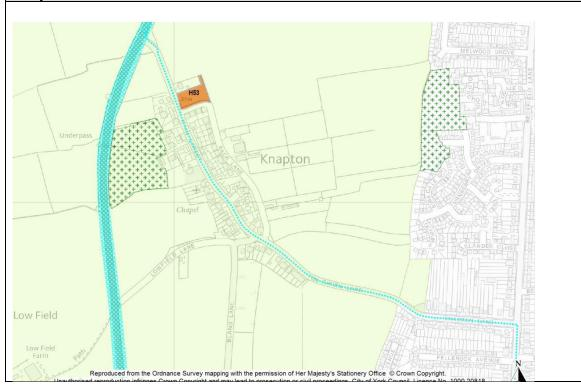
207 – Knapton Village (Policies Map North)

Reason

Consistency with the Green Belt methodology. Policy GB2 of the Local Plan allows for infill development within settlements in the Green Belt subject to the stated policy criteria. Allocation H53 is retained – see Section 8 / Annex 4 of TP1 Addendum. [As proposed in EX/CYC/58].

Policies map boundary (2018)





Name

208 – Campleshon Road Open Space (Policies Map South)

Reason

Consistency with the Green Belt methodology. York Racecouse Stands are removed from green belt and land at Campleshon Road is identified as new open space associated with York racecourse (removed from green belt). [As proposed in EX/CYC/58]. Amendments to ST16 are addressed under 197 in this schedule.

Policies map boundary (2018)





Name

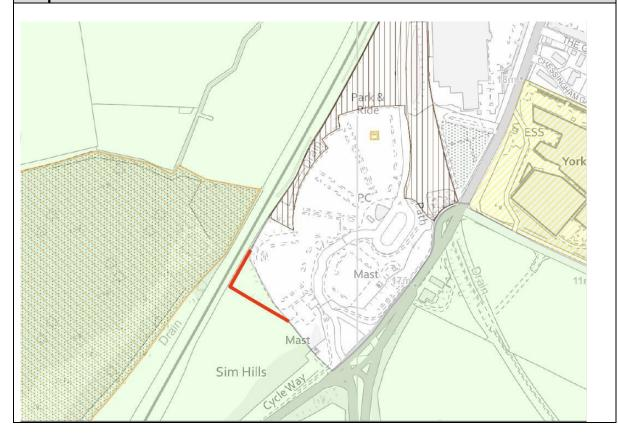
209 – South of Askham Bar Park and Ride (Policies Map South)

Reason

Consistency with Green Belt Methodology and to represent changes since first drafted to reflect the new Askham Bar Park & Ride boundary. [As proposed in EX/CYC/58].

Policies map boundary (2018)





Name

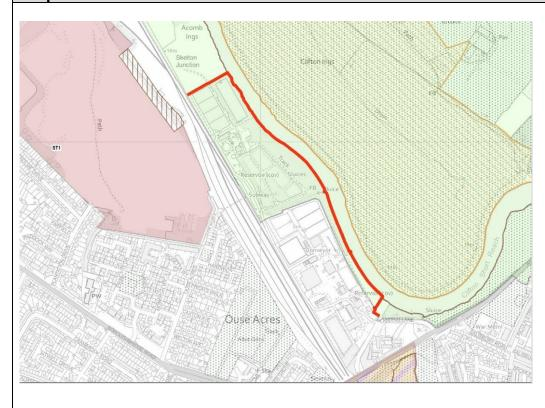
210 - Acomb Water Works (Policies Map North)

Reason

Consistency with the Green Belt methodology. It is proposed that the green belt boundary should follow the fenced edge of Acomb Water Works and follow the river banks. [As proposed in EX/CYC/58].

Policies map boundary (2018)



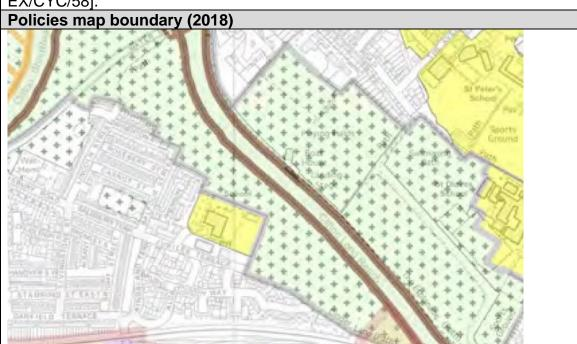


Name

211 - St Barnabas School (Policies Map North)

Reason

Consistency with the Green Belt methodology. It is proposed that the green belt boundary should follow the built edge of the school buildings. [As proposed in EX/CYC/58].





Name

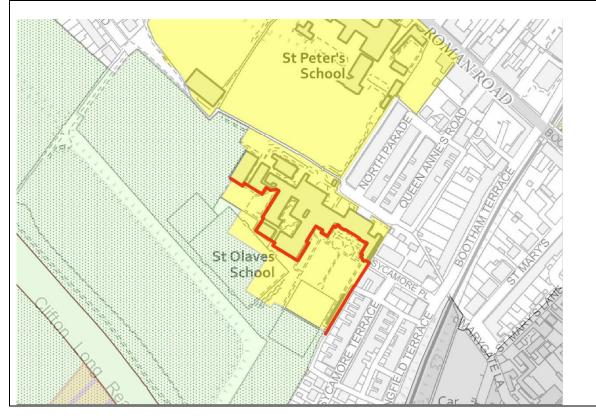
212 - St Peters School (Policies Map North)

Reason

Consistency with the Green Belt methodology. It is proposed that the green belt boundary should follow the built edge of the school buildings. [As proposed in EX/CYC/58].

Policies map boundary (2018)





Name

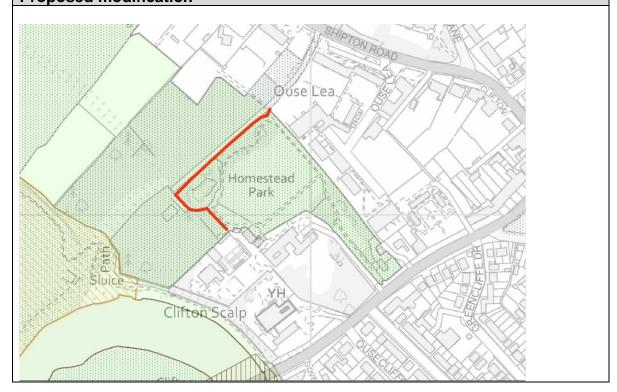
213 - Homestead Park (Policies Map North)

Reason

Consistency with the Green Belt methodology. It is proposed that the green belt boundary should follow the walled and fenced edge to the formal gardens of Homestead Park [As proposed in EX/CYC/58].

Policies map boundary (2018)





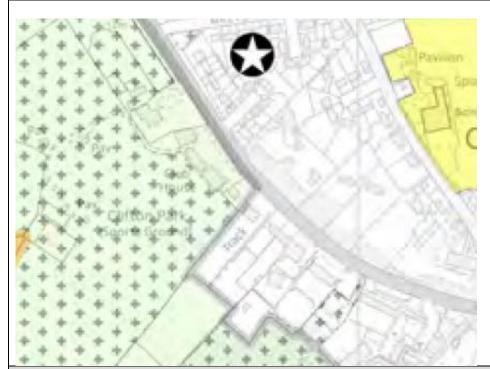
Name

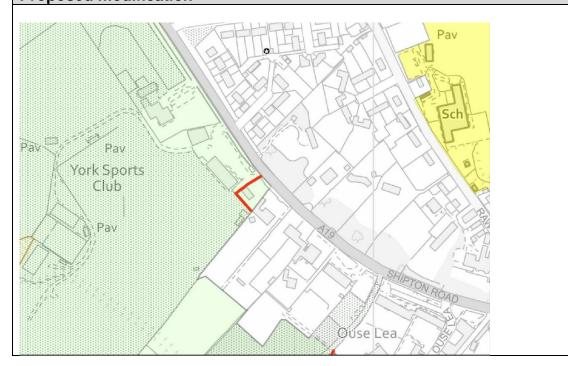
214 - Shipton Road (Policies Map North)

Reason

Consistency with the Green Belt methodology. It is proposed that the green belt boundary should follow the rear and side boundary of 27 Shipton Road. [As proposed in EX/CYC/58].

Policies map boundary (2018)





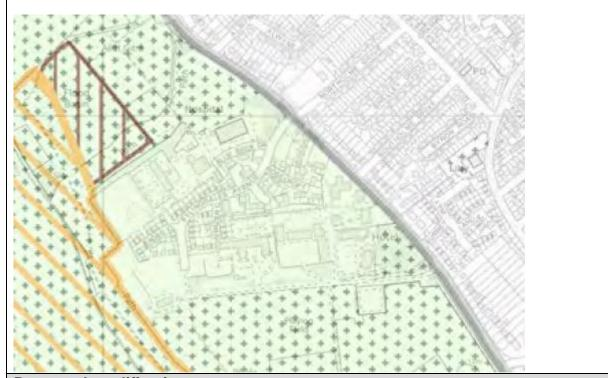
Name

215 - Clifton Park Hospital (Policies Map North)

Reason

Consistency with the Green Belt methodology. It is proposed that the green belt boundary should follow the built development boundary. [As proposed in EX/CYC/58].

Policies map boundary (2018)





Name

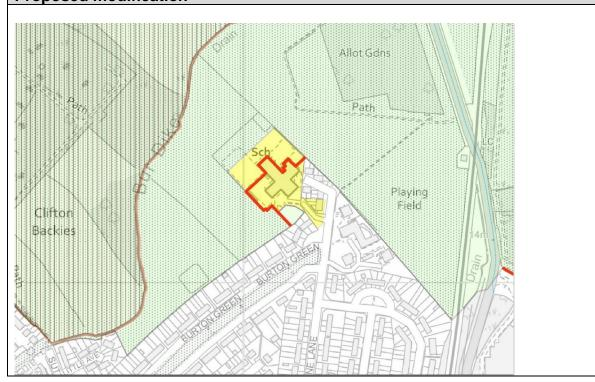
216 - Burton Stone Primary School (Policies Map North)

Reason

Consistency with the Green Belt methodology. It is proposed that the green belt boundary should follow the built edge of the School [As proposed in EX/CYC/58].

Policies map boundary (2018)





Name

217 - Nestle Factory (Policies Map North)

Reason

Consistency with the Green Belt methodology. It is proposed that the green belt boundary should follow the fenced boundary to the factory [As proposed in EX/CYC/58].

Policies map boundary (2018)





Name

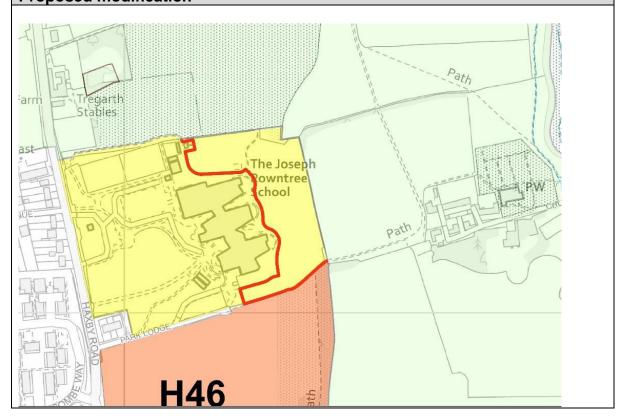
218 - Joseph Rowntree School (Policies Map North)

Reason

Consistency with the Green Belt methodology. It is proposed that the green belt boundary should follow the built edge of the School [As proposed in EX/CYC/58].

Policies map boundary (2018)





Name

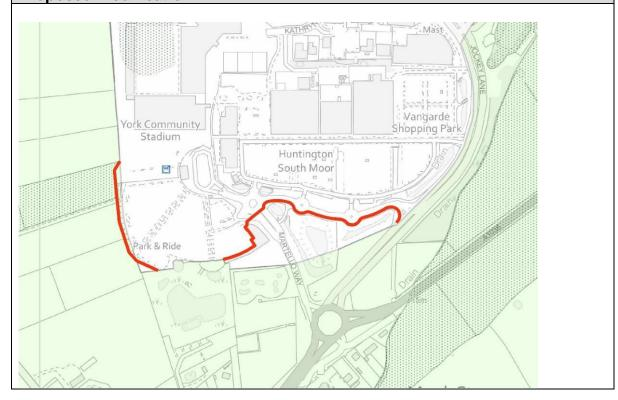
219 – Edge of Monks Cross/Vanguard Car parks (Policies Map North)

Reason

Consistency with the Green Belt methodology. It is proposed that the green belt boundary should follow the built carriageway edge and Car Parking [As proposed in EX/CYC/58].

Policies map boundary (2018)

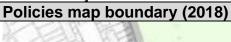




Name

220 – Pottery Lane (Policies Map North)

Consistency with the Green Belt methodology. It is proposed that the green belt boundary should follow the rear of the properties on Pottery Lane [As proposed in







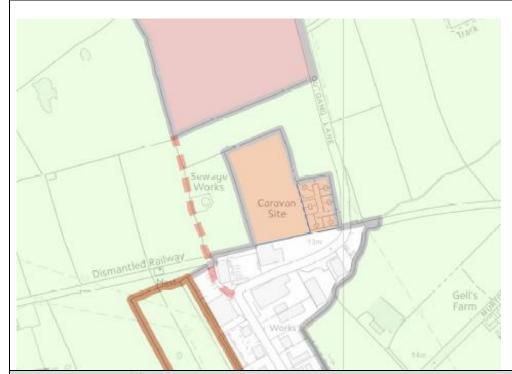
Name

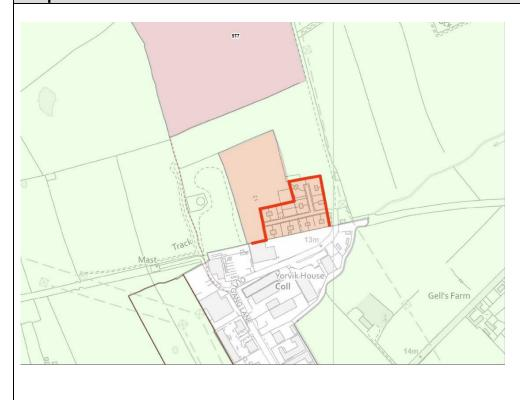
221 – Osbaldwick Gypsy and Traveller Site (Policies Map North)

Reason

Consistency to represent completed planning consent. It is proposed that the green belt boundary should follow the edge of completed development [As proposed in EX/CYC/58].

Policies map boundary (2018)





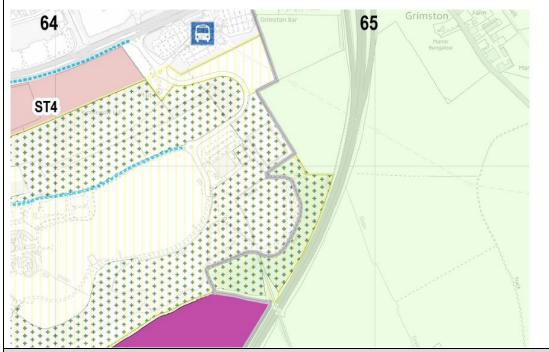
Name

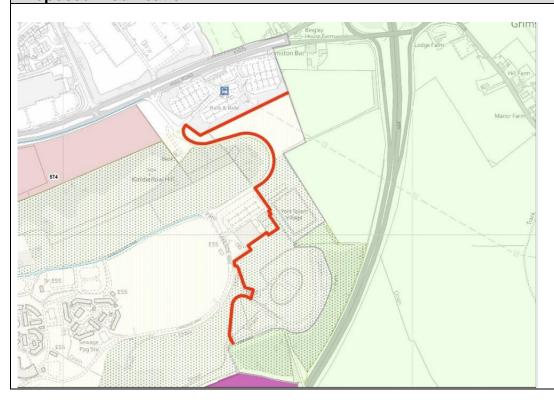
222 - University of York Campus East Eastern Boundary (Policies Map South)

Reason

Consistency with the Green Belt methodology. It is proposed that the green belt boundary should follow the edge of the park and ride, Lakeside Way and the built indoor sports provision [As proposed in EX/CYC/58].

Policies map boundary (2018)



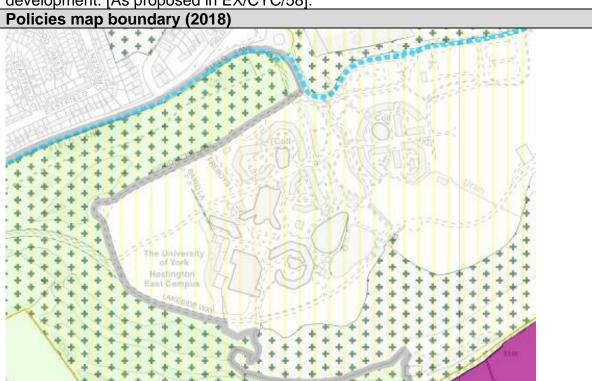


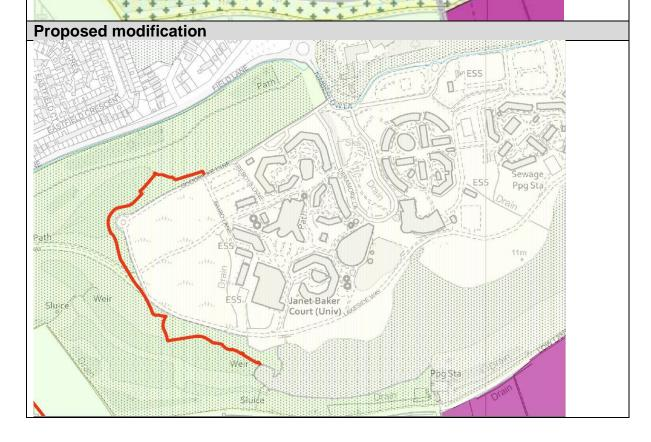
Name

223 - University of York Campus East Western Boundary (Policies Map South)

Reason

Consistency with the Green Belt methodology. It is proposed that the green belt boundary should follow the northern lake side and the built edge of consented development. [As proposed in EX/CYC/58].



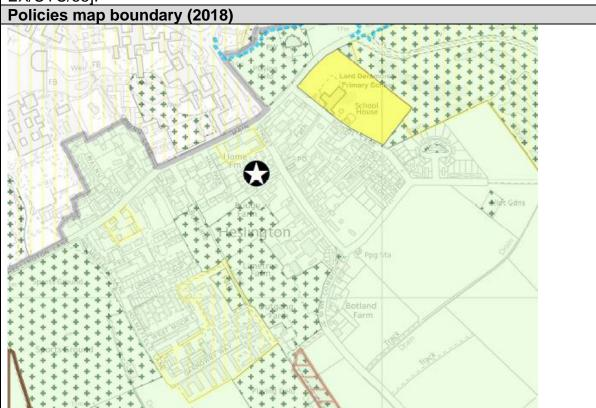


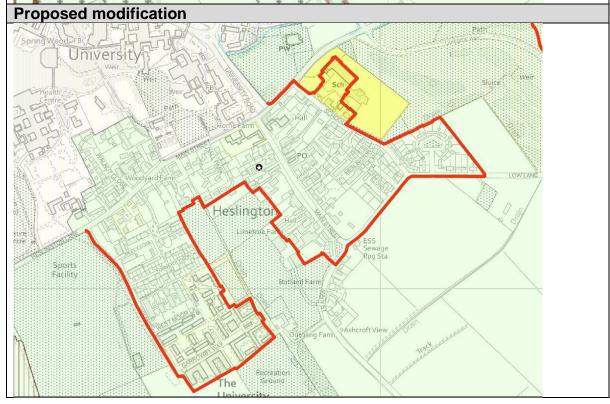
Name

224 - Heslington (Policies Map South)

Reason

Consistency with the Green Belt methodology. It is proposed that the green belt boundary should follow the edge of dense built development [As proposed in EX/CYC/58].





Name

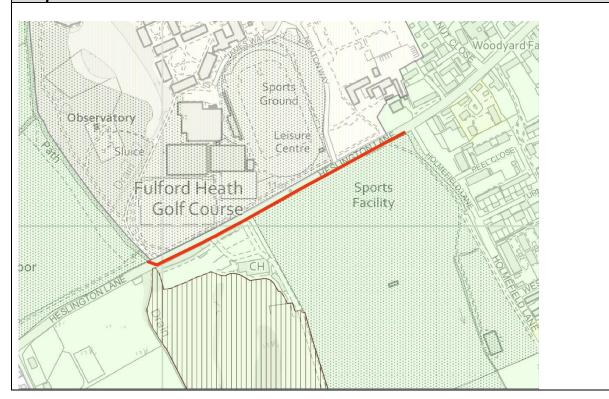
225 – Heslington, Lane south of University of York Campus West (Policies Map South)

Reason

Consistency with the Green Belt methodology. It is proposed that the green belt boundary should follow the edge of completed development rather than the allocated site which incorporates open paddock land [As proposed in EX/CYC/58].

Policies map boundary (2018)





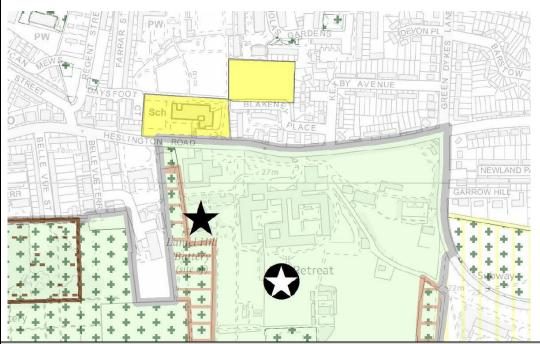
Name

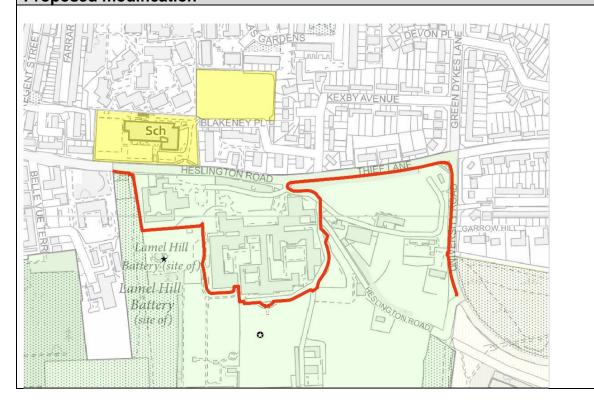
226- Heslington Road and the Retreat (Policies Map South)

Reason

Consistency with the Green Belt methodology. It is proposed that the green belt boundary should follow the south carriageway edge Heslington Lane and Thief Lane and the edge of built development at the Retreat [As proposed in EX/CYC/58].

Policies map boundary (2018)





Name

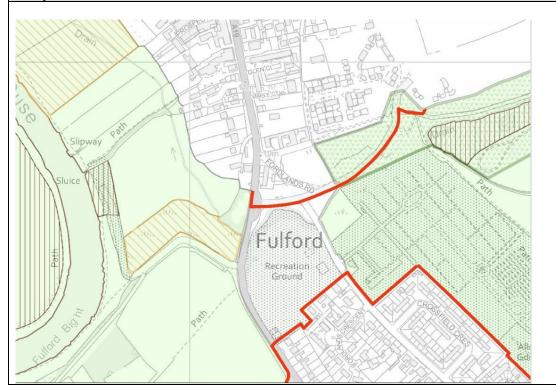
227 - Germany Beck and Fordlands Road (Policies Map South)

Reason

Consistency with the Green Belt methodology. It is proposed that the green belt boundary should follow the southern edge of Thornton Road and the built up edge to the north of Fordlands Road Estate. Recreation Ground becomes Green Belt. [As proposed in EX/CYC/58].

Policies map boundary (2018)





Name

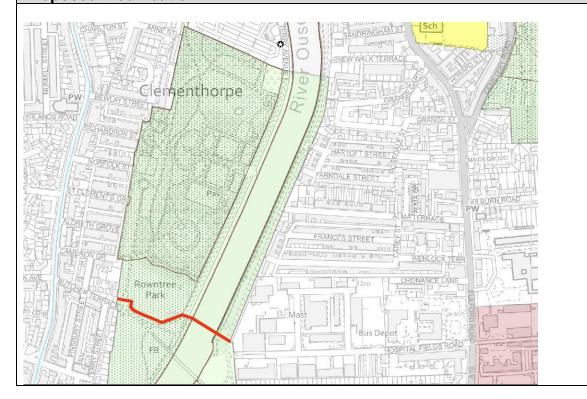
228 - Rowntree Park (Policies Map South)

Reason

Consistency with the Green Belt methodology. It is proposed that the green belt boundary should follow the fenced edge to Rowntree park and cut across the River at this point. [As proposed in EX/CYC/58].

Policies map boundary (2018)





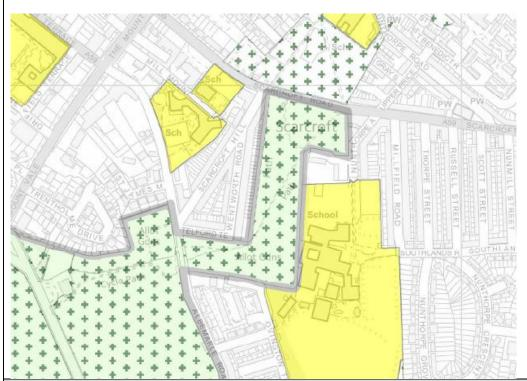
Name

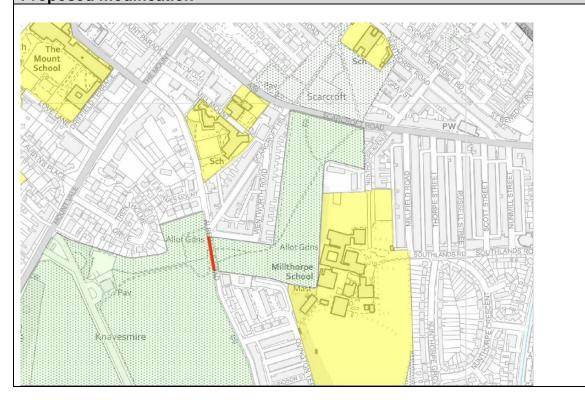
228 - Scarcroft Allotments (Policies Map South)

Reason

Consistency with the Green Belt methodology. It is proposed that the green belt boundary should continue to follow the western edge of Albermarle Road [As proposed in EX/CYC/58].

Policies map boundary (2018)





Name

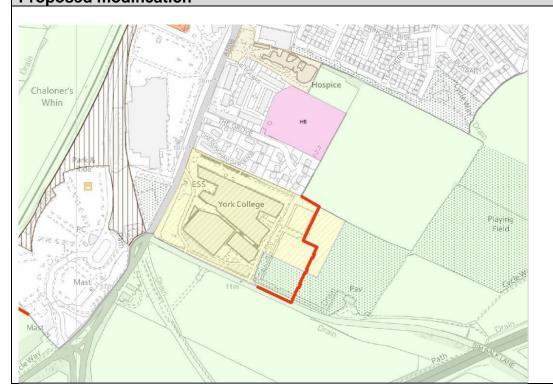
229 - York College (Policies Map South)

Reason

Consistency with the Green Belt methodology. It is proposed that the boundary should follow the currently identifiable features of the edge of the existing sports pitch to the east and the northern carriageway of Sim Balk Lane to the south [As proposed in EX/CYC/58].

Policies map boundary (2018)





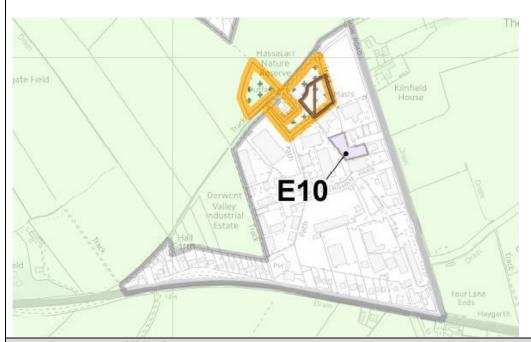
Name

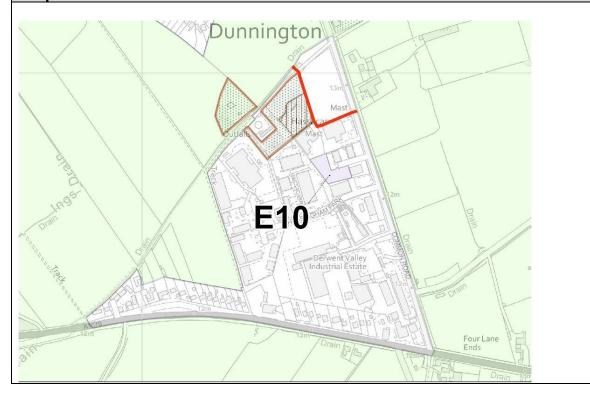
230 - Derwent Valley Industrial Estate (Policies Map North)

Reason

Consistency with the Green Belt methodology. It is proposed that the green belt boundary should follow the defined field boundary. [As proposed in EX/CYC/58].

Policies map boundary (2018)





Name

231 - Elvington Primary School (Policies Map South)

Reason

Consistency with the Green Belt methodology. It is proposed that the green belt boundary should follow the edge of the built edge of the school. [As proposed in EX/CYC/58].

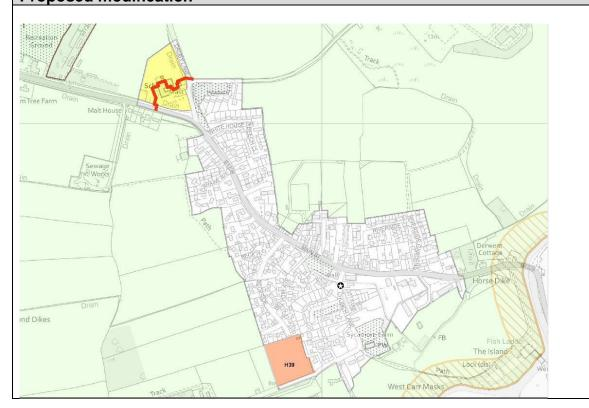
Policies map boundary (2018)

Elvington

Elvington

Elvington

Fiving to the standard of the s

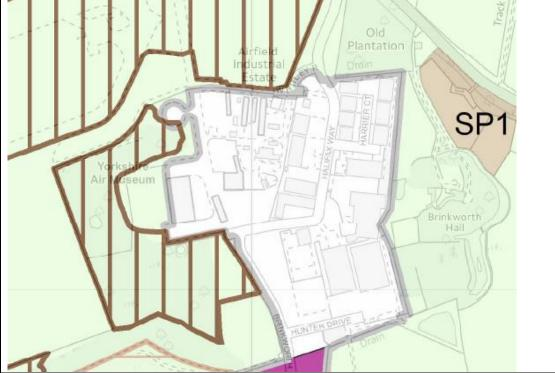


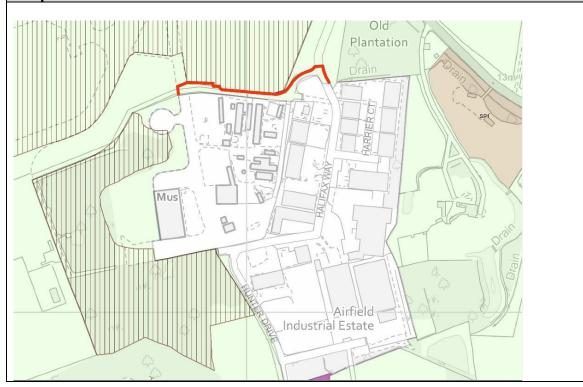
Name

232 - Elvington Airfield Industrial Estate(Policies Map South)

Consistency with the Green Belt methodology.. It is proposed that the green belt boundary should follow the edge of carriageway, insetting the road. [As proposed in EX/CYC/58].







Name 233 - Poppleton Primary School (Policies Map North) Consistency with the Green Belt methodology. It is proposed that the green belt boundary should follow the built edge of the school. [As proposed in EX/CYC/58]. Policies map boundary (2018) **Proposed modification** Nether Poppleton

Poppleton

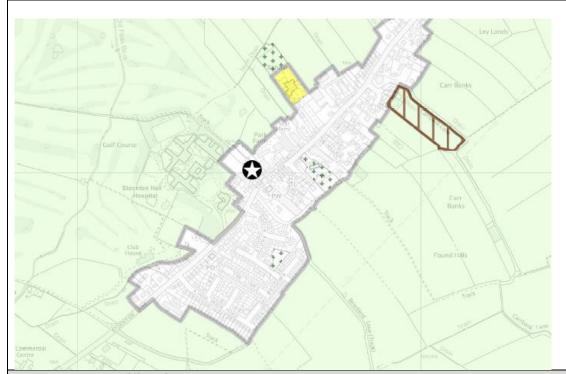
Name

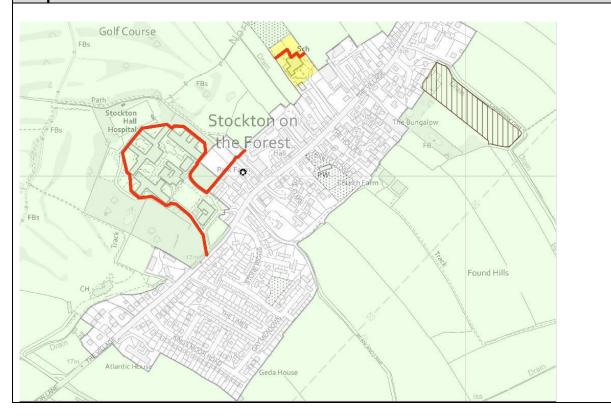
234 – Stockton on the Forest (Policies Map North)

Reason

Consistency with the Green Belt methodology. It is proposed that the green belt boundary should follow the fenced edge of the development. [As proposed in EX/CYC/58].

Policies map boundary (2018)





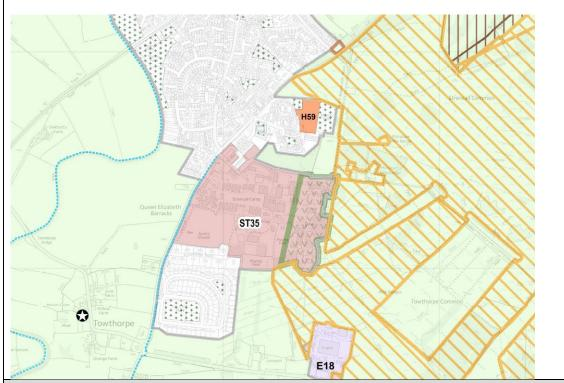
Name

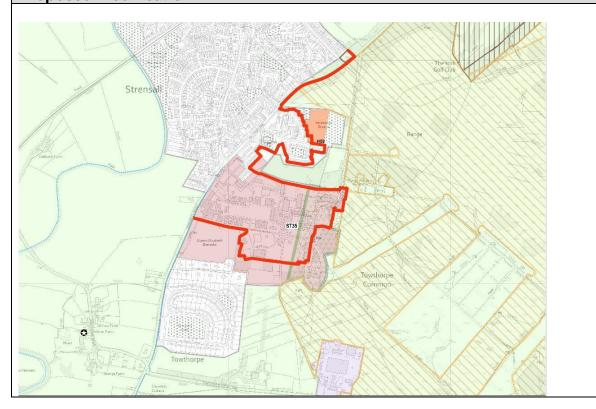
235 - Strensall (Policies Map North)

Reason

Consistency with the Green Belt methodology. It is proposed that the green belt boundary should follow the edge of the densely developed site. [As proposed in EX/CYC/58].

Policies map boundary (2018)





Name 236 - H23 (Policies Map North) To remove H23 allocation to reflect the site has been built out. Policies map boundary (2018) **Proposed modification**

Name

236 - H22 (Policies Map North)

Reason

To remove H22 allocation to reflect the site has been built out.

Policies map boundary (2018)



