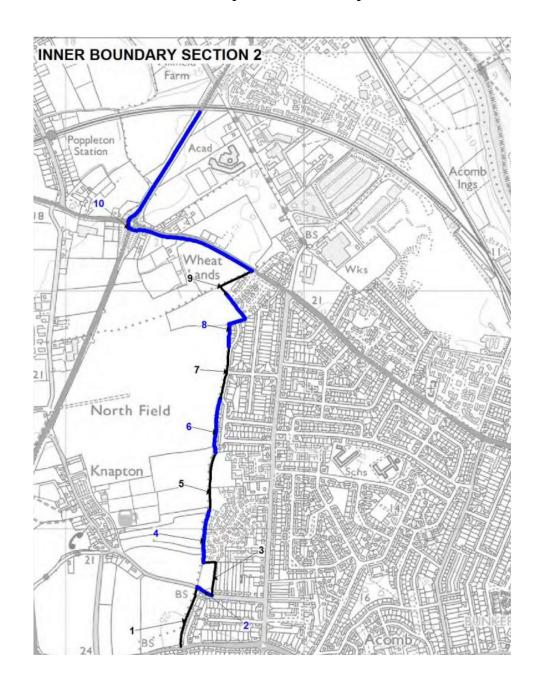
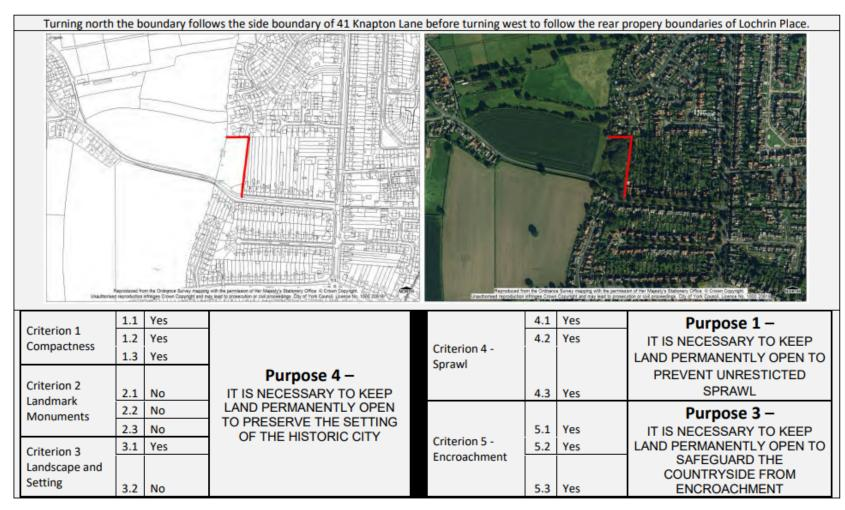
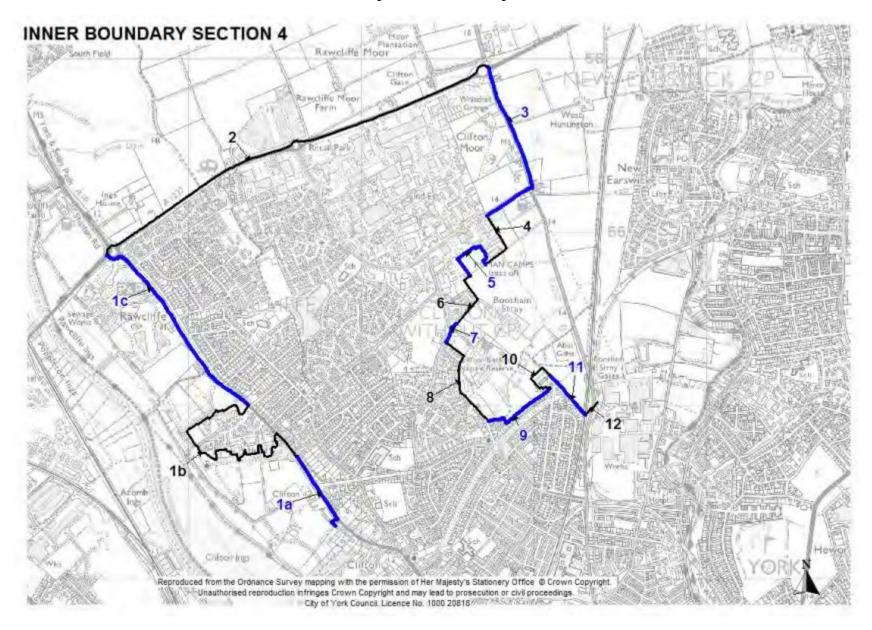
## Inner Boundary Section 2 - Boundary 3



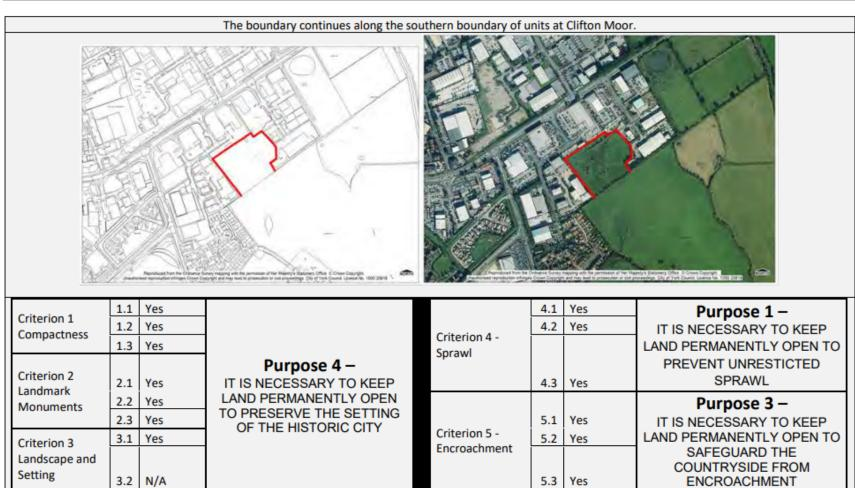
Section:	Boundary:	Boundary Name:
2	3	Knapton Lane

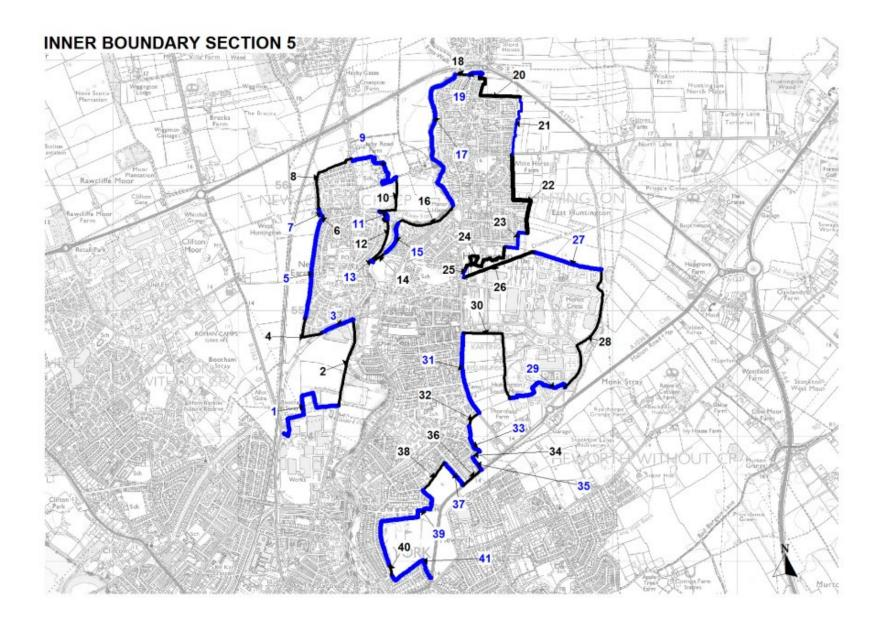


## **Inner Boundary Section 4 - Boundary 5**



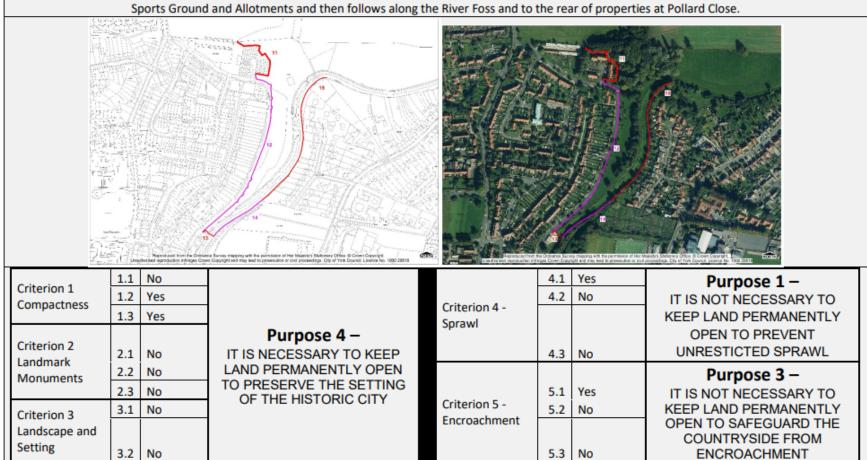
Section:	Boundary:	Boundary Name:
4	5	Clifton Moor Inset





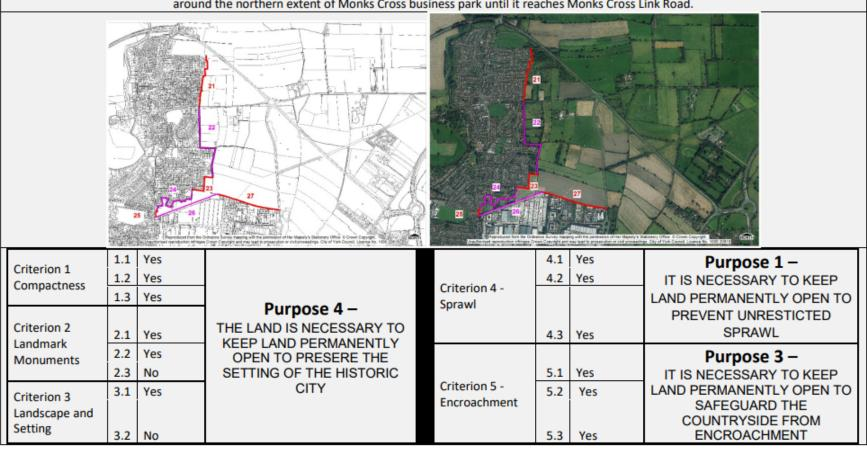
Section:	Boundary:	Boundary Name:
5	11-15	East of Woodland Place to rear of Pollard Close

The boundary follows along the rear of properties north east of Woodland Place and continues along the road carriageway of Willow Bank until Willow Bank Road towards the River Foss and moves further east through Willow Bank Road at River Foss and heads north from River Foss to the West of Huntington Road Sports Ground and Allotments and then follows along the River Foss and to the rear of properties at Pollard Close.



Section:	Boundary:	Boundary Name:
5	21-27	Land to the East of Huntington and North of Monks Cross

The boundary runs south along the curtilages of residential properties on Avon Drive, Witham Drive, Broome Way, Broome Close, Southdown Road and Cotswold Way, it crosses North Lane and continues south along the curtilages of properties on North Moor, Keith Avenue, Lea Field Court, Lea Way and Woodland Way. It turns west following the curtilages of properties on Heathside until it reaches New Lane. After a short section of New Lane it extends east around the northern extent of Monks Cross business park until it reaches Monks Cross Link Road.



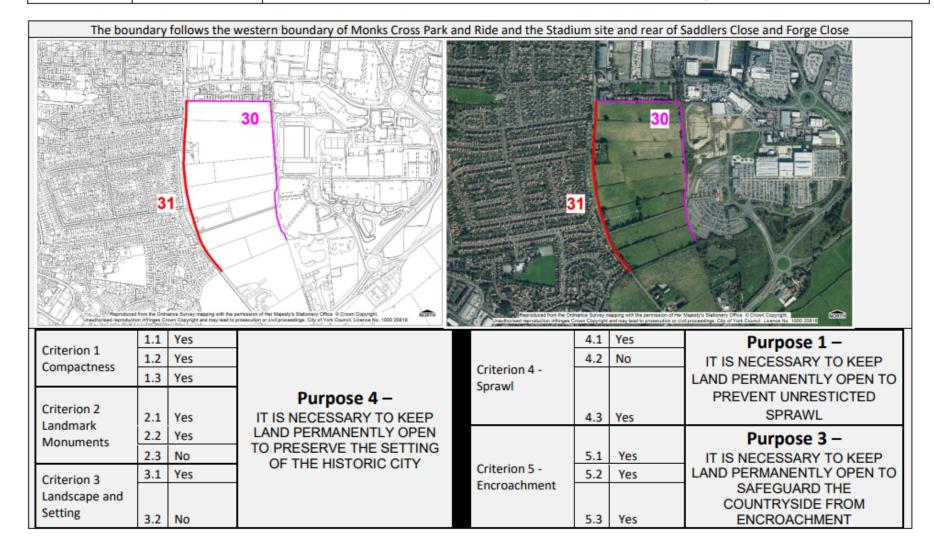
Section:

Boundary:

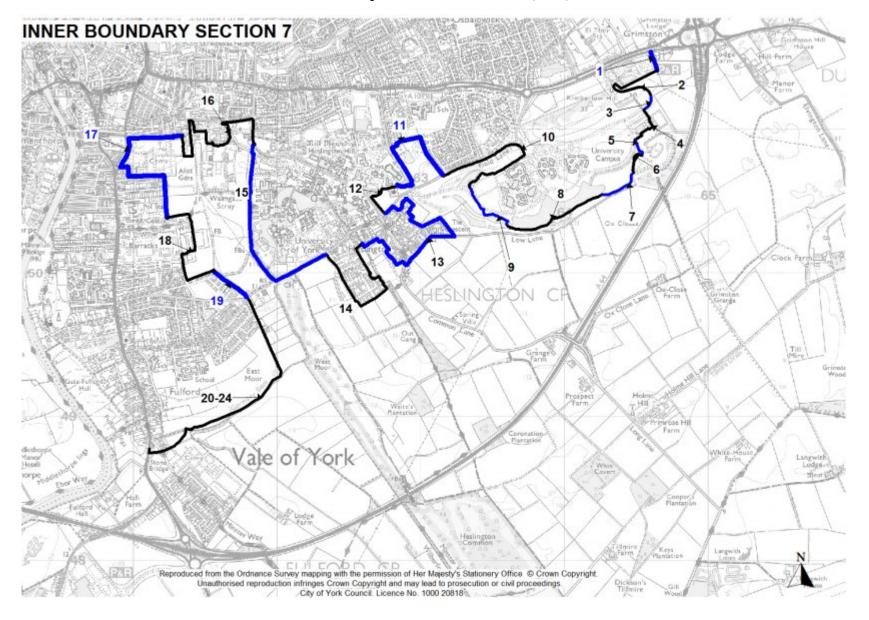
Boundary Name:

30 - 31

Land West of Monks Cross Park & Ride and the Stadium, south of Saddlers Close and Forge
Close and east of New Lane Huntington



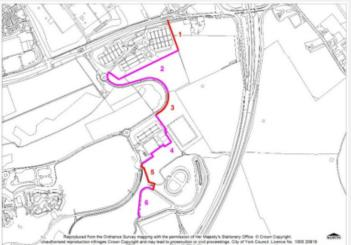
Inner Boundary Section 7 - Boundaries 1-6, 9-12, 13-14



Section:	Boundaries:	Boundary Name:				
7	1-6	East of Grimston Bar Park and Ride and University of York Sports Village				

The boundary runs along the east and south sides of the Grimston Bar Park and Ride car park site, and then follows Lakeside Way south to the edge of the York Sport Village complex, wrapping around the main car park and the indoor sports provision. It then follows the access path back onto Lakeside Way briefly before extending south along the velodrome access road and wrapping around the outside edge of the outdoor cycle loop.

This is a proposed modification from the boundary submitted in the City of York Local Plan (2018). Please see Annex 6 for further details.





Criterion 1	1.1	Yes
Compactness	1.2	Yes
compacticss	1.3	Yes
Criterion 2	2.1	No
Landmark	2.2	No
Monuments	2.3	No
Criterion 3	3.1	Yes
Landscape and		
Setting	3.2	No

Purpose 4 –
IT IS NECESSARY TO KEEP
LAND PERMANENTLY OPEN
TO PRESERVE THE SETTING
OF THE HISTORIC CITY

	4.1	Yes	Purpose 1 –
Criterion 4 -	4.2	Yes	IT IS NECESSARY TO KEEP LAND PERMANENTLY OPEN TO
Sprawl			PREVENT UNRESTRICTED
	4.3	Yes	SPRAWL
			Purpose 3 –
	5.1	Yes	Purpose 3 – IT IS NECESSARY TO KEEP
Criterion 5 -	5.1 5.2	Yes Yes	•
Criterion 5 - Encroachment			IT IS NECESSARY TO KEEP
			IT IS NECESSARY TO KEEP LAND PERMANENTLY OPEN TO

Section:	Boundaries:	Boundary Name:
7	9-12	Buffers to University campuses, Badger Hill and Heslington Village

The boundary crosses the lake along the built edge of the weir, follows the northern banks of the eastern lake and the edge of the proposed University colleges development up to and around where it meets the northern lake before it cuts back to Goodricke Lane and onto Field Lane, before turning north to include Pond Field and turning west around the grounds of Heslington Church until Field Lane/Main Street.

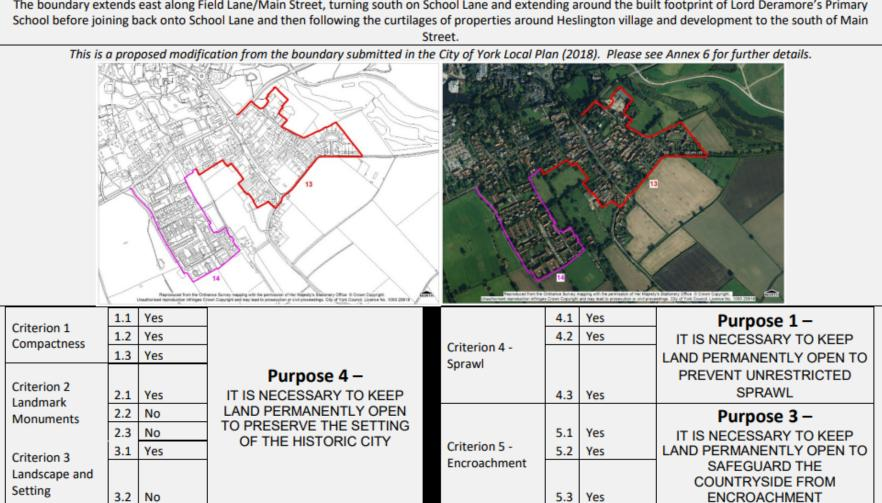
This is a proposed modification from the boundary submitted in the City of York Local Plan (2018). Please see Annex 6 for further details



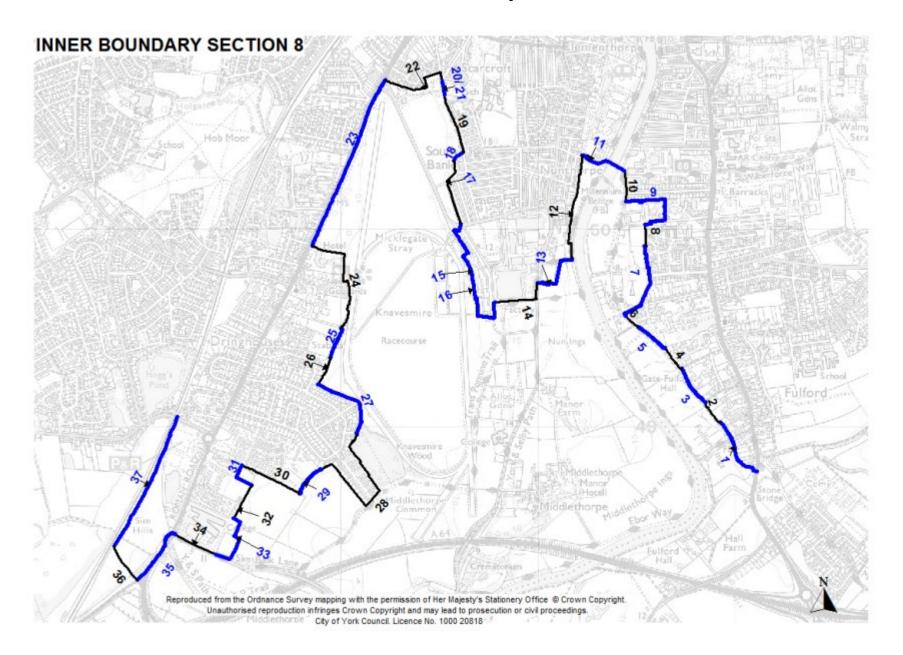
	7), 5/0% 78	AND THE PROPERTY OF THE PARTY O	A Cheban	PERSONAL PROPERTY AND ADDRESS OF THE PERSON ADDRESS OF THE PERSON AND ADDRESS OF THE PERSON AND ADDRESS OF THE PERSON AND ADDRESS OF THE PERSON ADDRESS OF THE PERSON ADDRESS OF THE PERSON ADDRESS OF THE PERSON AND ADDRESS OF THE PERSON AND ADDRESS OF T	or printer and a select		eelings. City of York Council Licence No. 1080 28816
Criterion 1	1.1				4.1		Purpose 1 –
Compactness	1.2	Yes		Criterion 4 -	4.2	Yes	IT IS NECESSARY TO KEEP
	1.3	Yes		Sprawl			LAND PERMANENTLY OPEN TO
Criterion 2 Landmark Monuments Criterion 3 Landscape and Setting			Purpose 4 – IT IS NECESSARY TO KEEP LAND PERMANENTLY OPEN TO PRESERVE THE SETTING OF THE HISTORIC CITY				PREVENT UNRESTRICTED
	2.1	Yes			4.3	Yes	SPRAWL
	2.2	Yes					Purpose 3 –
	2.3	No			5.1	Yes	IT IS NECESSARY TO KEEP
	3.1	Yes		Criterion 5 -	5.2	Yes	LAND PERMANENTLY OPEN TO
				Encroachment			SAFEGUARD THE
							COUNTRYSIDE FROM
	3.2	No			5.3	Yes	ENCROACHMENT

Section:	Boundaries:	Boundary Name:
7	13-14	Heslington Village

The boundary extends east along Field Lane/Main Street, turning south on School Lane and extending around the built footprint of Lord Deramore's Primary



**Section 8 - Boundary 9** 



Section:	Boundary:	Boundary Name:
8	9	Fulford Cross Allotment Gardens

