

How to navigate this document


Content **Report Section Applicable Annex** Section 3: Policy Context The current status of York's **Green Belt** Section 4: York Local Plan The Local Plan's Strategic Annex 1: GIS map evidence to Strategic Approach to the Approach to York's Green Belt support Sections 4 and 5 Green Belt Section 4: York Local Plan Defining Outer Annex 2: York Green Belt Strategic Approach to the Outer Boundary Section York's **Boundary** Green Belt Descriptions and **Green Belt:** Justifications Inner, Outer Section 5: Methodology for and Inset **Defining Green Belt** boundaries **Boundaries** Inner Section 4: York Local Plan Annex 3: York Green Belt Strategic Approach to the Inner Boundary Section **Boundary** Green Belt Descriptions and **Justifications** Section 5: Methodology for **Defining Green Belt Boundaries Urban Areas in** Section 6: Urban Areas in Annex 4: Urban Areas in the the General the General Extent of the General Extent of the Green **Extent of the** Green Belt Belt Descriptions and **Green Belt** Justifcations Section 7: Exceptional **Demonstrating the Case for** Circumstances **Exceptional Circumstances** Do they exist? What are they? Section 8: Development Annex 5: Sites Proposed in **Applying Exceptional** Sites in the Green Belt the General Extent of the Circumstances York Green Belt Conclusion Section 9: Conclusions Annex 6: Modifications as a result of 2018 mapping and data check

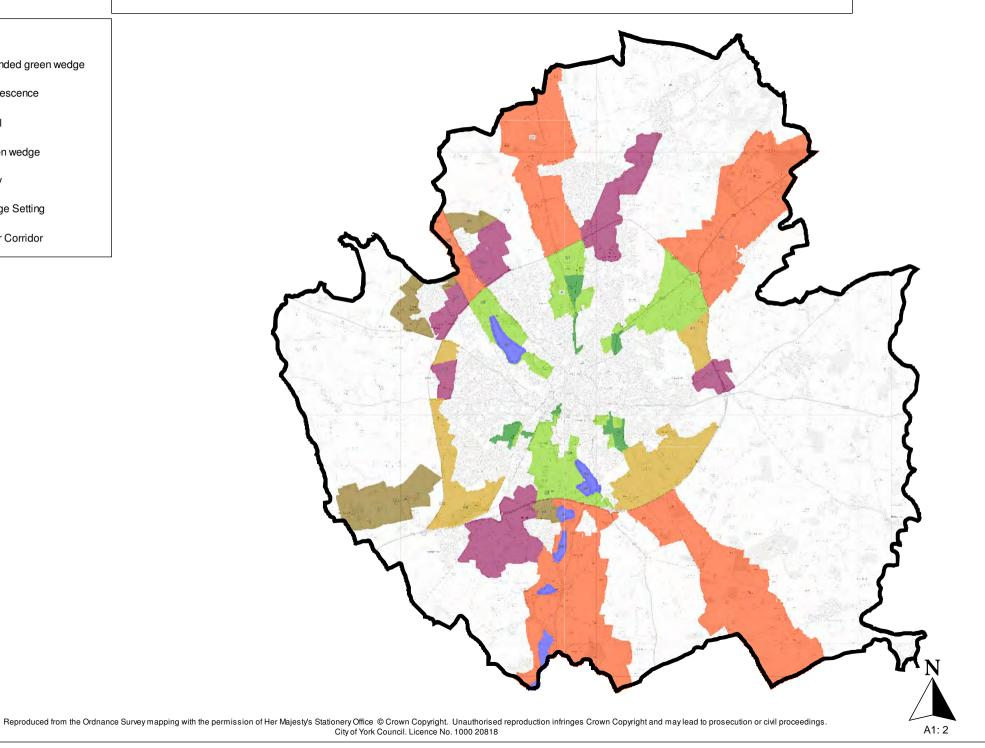
ANNEX 1: GIS MAP EVIDENCE TO SUPPORT SECTIONS 4 AND 5

Contents:

Historic Character and Setting	2
International Nature Conservation (RAMSAR, SAC, SPA)	3
National Nature Conservation (SSSIs)	
Local Nature Conservation (SINC, Candidate SINC, LNR)	5
Green Infrastructure Corridors	
Ancient Woodland	7
Openspace	8
Openspace Typology	9
Conservation Areas	10
Listed Buildings	11
Scheduled Monuments	12
Historic Parks and Gardens	13
Long Distance Views	14
City Wide Views	15
Historic Landscape Character - Broad Types	16
Historic Landscape Character - Urban Types	17
Historic Landscape Character - Rural Types	18
Historic Landscape Character - Age of Landscape	19
Historic Landscape Character - Legibility of Landscape	20
Figure Ground	21
Urban Characterisation	22
ECUS Landscape Character	23
Public Rights of Way	24

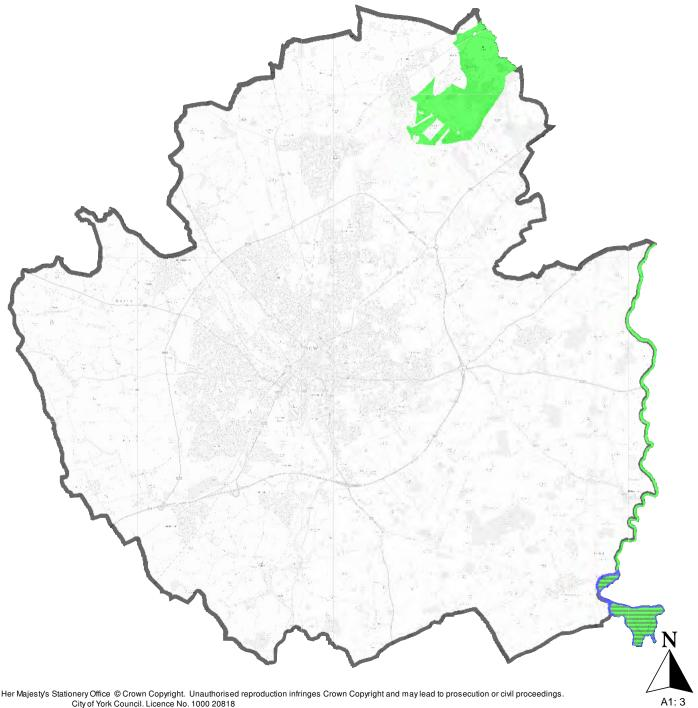
Map of Historic Character & Setting





Map of International Nature Conservation (RAMSAR, SAC, SPA)



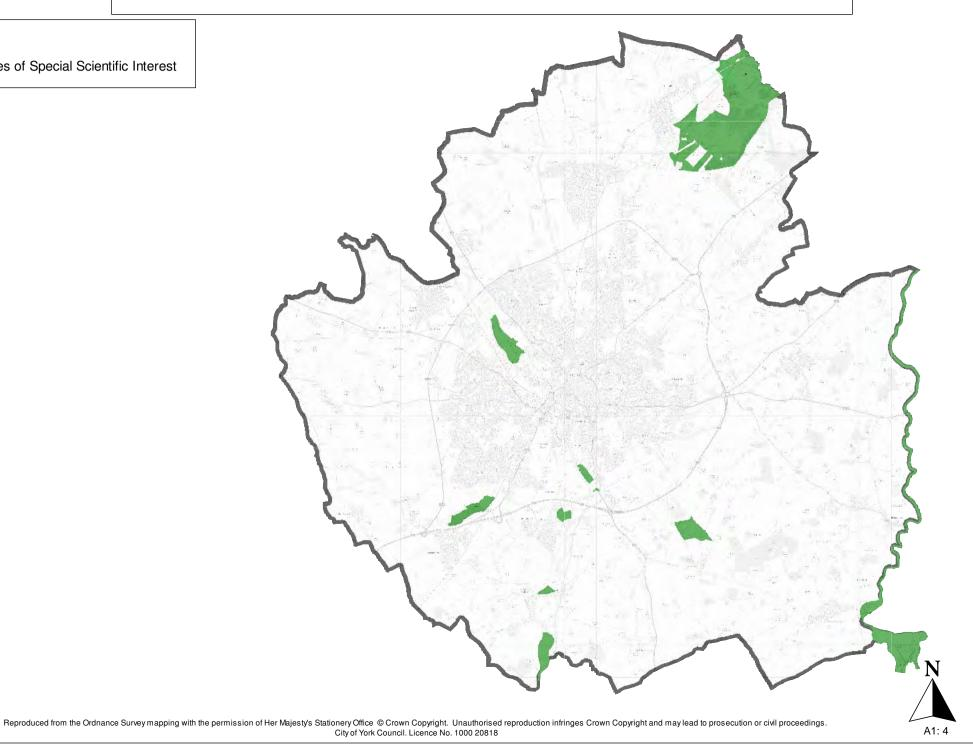


Reproduced from the Ordnance Survey mapping with the permission of Her Majesty's Stationery Office © Crown Copyright. Unauthorised reproduction infringes Crown Copyright and may lead to prosecution or civil proceedings. City of York Council. Licence No. 1000 20818

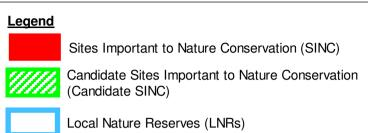
Map of National Nature Conservation (SSSIs)

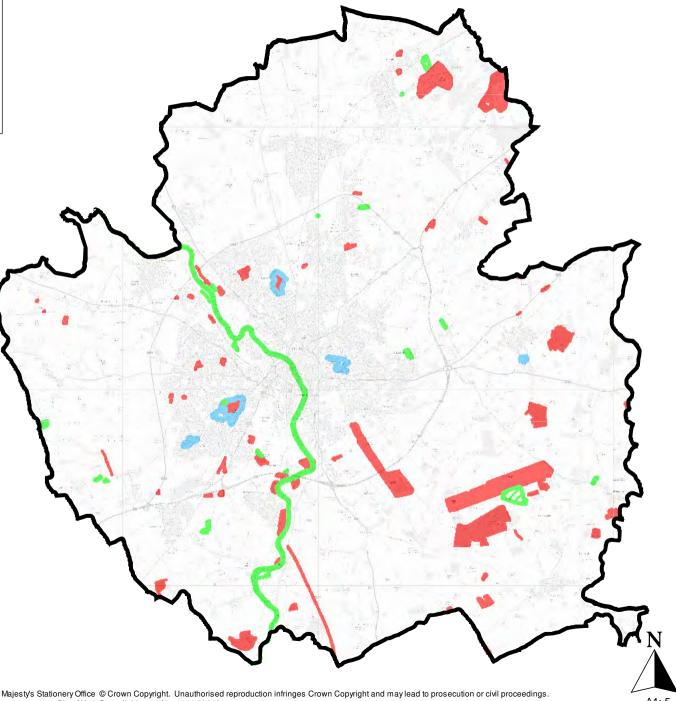


Sites of Special Scientific Interest



Map of Local Nature Conservation (SINC, Candidate SINC, LNR)





Reproduced from the Ordnance Survey mapping with the permission of Her Majesty's Stationery Office © Crown Copyright. Unauthorised reproduction infringes Crown Copyright and may lead to prosecution or civil proceedings.

City of York Council. Licence No. 1000 20818

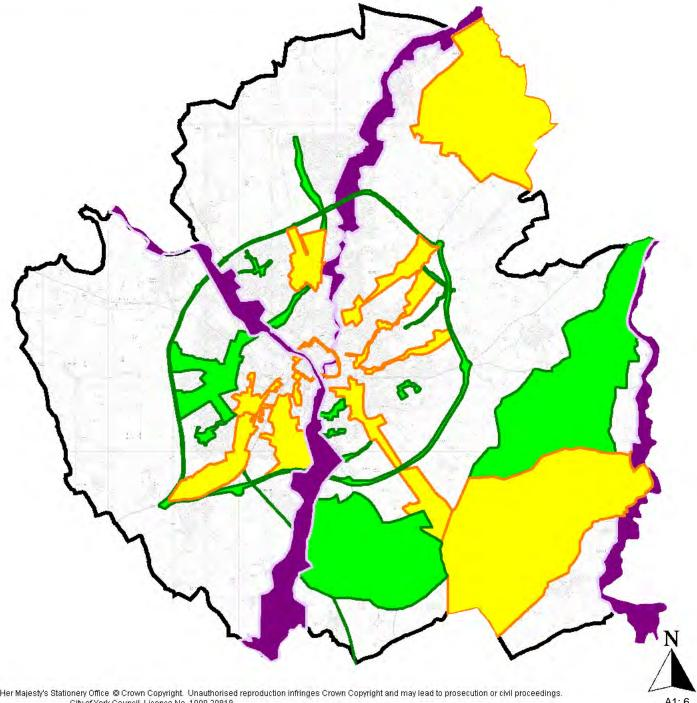
York's Green Infrastructure Corridors

York Green Infrastructure Corridors

District Green Corridor

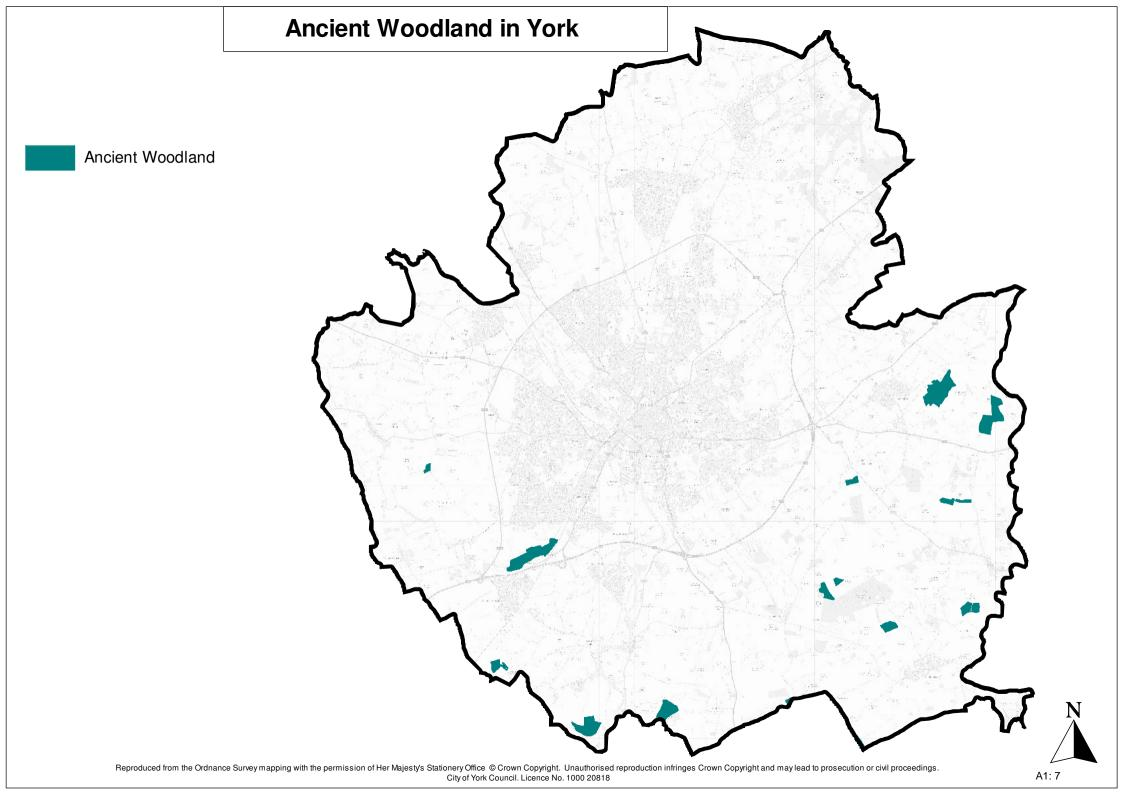
Local Green Corridor

Regional Green Corridor



Reproduced from the Ordnance Survey mapping with the permission of Her Majesty's Stationery Office © Crown Copyright. Unauthorised reproduction infringes Crown Copyright and may lead to prosecution or civil proceedings.

City of York Council. Licence No. 1000 20818

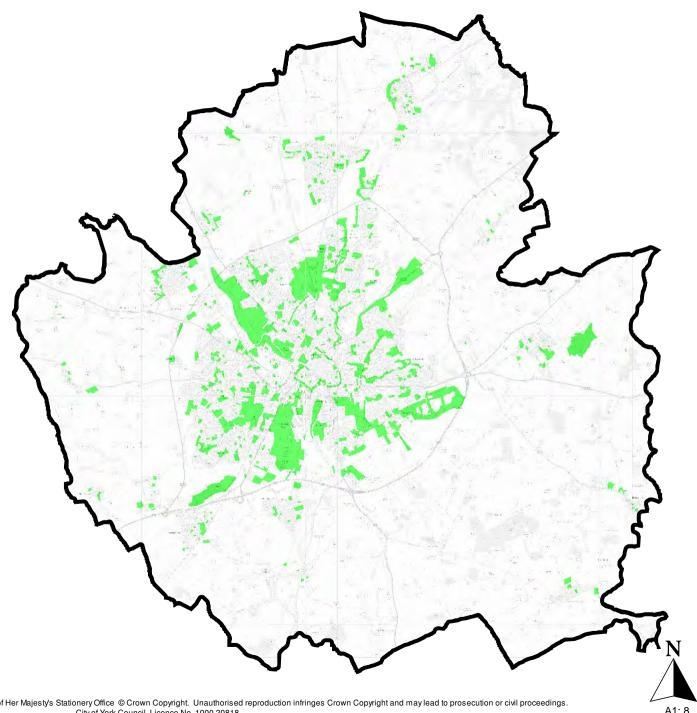


Openspace in York

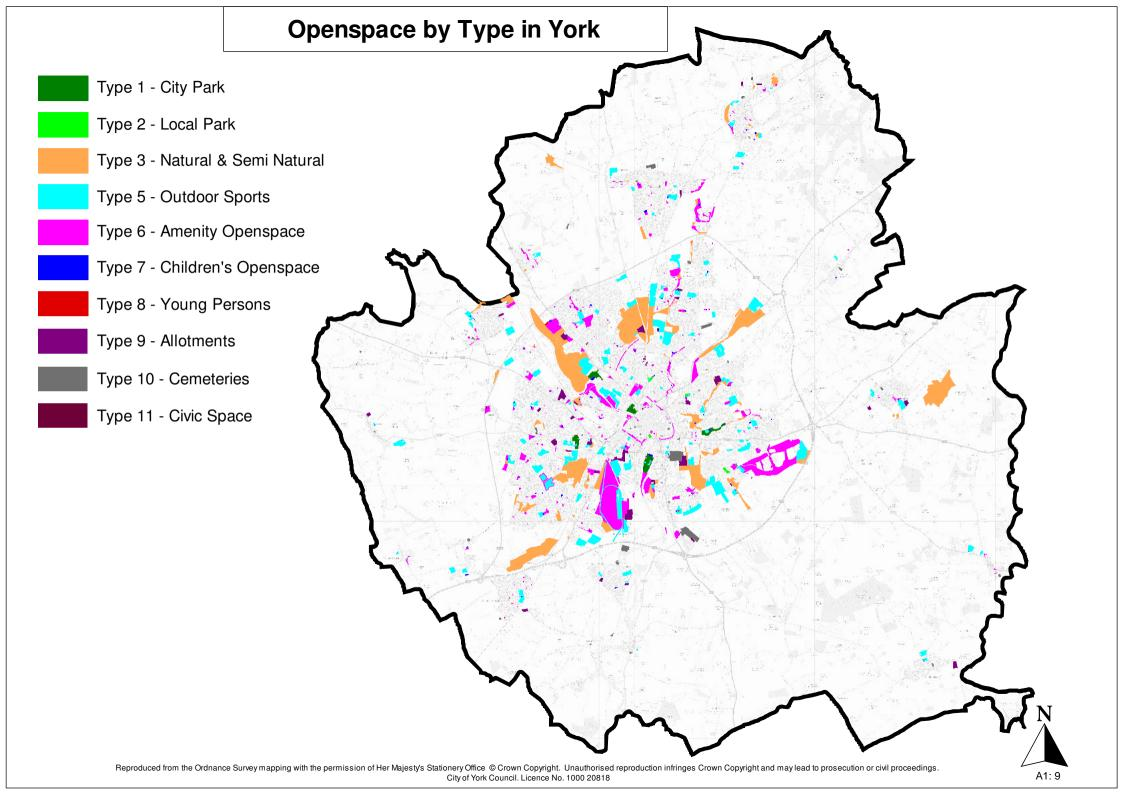
All Openspace



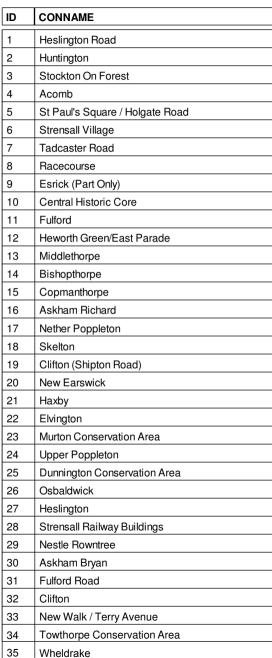
(Source: Openspace Study, 2014 updated 2017)

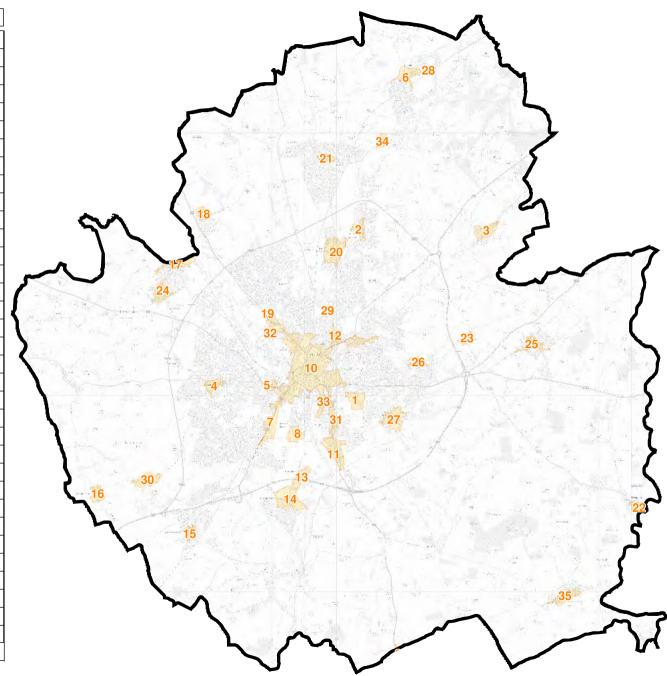


Reproduced from the Ordnance Survey mapping with the permission of Her Majesty's Stationery Office © Crown Copyright. Unauthorised reproduction infringes Crown Copyright and may lead to prosecution or civil proceedings. City of York Council. Licence No. 1000 20818



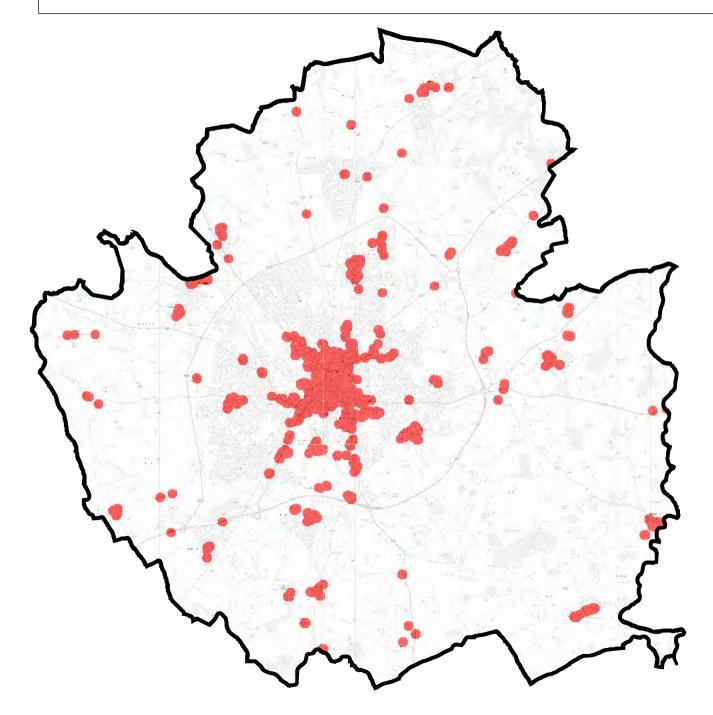
Map of Conservation Areas







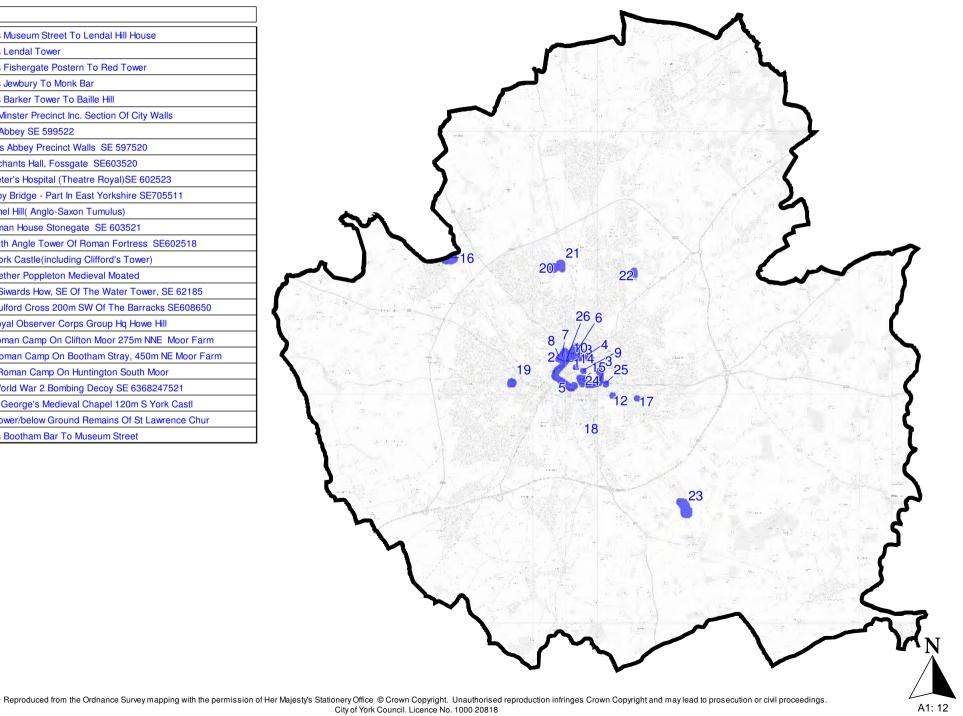
Map of Listed Buildings

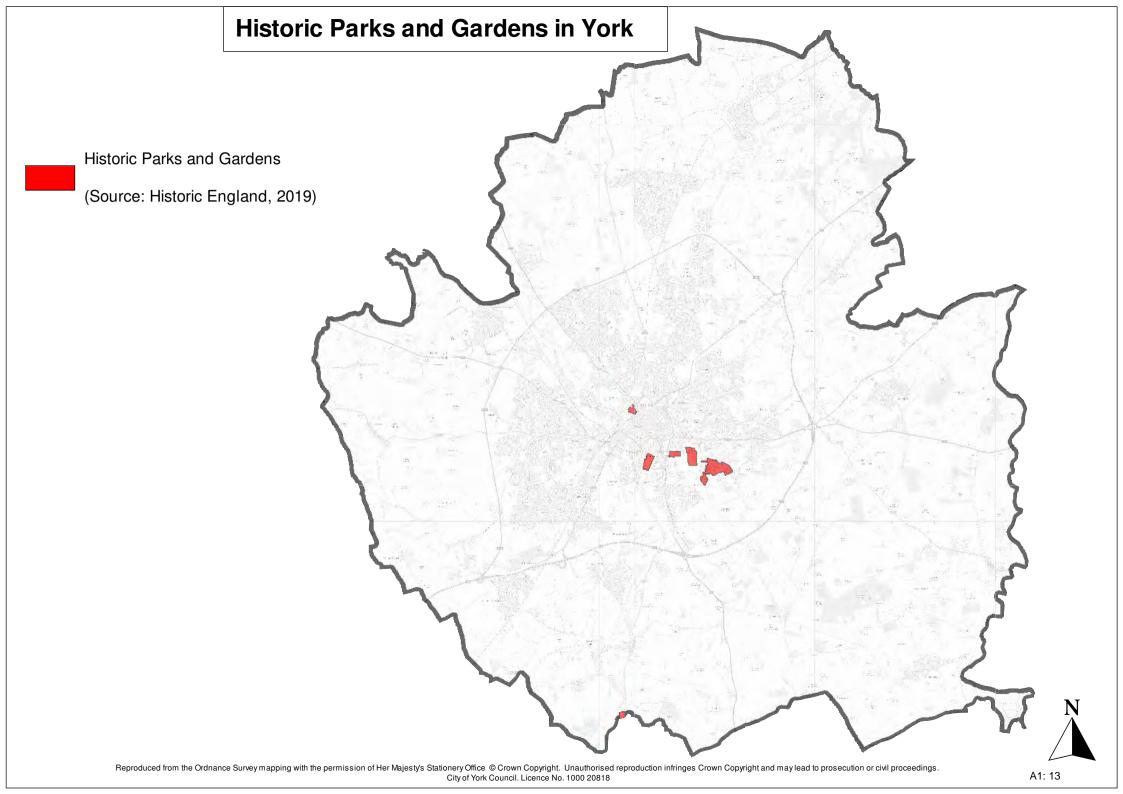




Map of Scheduled Monuments

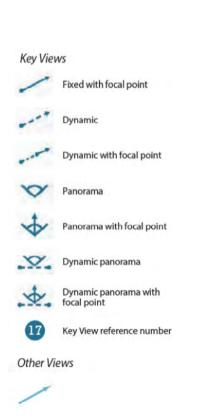
FID	CONNAME
1	SMR 30 City Walls Museum Street To Lendal Hill House
2	SMR 30 City Walls Lendal Tower
3	SMR 30 City Walls Fishergate Postern To Red Tower
4	SMR 30 City Walls Jewbury To Monk Bar
5	SMR 30 City Walls Barker Tower To Baille Hill
6	SMR 13280 York Minster Precinct Inc. Section Of City Walls
7	SMR12 St Mary's Abbey SE 599522
8	SMR 12A St Mary's Abbey Precinct Walls SE 597520
9	SMR No.234; Merchants Hall, Fossgate SE603520
10	SMR No.279 St Peter's Hospital (Theatre Royal)SE 602523
11	SMR No.171; Kexby Bridge - Part In East Yorkshire SE705511
12	SMR No. 287; Lamel Hill(Anglo-Saxon Tumulus)
13	SMR No.356; Norman House Stonegate SE 603521
14	SMR No. 537; South Angle Tower Of Roman Fortress SE602518
15	SMR No.13275; York Castle(including Clifford's Tower)
16	SMR No 28234; Nether Poppleton Medieval Moated
17	SMR No. 26623; Siwards How, SE Of The Water Tower, SE 62185
18	SMR No. 26618 Fulford Cross 200m SW Of The Barracks SE608650
19	SMR No.32702 Royal Observer Corps Group Hq Howe Hill
20	SMR No.30152 Roman Camp On Clifton Moor 275m NNE Moor Farm
21	SMR No.30127; Roman Camp On Bootham Stray, 450m NE Moor Farm
22	SMR NO. 34718; Roman Camp On Huntington South Moor
23	SMR No.34828; World War 2 Bombing Decoy SE 6368247521
24	SMR No.34837 St George's Medieval Chapel 120m S York Castl
25	SMR No. 34838 Tower/below Ground Remains Of St Lawrence Chur
26	SMR 30 City Walls Bootham Bar To Museum Street

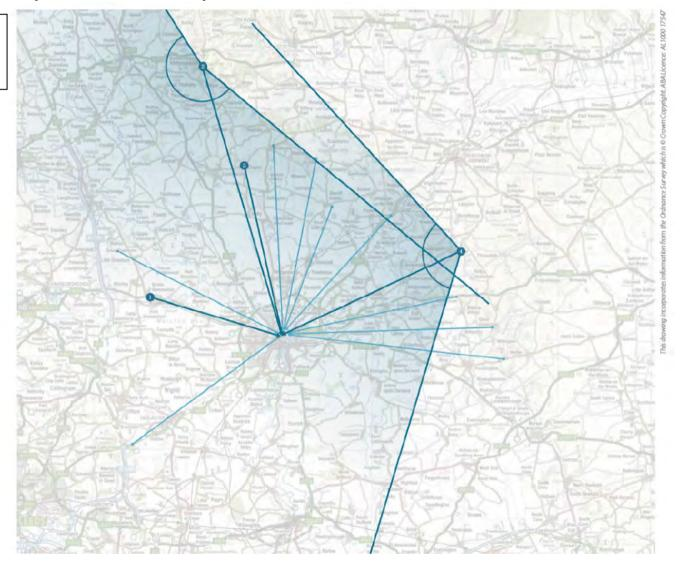




York Central Historic Core Strudy – Part 1: Views Analysis

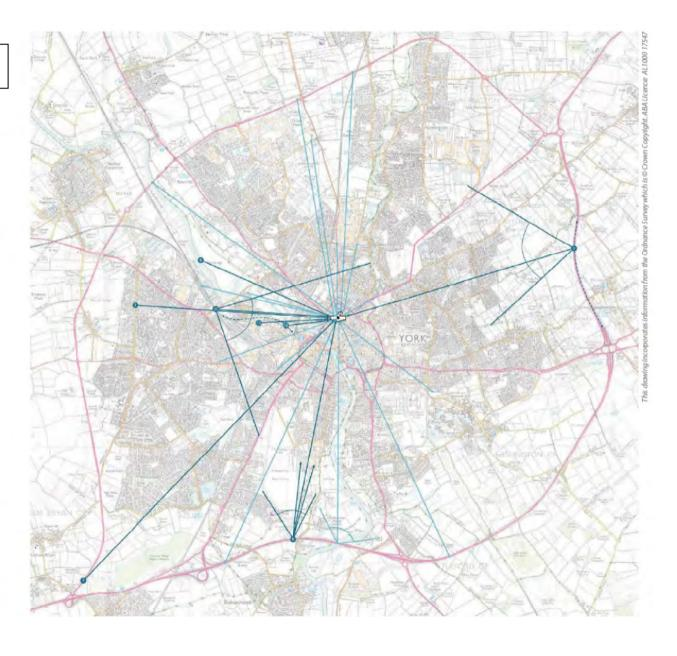
All long distance views





All city-wide views

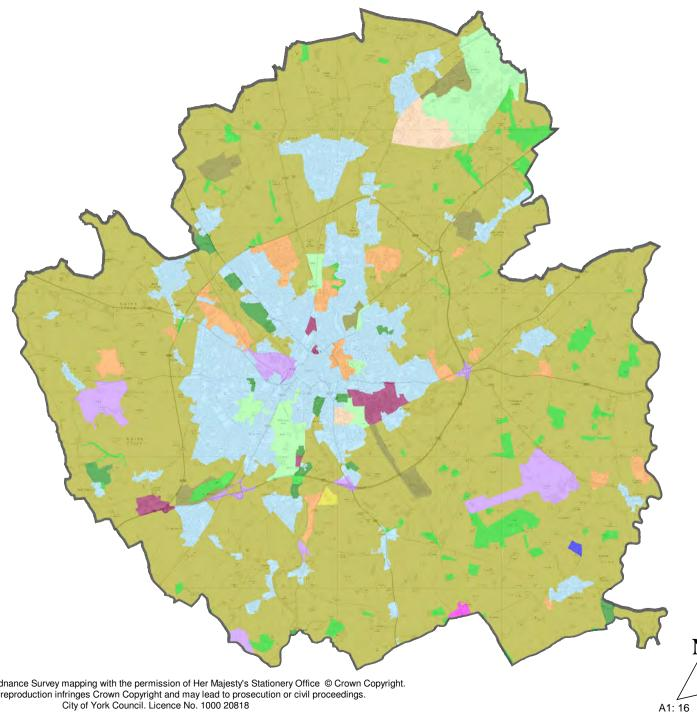
Key Views Fixed with focal point Dynamic with focal point Panorama Panorama with focal point Dynamic panorama Dynamic panorama with focal point Key View reference number Other Views



Historic Land Characterisation - BroadType



- Military
- Institutional
- Industrial
- Commercial
- Communications
- Extractive
- Water
- Designed Landscape
- Recreactional
- Woodland
- **Enclosed Land**
- **Unenclosed Land**

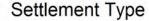


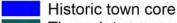
Reproduced from the Ordnance Survey mapping with the permission of Her Majesty's Stationery Office © Crown Copyright.

Unauthorised reproduction infringes Crown Copyright and may lead to prosecution or civil proceedings. City of York Council. Licence No. 1000 20818

Historic Land Characterisation - Settlement, Military, Industrial and Institutional Type

City of York Council. Licence No. 1000 20818





Through terraces

Low rise flats

Planned estate

Detached housing

Linear hamlet

Nucleated hamlet

Linear village

Nucleated village

Green Village

Military Type

Military Accomodation

Commercial Type

Retail

Industrial Type

Food processing

Industrial Estate

Sewerage Treatment Centre

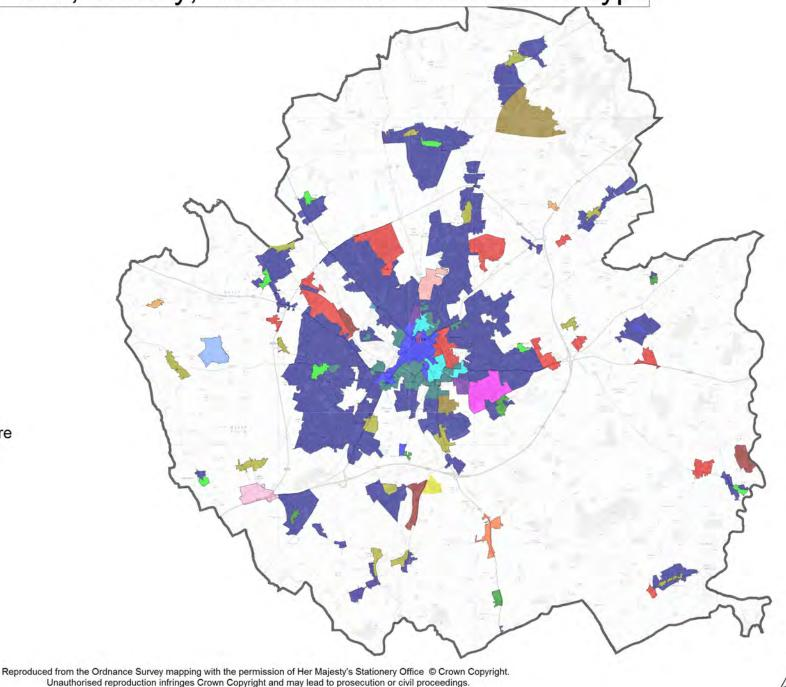
Institutional Type

Religious active

Medical active

University

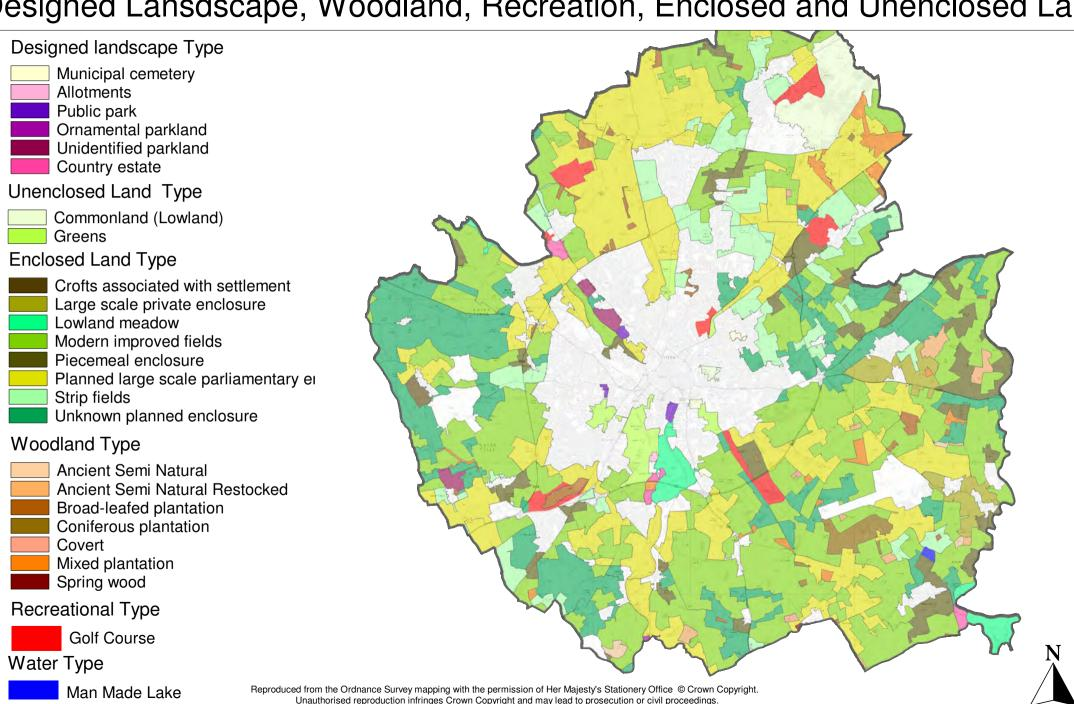
College



A1: 17

Historic Land Characterisation


Designed Lansdscape, Woodland, Recreation, Enclosed and Unenclosed Lanc



City of York Council. Licence No. 1000 20818

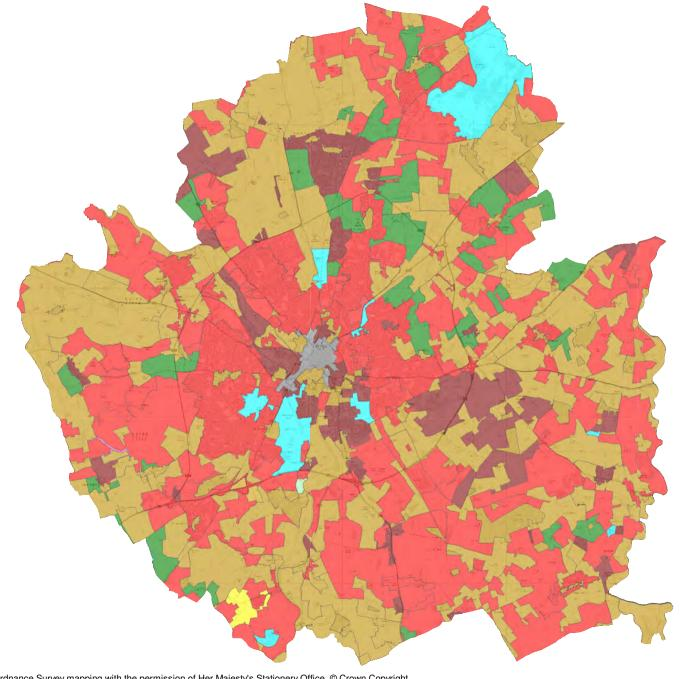
A1: 18

Historic Land Characterisation - Age of Landscape



Modern

Undated



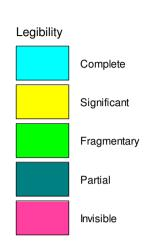
A1: 19

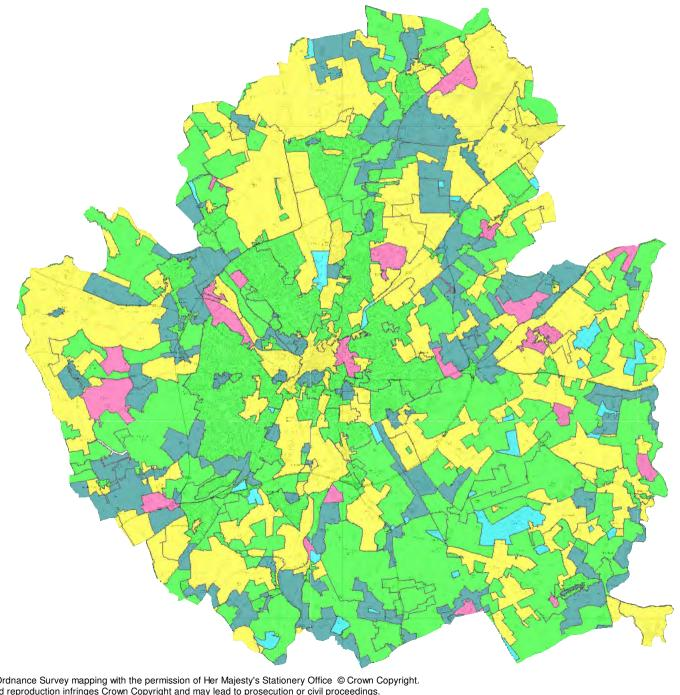
Reproduced from the Ordnance Survey mapping with the permission of Her Majesty's Stationery Office © Crown Copyright.

Unauthorised reproduction infringes Crown Copyright and may lead to prosecution or civil proceedings.

City of York Council. Licence No. 1000 20818

Historic Land Characterisation - Legibility of Historic Landscape





A1: 20

Reproduced from the Ordnance Survey mapping with the permission of Her Majesty's Stationery Office © Crown Copyright.

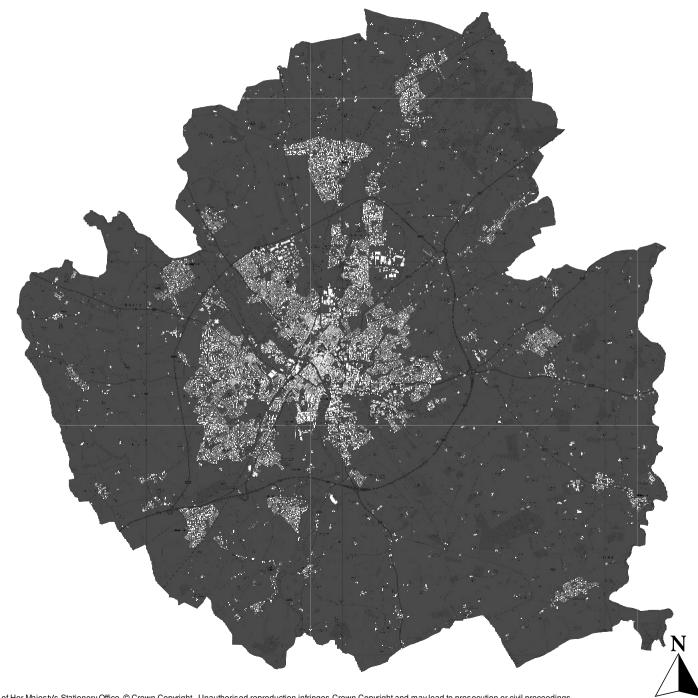
Unauthorised reproduction infringes Crown Copyright and may lead to prosecution or civil proceedings.

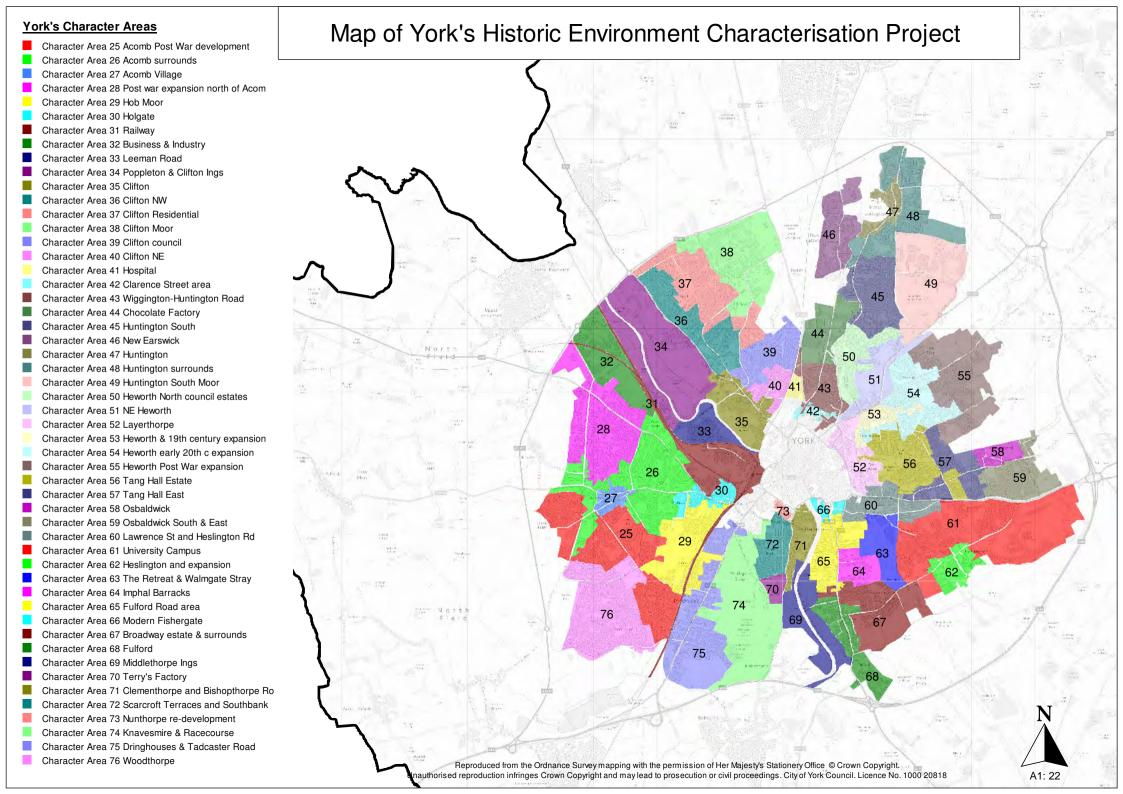
City of York Council. Licence No. 1000 20818

Map of Figure Ground

Legend

Buildings





Map of ECUS Landscape Appraisal

Character Types

Flat Diverse Arable Farmland

Flat Open Arable Farmland

Low Lying Arable Plain

Mixed Fringe Farmland

Race Course Stray

River Derwent Floodplain

River Foss Corridor

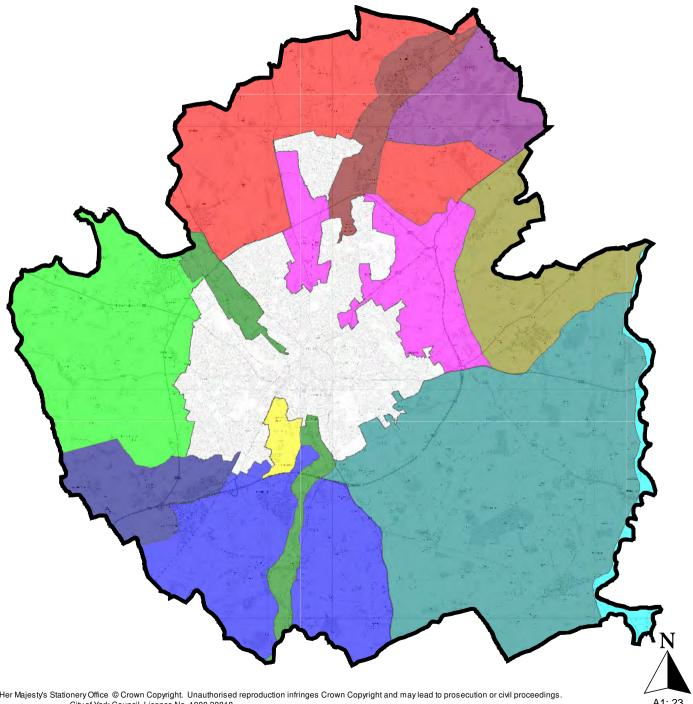
River Ouse Floodplain

Rolling Diverse Arable Farmland

Semi-enclosed Heathland

Undulating Arable Farmland

Wooded Arable Lowland



Reproduced from the Ordnance Survey mapping with the permission of Her Majesty's Stationery Office © Crown Copyright. Unauthorised reproduction infringes Crown Copyright and may lead to prosecution or civil proceedings. City of York Council. Licence No. 1000 20818

Map of Access - Public Rights of Way

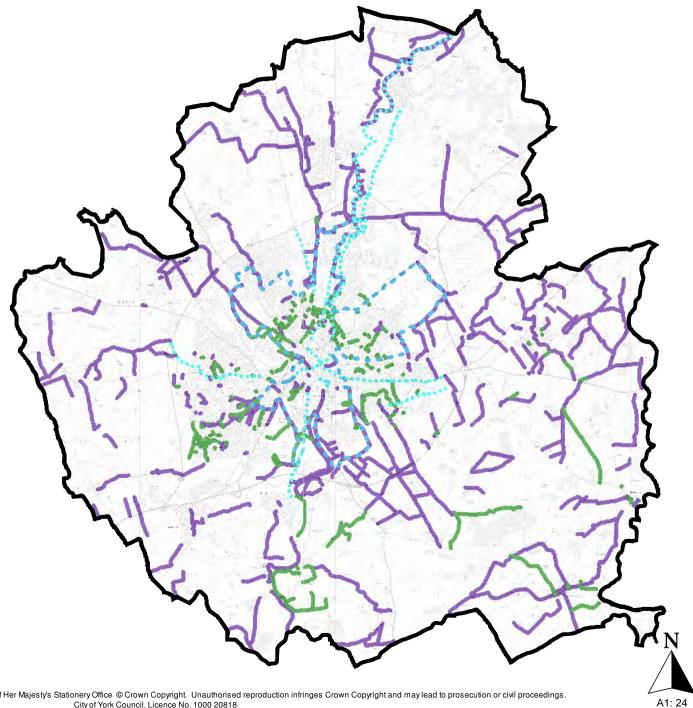
Legend

Pedestrian Cycle Corridors

Millenium Way Public Footpath

PROW Under Investigation 2016

PROW Recorded on Definative Map 2016



Reproduced from the Ordnance Survey mapping with the permission of Her Majesty's Stationery Office © Crown Copyright. Unauthorised reproduction infringes Crown Copyright and may lead to prosecution or civil proceedings. City of York Council. Licence No. 1000 20818