HESLINGTON PARISH NEIGHBOURHOOD PLAN

SUBMISSION VERSION

September 2019

INDEX

1	INTRODUCTION	1
1.1	THE HESLINGTON PARISH NEIGHBOURHOOD PLAN (HPNP)	1
2	PREPARATION OF THE NEIGHBOURHOOD PLAN	2
2.1		2
2.2	HESLINGTON NEIGHBOURHOOD PLAN DEVELOPMENT	2
3	WHAT THE PLAN AIMS TO ACHIEVE	4
3.1	Аімѕ	4
4	HESLINGTON – POLICY EVIDENCE AND DATA	6
4.1	REFERENCE DATA	6
5	STRATEGIC CONTEXT	7
5.1		7
5.2		11
5.3		11
5.4 5.5		11 11
5.6		11
5.7		12
5.8	2	12
5.9		13
5.10	0 Policies Map	15
6	COMMUNITY AND STAKEHOLDER ENGAGEMENT	16
6.1	Survey Questionnaires	16
6.2	•	17
6.3		17
6.4	CONSULTATION RESPONSES TO SURVEY QUESTIONNAIRES	17
6.5	HPNP PRE-SUBMISSION CONSULTATION	17
7	GROWTH STRATEGY	19
7.1	Overview	19
7.2	Delivering Growth	19
8	BUSINESS, EMPLOYMENT AND LOCAL FACILITIES	20

HESLINGTON PARISH NEIGHBOURHOOD PLAN

8.1 PURPOSE	20
8.2 RATIONALE AND EVIDENCE	20
8.3 MAIN STREET, HESLINGTON	22
8.4 YORK SCIENCE PARK	22
8.5 TRAVEL AND TRAFFIC IMPLICATIONS	22
8.6 Use of Local Facilities	23
8.7 CONSULTATION RESPONSES	23
8.8 BUSINESS, EMPLOYMENT AND LOCAL FACILITIES POLICIES	24
POLICY HES: 1 MAIN STREET - CHANGE OF USE	24
POLICY HES: 2 NEW BUSINESS AND EMPLOYMENT DEVELOPMENT	25
9 AGRICULTURE AND RURAL ENTERPRISE	26
9.1 PURPOSE	26
9.2 RATIONALE AND EVIDENCE	26
9.3 AGRICULTURE AND RURAL ENTERPRISE POLICY	28
POLICY HES: 3 AGRICULTURE AND RURAL ENTERPRISE	28
10 URBAN DESIGN AND CHARACTER	29
10.1 PURPOSE	29
10.2 RATIONALE AND EVIDENCE	29
10.3 CHARACTER APPRAISALS	30
10.4 Urban Design Analysis	31
10.5 CONSULTATION RESPONSES	31
10.6 Heritage Assets	32
10.7 PERMEABILITY WITHIN THE VILLAGE	33
10.8 QUALITY OF THE BUILT ENVIRONMENT	33
10.9 COMMUNICATION INFRASTRUCTURE (BROADBAND)	34
10.10 URBAN DESIGN AND CHARACTER POLICIES	35
POLICY HES: 4 SUSTAINABLE DESIGN	35
POLICY HES: 5 CRIME PREVENTION AND REDUCTION	37
POLICY HES: 6 URBAN CHARACTER	38
POLICY HES: 7 CONVERSION OF EXISTING BUILDINGS	39
11 HOUSING	40
11.1 PURPOSE	40
11.2 RATIONALE AND EVIDENCE	40
11.3 HOUSING DEVELOPMENT IN HESLINGTON	41
11.4 CONSULTATION RESPONSES	41
11.5 HOUSING POLICIES	42
POLICY HES: 8 NEW HOUSING	42
POLICY HES: 9 HOUSING MIX AND AFFORDABILITY	43
POLICY HES: 10 HOUSES IN MULTIPLE OCCUPATION	44
POLICY HES: 11 HOUSING AND COMMUNITY FACILITIES	46
POLICY HES: 12 PURPOSE BUILT STUDENT ACCOMMODATION	47

12 LOCAL GREEN SPACE

12.1	Purpose	48
12.2	RATIONALE AND EVIDENCE	48
12.3	LOCAL GREEN SPACES: SITES TO BE DESIGNATED (APPROXIMATE AREAS)	49
12.4	LOCAL GREEN SPACE POLICY	52
POLI	CY HES: 13 LOCAL GREEN SPACES DESIGNATION	52
13	GREEN INFRASTRUCTURE	53
13.1	Purpose	53
13.2	RATIONALE AND EVIDENCE	53
13.3	GREEN INFRASTRUCTURE IN THE YORK DRAFT LOCAL PLAN	54
	GREEN WEDGES AND CORRIDORS	54
13.5		54
13.6		59
13.7		59
13.8		59
	WOODS AND HEDGES, DITCHES AND GRASS FIELD MARGINS	59
	0 EVIDENCE OF THE IMPORTANCE PLACED ON GREEN INFRASTRUCTURE FROM QUESTIONNAIRES	60
-	1 GREEN INFRASTRUCTURE POLICY	61
POLI	CY HES: 14 GREEN INFRASTRUCTURE	61
14	TRANSPORT AND MOVEMENT	62
14.1	Purpose	62
14.2	RATIONALE AND EVIDENCE	62
14.3	TRANSPORT CONNECTIONS	63
14.4	CYC LOCAL TRANSPORT PLAN 2011-2031 (LTP3)	64
14.5	CITY OF YORK LOCAL PLAN ³	66
14.6	TRANSPORT AND MOVEMENT POLICIES	68
POLI	CY HES: 15 SUSTAINABLE TRANSPORT PROVISION	68
POLI	CY HES: 16 VEHICULAR AND PEDESTRIAN TRAFFIC	70
POLI	CY HES: 17 TRAFFIC IN HESLINGTON CONSERVATION AREA	71
Poli	CY HES: 18 PATHS AND OTHER RIGHTS OF WAY	72
15	UNIVERSITY OF YORK	73
15.1	Purpose	73
	RATIONALE AND EVIDENCE	73
	University of York Policy	77
	CY HES: 19 UNIVERSITY OF YORK	77
15.4	UNIVERSITY OF YORK GOOD PRACTICE DEVELOPMENT PRINCIPLES	77
16	COMMUNITY ACTIONS	80
17	GLOSSARY OF TERMS	82
17.1	Acronyms	82

HESLINGTON PARISH NEIGHBOURHOOD PLAN

LIST OF FIGURES

Figure 1	Neighbourhood Plan Boundary	2
Figure 2	Green Belt Boundary Heslington Parish	9
Figure 3	York Draft Local Plan ³ - 2018 Policies / Proposal Map South	. 10
Figure 4	Designated Local Green Spaces	. 51
Figure 5	Green Open Space 'buffer zones' (Landscape Reserved Matters Boundary)	. 55
Figure 6	Significant Green Spaces	. 58
Figure 7	Major Transport Connection Routes through Parish	. 64
Figure 8	York am Average Traffic Speeds 2009/10	. 65
Figure 9	Weekday Journey Movements into York	. 66
Figure 10	University of York Campuses	. 73

1 Introduction

1.1 The Heslington Parish Neighbourhood Plan (HPNP)

- 1.1.1 The Heslington Parish Neighbourhood Plan (HPNP) will form part of the statutory development plan together with the emerging City of York Local Plan¹, hereinafter called the York Draft Local Plan, when adopted. Planning applications must be determined in accordance with the statutory development plan unless material considerations indicate otherwise.
- 1.1.2 The HPNP covers a 20 year period and has been developed against a background of change within the political framework of the City of York Council (CYC) and the emergence of a York Draft Local Plan.
- 1.1.3 Heslington Parish Council will review the HPNP periodically to ensure that it remains up-to-date and that it is effective in shaping development management decisions taken by CYC. The plan will be revised as necessary.
- 1.1.4 The York Draft Local Plan covers the period up to 2032/33 with the exception of the Green Belt boundaries, which will endure up to 2037/38. The York Draft Local Plan sets out how much and where land should be provided to accommodate the new homes and jobs that are needed in York. It should also facilitate new infrastructure to ensure that development is sustainable and protects and enhances the natural and built environment and heritage of York. Once finalised and adopted, the York Draft Local Plan will be used to manage development through the determination of planning applications, making it clear where development is acceptable and to help provide certainty for the local community that the development planned is co-ordinated.

¹ City of York Local Plan was submitted to the Secretary of State for Housing, Communities and Local Government on Friday 25 May 2018 for independent examination.

2 Preparation of the Neighbourhood Plan

2.1 <u>Heslington Neighbourhood Plan Area</u>

2.1.1 The Parish Council approved the development of the HPNP in order to reflect the views of residents and stakeholders in influencing planning matters within the Parish area. The designated area, which follows the Parish boundary, was formally approved on 22 November 2016.

HESLINGTON NEIGHBOURHOOD PLAN DESIGNATED AREA² AGREED BY THE CITY OF YORK COUNCIL 22 NOVEMBER 2016.

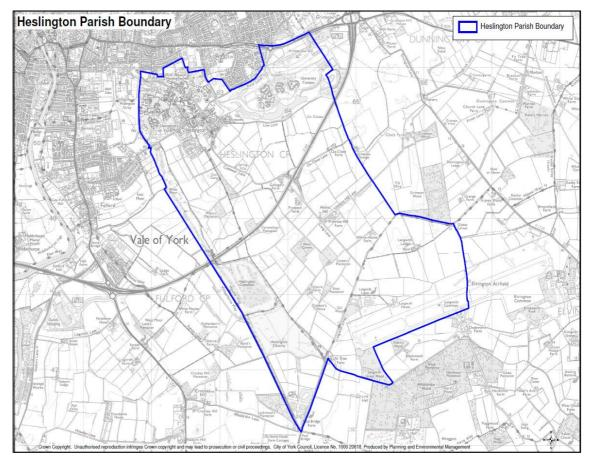


Figure 1 Neighbourhood Plan Boundary

2.2 <u>Heslington Neighbourhood Plan Development</u>

2.2.1 Heslington Parish Council set up a Working Group to be responsible for the development of the HPNP in compliance with the Localism Act 2011. The Neighbourhood Plan Working Group is a sub-committee of the Parish Council with clear terms of reference. The Working Group has worked with professional

² All maps in this Plan are "Based upon the Ordnance Survey mapping with the permission of the Controller of Her Majesty's Stationery Office, Crown Copyright. Unauthorised reproduction infringes Crown copyright and may lead to prosecution or civil proceedings". City of York Council, Licence No. 1000 20818. Prepared by Strategic Planning Team, 2018.

consultants specialising in this field and with assistance from CYC Planning Department.

2.2.2 All Neighbourhood Plans must have regard to national policies. The National Planning Policy Framework (NPPF) 2019, paragraph 29 states "Neighbourhood planning gives communities the power to develop a shared vision for their area. Neighbourhood plans can shape, direct and help to deliver sustainable development, by influencing local planning decisions as part of the statutory development plan."

(NOTE: Neighbourhood plans must be in general conformity with the strategic policies contained in any development plan that covers their area.)

- 2.2.3 The work has been part-funded through a series of grants from *Groundwork UK/Locality* (an organisation responsible for overseeing the allocation of funding for the development of Neighbourhood Plans) and CYC.
- 2.2.4 The HPNP was developed in consultation with village residents, local organisations, local businesses and landowners and the University of York. It is based on extensive research and engagement with the local community. Progress of the work was reported to the Parish Council at their monthly meetings. Details of meeting minutes, consultation questionnaires and supporting documents are available on the Heslington website: https://www.heslington.org.uk/neighbourhood-plan/.
- 2.2.5 Residents and other stakeholders were kept up-to-date with progress on the Plan development via monthly minutes of Parish Council meetings, a quarterly Heslington newsletter, the Heslington website and the village notice board.
- 2.2.6 Strategic Environmental Assessment (SEA) and Habitat Regulation Assessment (HRA) Screening Reports were completed and updated following the Pre-Submission Consultation. The Environment Agency, Natural England and Historic England agree with the conclusions, which have been reached at this stage of the process, that there are not likely to be significant (adverse) effects as a result of the plan. CYC concur with this conclusion.

3 What the Plan Aims to Achieve

- 3.1 <u>Aims</u>
 - 3.1.1 The aim of the Plan is to influence change in Heslington Parish, not to prevent it. By working with residents, the University of York and other local stakeholders, future developments will be welcomed but need to be sympathetic and protect the historic character and rural environment of the area.
 - 3.1.2 The Neighbourhood Plan sets out a clear direction for the Parish that has been developed and agreed by the people and businesses in the area. The most important aims are set out below:
 - Strengthen the historic character, rural setting and core village identity
 - Support new development of appropriate housing, without compromising the unique qualities of the built and natural environment
 - Protect the rural, open character and green spaces of the Parish from inappropriate development
 - Support those types of businesses and employment developments that meet the needs of the community whilst retaining the essential nature of Heslington village and its surroundings
 - Improve the choice and sustainability of traffic flows (motor vehicle, cycle and pedestrian) to enhance the quality of life for those who live, work, study or do business in the Parish
 - Support and enhance the sense of community by improvements in infrastructure and facilities
 - Foster effective and positive working relationships with all local stakeholders to achieve a balance between the unique identity of Heslington as a rural village, the proximity of a thriving university and opportunities for growth

Summary of Policies

POLICY AREA	Purpose
Business, Employment and Local Facilities	To promote employment opportunities in Heslington that help to create sustainable life-work balance. To maintain and enable a balanced range of local community facilities to meet local need.
Agriculture and Rural Enterprise	To support the viability of the working farms in Heslington Parish as thriving businesses, whilst making a positive contribution to the Parish's green infrastructure.
Urban Design and Character	To ensure that development proposals incorporate sustainable design and complement the distinctive character of Heslington.
Housing	To ensure that new housing development is sustainable and meets local need.

Designations: Local Green Spaces	To ensure that that local Green Space is valued and protected.
Green Infrastructure	To protect and enhance Heslington's green environment for current and future generations.
Transport and Movement	To ensure that development proposals are supported by a balanced mix of sustainable transport options and do not have an adverse impact on traffic safety and congestion.
University of York	To enable the ongoing sustainable development of the University of York as a major educational, cultural, social and economic asset.
	To support exceptional design and environmental quality, creating an environment with a distinctive sense of place, helping to attract students nationally and internationally.
	To reconcile the development of the campuses with protection of the character, setting and amenities of Heslington village.
Community Actions	To complement Plan policies and address matters not covered within land-use planning.

4 Heslington – Policy Evidence and Data

4.1 <u>Reference Data</u>

- 4.1.1 This section provides a reference for anyone using the Plan. It forms a basis for policies. Evidence and data to support this Plan have been taken from a number of sources:
 - Data from and reference to the York Draft Local Plan³
 - Technical data from CYC and the University of York
 - Census data 2011
- 4.1.2 Heslington Village Design Statement (VDS)⁴ was produced, following extensive consultation, and adopted as Supplementary Planning Guidance in 2004. The HPNP incorporates appropriate elements of the VDS in its evidence base and in its policies. Thus, the HPNP will supersede the VDS and gives statutory force to its principles.
- 4.1.3 In addition, information was gained through surveys⁵ with:
 - Local residents
 - University staff, undergraduate and post graduate students
 - Local businesses, community groups, landowners and other stakeholders
- 4.1.4 Evidence can be both quantitative (facts and figures such as census data) as well as qualitative (opinions given in consultation responses, input from local organisations and voluntary groups e.g. Heslington Village Trust and where relevant, organisations and bodies responsible for protecting the historic and natural environments) and is used to support the development of the policies in the HPNP.

³ Source: City of York Local Plan - Publication Draft (Regulation 19 Consultation February 2018)

⁴ https://www.york.gov.uk/downloads/file/3239/heslington_village_design_statement

⁵ Details of the questionnaires and analyses of the responses can be found at: https://www.heslington.org.uk/neighbourhood-plan/np-questionnaire-analyses/

5 Strategic Context

5.1 Planning Context

Heslington Parish is located approximately 2 miles to the south east of the historic city of York. York Minster is visible from parts of the Parish. The core of the village is a significant Conservation Area with its important listed buildings and many green spaces.

5.1.1 City of York Local Plan³

There is no adopted Local Plan for the City of York, although work continues with the York Draft Local Plan.

The proposed housing supply in the York Draft Local Plan will provide the required flexibility in order to demonstrate that the Local Plan can respond to unforeseen circumstances over the duration of the Local Plan period. It will also create a Green Belt boundary for York which will endure beyond the end of the Plan period meeting longer term development needs.

It is acknowledged that there is a shortage of affordable housing in York. Large parts of affordable housing need are either existing households (who do not generate need for additional dwellings overall) or newly forming households (who are already included within the demographic modelling).

CYC Strategic Housing Market Assessment⁶ (2016 and Addendum 2017) has updated the demographic baseline for York, based on the July 2016 household projections, giving an Objectively Assessed Housing Need (OAN) of 867 new dwellings per annum for the plan period to 2032/33. This includes any shortfall in housing provision against this need from the period 2012 to 2017 and for the post-Plan period to 2037/38.

The CYC Objective Assessment of Housing Need⁷ has been further updated by consultants GL Hearn in January 2019. Based on this analysis the OAN in York results in a need for 790 dwellings per annum, which would be sufficient to respond to market signals including affordability adjustments, as well as making a significant contribution to affordable housing needs. CYC consider this endorses the robustness of submitted housing plans in the York Draft Local Plan.

Policies for what proportion of homes should be affordable need to take account of evidence both of housing need and the viability of residential development.

⁶ https://www.york.gov.uk/downloads/file/11251/strategic_housing_market_assessment_shma_2016 https://www.york.gov.uk/downloads/file/14277/strategic_housing_market_assessment_update_2017

⁷ https://democracy.york.gov.uk/documents/s130692/Annex%20A%20-%20GL%20Hearne%20Housing%20Need%20Update%202019.pdf

5.1.2 NPPF reference

References were made throughout the Pre-Submission version to NPPF 2012 to add useful context. In February 2019 an updated NPPF was released by government. In line with CYC guidance, the Submission version of the plan is written to reference NPPF 2019.

5.1.3 Green Belt

From York Draft Local Plan³ [Ref: para. 1.49 and 1.50]

"CYC covers approximately 27,200 ha. Of this, around 4,500 ha are built-up area, with the remainder being open countryside".

"The majority of land outside the built-up areas of York has been identified as Green Belt within the York Draft Local Plan since the 1950s, with the principle of York's Green Belt being established through a number of plans including the North Yorkshire County Structure Plan (1995-2006) and the Yorkshire and Humber Plan: Regional Spatial Strategy to 2026 (2008). The overall purpose of York's Green Belt is to preserve the setting and special character of York."

"While the Regional Strategy for Yorkshire and Humber Spatial Strategy (2008)(RSS) has otherwise been revoked when the Regional Strategy for Yorkshire and Humber (Partial Revocation) Order (2013) came into force, its York Green Belt policies were saved..."

"It is therefore the role of the York Draft Local Plan to define what land is in the Green Belt and in doing so establish formal detailed Green Belt boundaries."

Heslington Parish (including the village but excluding parts of Campus East and Campus West) is within the general extent of the Green Belt. This status has been vital in ensuring that the village and its surroundings maintain their unique rural feel, despite proximity to York and the University. For the purposes of this document the Green Belt is defined as set out in the otherwise revoked RSS and the Fourth Set of Changes to the Development Control Local Plan (2005) until such time as the emerging Draft Local Plan is adopted. See Figure 2 below.

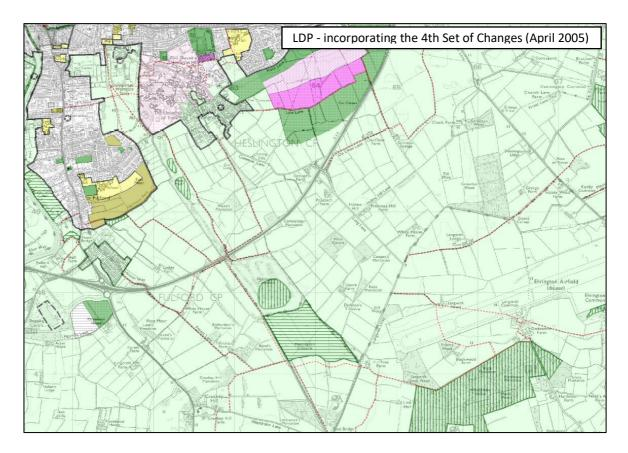



Figure 2 Green Belt Boundary Heslington Parish As set out in 4th Set of Changes to Local Development Plan (2005)





5.1.4 York Draft Local Plan³ preferred [Spatial Strategy] options

From the York Draft Local Plan [Ref: para. 3.13]

"The Plan seeks to identify sufficient land to accommodate York's development needs across the plan period, 2012-2033. In addition, the Plan provides further development land to 2038 (including allowing for some flexibility in delivery) and establishes a Green Belt boundary enduring for at least 20 years."

The HPNP welcomes this clear position on Green Belt and the protection it gives to the historic setting and character of the village of Heslington and the wider Parish area.

5.1.5 York Draft Local Plan strategic development site allocations

In the York Draft Local Plan, Heslington Parish will be delivering substantial growth for the city on three major sites together with a new open space:

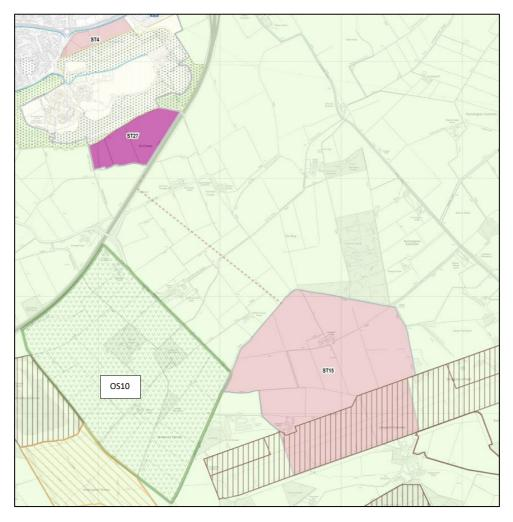


Figure 3 York Draft Local Plan³ - 2018 Policies / Proposal Map South

- **OS10** New open space (193 ha) is identified on land to the south of the A64 in association with ST15.
- **ST4** Land adjacent to Hull Road will deliver approximately 211 dwellings at this urban extension development site (7.5 ha).
- **ST15** The development of Land West of Elvington Lane proposes approximately 3,339 dwellings, at this new 'garden village' site (159 ha).
- **ST27** University of York proposed expansion will provide B1b employment floorspace for knowledge based businesses including research-led science park uses and other higher education and related uses (21.5ha).

5.2 Heslington Village Location within the City of York

- 5.2.1 Heslington village is now unique amongst York's immediately peripheral settlements. Given the proximity of the University, Heslington has retained its 'village' identity and rural charm because it has largely maintained its visual and physical setting, sense of community and shared green spaces. The village has avoided being submerged by suburban high-volume house building. Continuation of farming on the land in and around the village is fundamental to its identity. Importantly, the village also provides an attractive environment for the University of York.
- 5.2.2 The village has 32 listed buildings and structures⁸ and many green spaces e.g. Church Field and the open areas alongside Boss Lane. There are public rights of way through both the Campus East and Campus West of the University.

5.3 Landscape Setting

- 5.3.1 The Parish of Heslington outside the University is largely farmland. It is part of the Vale of York with a major trunk road (A64) bisecting the area east to west. The Tillmire Site of Special Scientific Interest (SSSI) and The Outgang common land are of particular importance.
- 5.3.2 Virtually the whole Parish, excluding parts of the University, is recognised as within the extent of the Green Belt by local planning authorities.
- 5.3.3 There are two Ancient Monuments in the Parish.
- 5.3.4 The agricultural land is predominantly Grade 2.
- 5.3.5 There is risk of flooding in the Parish, with small portions of Zone 3b particularly to the south and east of the village, some Zone 3a, particularly to the south of the A64 and a larger Zone 2 risk surrounding these two areas.⁹
- 5.3.6 CYC has adopted the concept of green wedges which bring the countryside into the city. Village open spaces connect to the area of common land known as Walmgate Stray to form one of these important green wedges.

5.4 <u>History and Character</u>

Heslington has been a settlement since before the Domesday Book. The village now, with its layout of streets, lanes, footpaths and surrounding paddocks, reflects its slow growth over the ensuing centuries and by the end of the C19 the pattern of urban form that we see today was established. Architecturally, the village buildings show a remarkable consistency of form, materials and details giving the village a cohesiveness, identity and sense of place.

- 5.5 Plan Demographics
 - 5.5.1 The University of York has just over 20,000 students and staff; about 4,100¹⁰ of these students are short-term residents of the Parish and live in halls of residence in the Parish. There are some 2,000 direct employees in York Science Park

⁸ Source: Historic England

⁹ https://flood-map-for-planning.service.gov.uk/confirm-

location?easting=462634&northing=450249&placeOrPostcode=YO10%205DT

¹⁰ Based on last UK census. There are currently more halls of residence and a larger student population.

(hereafter referred to as "the Science Park"). There are about 700 residents in the village and surrounding farms and businesses.

Policies have been developed to reflect the needs of all who live, work or do business in the area and included joint meetings between the University and the HPNP Working Group.

5.6 The University of York

- 5.6.1 The University of York, founded in 1963, is consistently in the top 20 ranking universities nationally for teaching quality and research. A member of the Russell Group¹¹ of UK universities, it plays a significant role in the economic and cultural life of the city and the region, contributing some £240m annually to the York economy, and generating around 2,780 direct University jobs and 3,700 indirect jobs)³. (The latest figures from the University of York detailed in response to the Pre-Submission Consultation are 4,200 and 6,600).
- 5.6.2 It occupies a 197 ha parkland site on the south eastern edge of York, entirely within Heslington Parish. Expansion beyond the boundaries of the original Campus West to form Campus East, at 116 ha, was approved in 2007 by the Secretary of State (and subsequently amended in March 2016 (15/02923/OUT).
- 5.7 York Science Park

The Science Park provides high specification, managed business accommodation to over 150 companies largely in the science and technology sectors. This 8.5 ha park with its close links to the University of York plays a pivotal role in the technology transfer and business development for York's knowledge, bioscience and IT enterprises. It is managed by York Science Park Ltd (YSPL).

5.8 <u>Wider Socio-economic and Environmental Context³</u>

- 5.8.1 York falls within two socio-economic areas: the Leeds City Region and the York Sub Area. These areas are overlapping but self-contained functional areas that were originally defined in the now partially revoked Yorkshire and Humber Regional Spatial Strategy.
- 5.8.2 York's wealth of historic attractions provides the cornerstone of the city's visitor economy. The city grew as a major centre for the wool industry, and during the C19 its growth was based around the city becoming a hub within the national rail network as well as a centre for manufacturing and confectionary. In more recent times, the city's economy has moved towards being based on service industries including both tourism and knowledge-based industries. The city has a number of key sectoral strengths. These include: the healthcare and bioscience sectors, rail, environmental and bio-renewable technologies, IT and digital companies, creative industries and financial and professional services. There is significant employment in chocolate manufacture and the railways. York is the base for two of the largest building companies in the UK. Higher and further education institutions in the city (including the University of York) play an important role both in terms of being

¹¹ The Russell Group represents 24 leading UK universities which are committed to maintaining the very best research, an outstanding teaching and learning experience and unrivalled links with business and the public sector

major employers in their own right, supporting over 8,000 jobs and providing a skilled labour pool of graduates to serve the city's science, technology and professional services industries.

- 5.8.3 The City of York compares well against similar sized European cities, with its highly skilled workforce, although it is not as productive per capita. In summary:
 - Supports nearly 116,000 jobs (NOMIS, 2016)
 - Contributes £4bn of value to the national economy
 - Attracts 7 million visitors per year
 - Ranks highly in various competitiveness indices for example 20th out of the UK's largest 64 cities based on indicators in the Huggins UK competitiveness Index (2016)
 - Employs 31% of people in the public sector (above average) (Centre for Cities 2015)
 - Has a lower than average enterprise and productivity, which is 86% of the national average
- 5.8.4 The Oxford Economics' Forecast (OEF) 2014-2031 shows that over the period to 2031 employment will grow by over 10,500 and will add £2.3bn to Gross Value Added. This means the York economy will be 50% bigger by 2031.
- 5.8.5 The York Economic Strategy 2016-20 (2016) sets out the vision for York to be 'A great place to live, work, study, visit & do business'.
- 5.8.6 Key long term targets include: to have wages above the national average by 2025, business space and housing requirements to be fully met, priority high value sector growth and employment rate, skills plus connectivity advantages maintained.

5.9 <u>Socio-Economic Characteristics</u>

5.9.1 Population characteristics

The presence of the University of York in the Parish gives a population with a high proportion of young people and transient residents. Of the 4,800 people who live in the Parish about 4,100 are students. A good proportion of these are here for 3 years for 3 academic terms each year. Similarly, the working population is dominated by the University and the Science Park.

Key statistics¹²:

There were 4,792 people living in Heslington aged 16 and over; most of these were students. The non-student population was approximately 700. Heslington had 480 households.

150 households were 'One Person'. In 65 of these households the person was aged over 65. 146 households had children. 26 households were occupied by students.

The two largest ethnic groups were White 74.1% (3,551) and Asian 19.7% (944), the latter group reflecting the University of York student body.

¹² Source: Heslington Ward Profile supplied by CYC in 2017 based on 2011 census

5.9.2 Employment

Key statistics¹²:

Based on Census 2011 Parish data for those aged 16 to 74:

9.5% (431) were employed in part-time, full-time or self-employed work. 0.4% (20) were unemployed and 1.5% (67) economically inactive (i.e. not actively seeking work). 2.5% (113) were retired. When excluding those registered as students from the total data the percentage of people retired increased to 17.9% and was line with York as a whole at 16.3%.

5.9.3 Land use

The predominant uses in the Parish are agriculture, education, the Science Park and residential housing. Most of the land outside the village and the University is dedicated to farming.

5.9.4 Housing

The housing stock is an eclectic mix of small C18 and C19 houses, which dominate Main Street, with some larger buildings of the same centuries: Little Hall, the Manor House and a working farmhouse. The imposing C16 century Heslington Hall is occupied by the University. There are two sets of almshouses: Hesketh Almshouses and the cottages at the south end of Main Street. In the middle of the village, Heslington Court is a sheltered housing facility run by the Joseph Rowntree Housing Trust. Post-war developments have added to the housing stock.

5.9.5 Transport routes and links

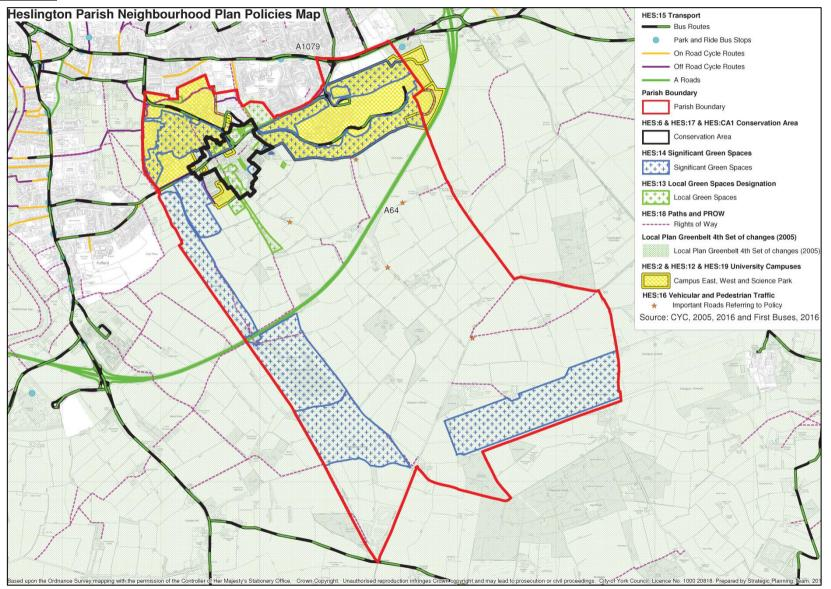
Heslington is well served with buses as a result of the University presence. During term time buses from the village are typically better than 10 minute frequency into the city centre during the day. These give access to a substantial public transport infrastructure in the centre of York and the railway station. As York is a significant hub for rail traffic, there are excellent links to the rest of the UK by train. There are also good bus links to local areas (Leeds and the east coast) and other parts of the UK.

The A64 to the south of York provides an excellent link west to the A1 and the motorway network. To the east it provides access to the coast. York is within reach of the North York Moors National Park, the Yorkshire Dales and the Yorkshire Wolds.

Public transport access into the village from the outlying areas is limited. This promotes an increase in car journeys to the village.

5.9.6 Communications infrastructure (Broadband)

The village is well served with telephone and high speed broadband. Recent addition of a fibre network gives access to even higher speeds. However, in the outlying areas of the Parish broadband access is very poor. 5.10 Policies Map



6 Community and Stakeholder Engagement

6.1 Survey Questionnaires

In February 2017, as part of the continuing process of community and stakeholder engagement, questionnaires were sent to five groups:

Printed copies (hand-delivered)

- Residents
- Businesses, landowners and other stakeholders

On-line through the University of York (UoY)

- Undergraduate students
- Postgraduate students
- University staff

All five groups were asked broadly the same series of 'core' questions, but with modifications appropriate to their involvement in the Parish. Further details of the questionnaires and analysis of the responses can be found at:

https://www.heslington.org.uk/neighbourhood-plan/np-questionnaire-analyses/

6.1.1 Residents

A single copy of the paper version of the questionnaire was delivered to every household in the Parish (486 questionnaires). A notice about the survey and the questionnaire were also available on-line via the Heslington website. Notices about the Neighbourhood Plan, the purpose of the questionnaire and how to respond were posted on the Parish notice board.

88 questionnaires were returned, a response rate of 18.1% of eligible households.

There were two kinds of questions – quantitative ('box-ticking'), and qualitative (requiring an 'open', verbal answer).

6.1.2 Businesses, landowners and other organisations

A single copy of the paper version of the questionnaire was delivered to all businesses, landowners and other organisations in the Parish (180 questionnaires). Every effort was made to contact all eligible businesses and landowners based on information provided by CYC, the University of York and the Science Park. A stamped addressed envelope was provided for responses.

39 questionnaires were returned, an overall response rate of 21.7%. Response rates for specific segments of the community were as follows:

	Questionnaires		
	distributed	Returned	% Return
Science Park/Businesses	153	27	(17.6%)
Working farms	7	2	(28.6%)
Landowners/farmers	5	3	(60.0%)
Other village and Parish	14	7	(50.0%)

- 6.1.3 The responses to both Resident and Science Park/Business survey questionnaires were analysed by a retired natural scientist with additional input from a retired data-analyst.
- 6.2 Liaison with University of York

As already indicated, Heslington is unusual (possibly even unique) in hosting a worldclass university on two main sites (Campus East and Campus West) within what is still a predominantly rural Parish. Accordingly, a joint Neighbourhood Plan working subgroup was established with the University.

6.3 University Undergraduates, Postgraduates and Staff

An electronic version of the questionnaire using Google Forms was circulated by the University of York to all undergraduates (approx. 12,500), postgraduates (approx. 4,500) and staff (approx. 3,500) using the internal e-mail system and staff newsletter, irrespective of whether they lived in the Parish or outside it, making clear that their responses should refer only to their activities (i.e. work, leisure and using facilities) within the Parish and not the wider City of York.

Responses were analysed automatically using spread sheets.

	Response rates
Undergraduates	278 (2.2%)
Postgraduates	99 (2.2%)
Staff	238 (6.8%)

6.4 Consultation Responses to Survey Questionnaires

Common response themes referring to facilities, the advantages and disadvantages of having a university close by, transport, housing and the green and built environment were carefully analysed and collated. This provided important and substantial input to the policy development.

- 6.5 HPNP Pre-Submission Consultation
 - 6.5.1 In January 2019 a Draft Plan consultation letter and a Draft Plan summary booklet were delivered to every household, all businesses were contacted by letter and all statutory consultees and landowners/agents contacted by email/letter. Hard copies of the full Plan were made available locally. All appropriate documents were made available on the Heslington website. www.heslington.org.uk/neighbourhood-plan/
 - 6.5.2 In January 2019 all University of York students and staff received an electronic communication giving details of the Draft Plan for consultation and with information on how to view the Plan in full or where hard copies of the Plan were available.
 - 6.5.3 A 'drop-in' meeting was held in the Heslington Village Meeting Room on 11 February 2019 to provide residents with the opportunity to ask questions and express their views. Thirty residents attended over the course of the day.
 - 6.5.4 Pre-Submission Consultation on the Plan took place from 29 January to 14 March 2019, inviting responses electronically (via a dedicated <u>heslingtonpcnplan@outlook.com</u> email address) or in paper form (by post to the

Parish Clark, or in a dedicated mailbox at a business on Main Street). Following the consultation all responses were analysed in detail and revisions made to the Plan.

The response rates to the consultations were:

Residents	153 ¹³
Business, Landowners, Other stakeholders/consultees	13
Undergraduates/University Staff	13

- 6.5.5 In addition to the above consultation steps, residents and other stakeholders were regularly kept up-to-date with the HPNP development via monthly minutes of Parish Council meetings, a quarterly Heslington newsletter, Heslington website and via the village notice board.
- 6.5.6 Throughout the process, the HPNP has been developed in consultation with CYC and in parallel with the emerging City of York Local Plan and has been informed by the evidence and strategies contained in that emerging Local Plan.
- 6.5.7 A full summary and analysis of all consultation and engagement work with the community can be found in the HPNP Consultation Statement and associated appendices.

¹³ Includes 107 responses to an independently prepared and distributed flyer by a local resident (highlighting the importance of Heslington's local green spaces).

7 Growth Strategy

7.1 <u>Overview</u>

This strategy is based on enabling growth, including the York Draft Local Plan proposed strategic development sites, to accommodate the wider growth required in York, together with consideration of environmental constraints.

7.2 <u>Delivering Growth</u>

The York Draft Local Plan³ proposes strategic development site allocations in Heslington, catering not just for the needs of Heslington Parish, but also the wider city. This includes allocation for approximately 3,550 houses, providing the housing growth.

(See York Draft Local Plan strategic development site allocations, paragraph 5.1.5).

Within the Neighbourhood Plan most of the economic growth will come from the University of York, the Science Park and businesses within strategic site allocation ST15 (See paragraph 5.1.5).

The HPNP aims to deliver sustainable development by the following means:

- Recognising the strategic site allocations being made by the York Draft Local Plan and including policies to ensure that such housing is well designed and served by adequate infrastructure
- Recognising the development of the University of York campuses
- Conserving the historic character of Heslington village
- Enabling and maintaining a balanced mix of uses, including a range of community facilities
- Protecting and enhancing the environment and green spaces through Local Green Space designations and policies
- 7.2.1 In addition, the HPNP works within the spatial framework created by different environmental constraints, including:
 - Designated natural sites and built heritage
 - National Green Belt boundaries
 - Green open space 'buffer zones' around the village to protect the landscape and maintain separation from the University of York
 - 'Green wedges' which comprise the open areas around, and between, parts of settlements and prevent the coalescence of adjacent places.

8 Business, Employment and Local Facilities

8.1 Purpose

To promote employment opportunities in Heslington that help to create sustainable life-work balance.

To maintain and enable a balanced range of local community facilities to meet local need.

8.2 Rationale and Evidence

8.2.1 Paragraph 80 of the NPPF (2019) states:

"Planning policies and decisions should help create the conditions in which businesses can invest, expand and adapt. Significant weight should be placed on the need to support economic growth and productivity, taking into account both local business needs and wider opportunities for development."

8.2.2 Paragraph 92 NPPF (2019) states:

"To provide the social, recreational and cultural facilities and services the community needs, planning policies and decisions should:

- a) plan positively for the provision and use of shared spaces, community facilities (such as local shops, meeting places, sports venues, open space, cultural buildings, public houses and places of worship) and other local services to enhance the sustainability of communities and residential environments;
- b) take into account and support the delivery of local strategies to improve health, social and cultural well-being for all sections of the community;
- c) guard against the unnecessary loss of valued facilities and services, particularly where this would reduce the community's ability to meet its day-to-day needs
- d) ensure that established shops, facilities and services are able to develop and modernise, and are retained for the benefit of the community; and
- e) ensure an integrated approach to considering the location of housing, economic uses and community facilities and services."
- 8.2.3 The York Draft Local Plan³ states:

Create a Prosperous City for All

"The Local Plan will enable York to realise its economic growth ambitions as set out within the York Economic Strategy (2016), contributing to a vibrant economy."

[Ref: paragraph 2.1]

"In more recent times, the city's economy has moved towards being based on a service industry including both tourism as well as knowledge-based industries. The city has a number of key sector strengths. These include: the healthcare and bioscience sectors, rail, environmental and bio-renewable technologies, IT and digital companies, creative industries and financial and professional services." [Ref: paragraph 1.32]

- 8.2.4 The University of York, including the Science Park, is at the forefront of this area of increased jobs.
- 8.2.5 The spread of businesses and employment within the Parish of Heslington is extremely diverse:

- The University is the major employer supporting 2,780 direct University jobs and 3,700 indirect jobs³
- Within the University campuses there are a number of cafes, restaurants and shops, businesses and a health centre serving local University personnel and Heslington residents
- The Science Park occupies a site within Campus West. This provides purpose- built, high-specification, fully-serviced office, laboratory and meeting space to cutting-edge businesses in dynamic industry sectors including creative and digital media, technology, and biotechnology. Major buildings include the Innovation Centre, the Bio Centre, the IT centre and Enterprise House. Much of this is incubator space with companies staying on average for about 4 years before moving to more permanent sites elsewhere in the city. Companies on the Science Park gain access to cutting edge research facilities at the University, including a comprehensive suite of bioscience laboratories, the UK's premier Plasma Research Centre and a Nanocentre hosting one of the world's most powerful microscopes. On average there are around 150 businesses employing over 2,000 staff
- In addition to the offices managed by York Science Park Limited (YSPL) there are 6 further blocks of offices owned by the University of York and others. These are occupied by 14 longer-term tenants and include some University usages
- *The Catalyst* building is situated on Campus East. This modern site can house up to 48 units aimed at creative, IT and digital sector development and is managed by YSPL
- In Heslington Main Street [South] there are a Post Office, two banks, two pubs (with one listed as an Asset of Community Value), a local shop, the Village Meeting Room and a residential letting agency. The University also occupies buildings on Main Street
- 8.2.6 Other activities and facilities around the village include:
 - Heslington Church (St Paul's) Local Ecumenical Partnership (LEP) and community meeting rooms
 - More House, Catholic Chaplaincy
 - Lord Deramore's Primary School, with a new school building for 200 children
 - Heslington pre-school group and 'out-of-school' club
 - Heslington Scout group and Brownies group
 - The Holmefield Centre (a communal meeting room and facilities)
 - Heslington Sportsfield at The Outgang hosting cricket and football teams, its own clubhouse and an area with children's play equipment
 - Fulford Golf Course employing about 20 staff
 - Rural based businesses include:
 - One working farm in the village
 - Nine working farms to the south of the village
 - A horse livery business
 - Two fishing lake enterprises
 - A holiday caravan enterprise
 - o Leisure activities using Elvington airfield runway

8.3 Main Street, Heslington

- 8.3.1 Main Street¹⁴ is the core of the Village Conservation Area, running from the Heslington Hall roundabout to its junction with Low Lane and Common Lane. As well as residential properties it is also where many of the important facilities are located. The shops and businesses all rely on students and staff at the University and from the Science Park for a steady stream of trade and this ensures that Heslington residents get the continuing benefit of these businesses, which could not easily be supported solely by the local resident population.
- 8.3.2 Main Street has been described as having two quite different characters. During the day, particularly during university term time, it is a busy, often very busy road, filled with pedestrians, cyclists, and cars, vans and lorries (competing for parking places and often parked on double-yellow lines), all making use of its facilities. In the evening and at night it reverts to being a quiet rural village street.
- 8.3.3 The Neighbourhood Plan seeks to reconcile a sensible balance between the competing demands of village streets designated as part of a Conservation Area and those facilities required by a thriving, international community of university staff, students and residents.

8.4 York Science Park

This area of high employment is extremely important to York as a driver of growth with its position alongside the University of York. However, there are few opportunities for expansion on its current site and future growth in professional, scientific and technical activities may have to be directed to the Campus East. The survey of businesses showed:

- 41.0% are considering expanding over the next 5 years
- 33.3% are currently recruiting
- 39.2% of their workforce travel to work by car
- 28.2% could use more parking space

Twelve businesses (60% of those responding to the question) commented that increased traffic and congestion in the village could be a problem for their business:

- 25.0% chose Heslington because of location including facilities and transport links
- 21.1% chose Heslington because of involvement with and access to the University
- 9.6% chose Heslington for the quality of the environment/ beauty of the area

Thus, Heslington Parish and village, the Science Park and the University of York are inter-dependent and the importance of balance is clear.

8.5 <u>Travel and Traffic Implications</u>

The University of York Transport Survey 2017 records a notable increase in Universityrelated traffic during peak hours at the Grimston Bar roundabout and the Green Dykes

¹⁴ Main Street has two parts. The stretch that runs north-south through the village, and where most of the village facilities are located, is usually simply referred to as Main Street, but occasionally as Main Street [South], a convention adopted in the HPNP. At Heslington Hall, Main Street turns west towards Fulford and runs as far as Holmefield Lane where the road becomes Heslington Lane.

Lane/Melrosegate junction with the Hull Road. This, when added to the traffic to and from the Science Park presents an ongoing problem. The threat from too much road traffic arising from expansion is clear and so any development must include measures to control or reduce traffic.

8.6 Use of Local Facilities

The questionnaires circulated to Residents, Undergraduates, Postgraduates and University Staff explicitly asked about their use of facilities. The number of respondents using each type of facility in Heslington, *excluding* facilities on Campus East and Campus West are summarised in the table below.

Facility	Residents	Under- and Post-graduate students	Staff
Post Office	85	243	207
Banks	73	199	168
Local shop	72	293	202
Places of worship	26	22	15
Primary school	8	1	14
Pre and Out-of-school clubs	6	3	8
Brownies, Scouts etc.	4	11	4
Sports Field, Church Field	42	78	41
Pubs	53	290	190
Village Meeting Room and/or Holmefield Centre	62	11	10
Golf Club	4	8	5

8.7 <u>Consultation Responses</u>

It is clear from the consultation responses that the maintenance of facilities within the village is valued. The local pubs are an important part of the social fabric. At the same time traffic associated with businesses and their hours of operation should not compromise residential amenity.

8.8 Business, Employment and Local Facilities Policies

	Policy HES: 1	Main Street - Change of Use
	A4) and Medical an	ent proposals for change of use to Retail (A1) ¹⁵ , d other community facilities (D1) will be
 b) There being no residents e.g. b c) There is no cha community fac 	significant detrime y restricting the ho nge of use involving ilities in Main Stree unless it can be sat	ntal impact on traffic safety or capacity; ntal impact on the amenities of nearby urs of operation; and g the loss of retail, food and drink, business or t including changes of use of ground floors to tisfactorily demonstrated that none of the above
In addition:		
• •	versify the use of po se remains as part o	ublic houses will be supported, providing the use of the mix of uses.
	-	rable acceptable viable use, any alterations to equirements of Neighbourhood Plan policies
Interpretation		
preserved and any co	ommercial developn	ential character of Main Street [South] should be nent, while being sensitive to the needs of local e the amenity value for residents.

¹⁵ Town and Country Planning (Use Classes) Order 1987 (as amended)

Policy HES: 2 New Business and Employment Development

Development proposals for new business and employment development will be supported in the following locations:

- a) Existing science and knowledge-based business parks on University campuses;
- b) Within the strategic designated York Draft Local Plan housing site allocations to provide local facilities; and
- c) Within farm complexes, to support diversification, providing there is no significant adverse impact on traffic safety, congestion or residential amenity.

Development for sports usage will be supported:

d) Where there is a proven local need and providing there is no significant adverse impact on traffic safety, congestion or residential amenity.

Interpretation

This policy recognises the strategic importance of the science/business park and the farming community. It enables employment close to new housing, to provide local opportunities and create more sustainable work-life patterns. The policy also enables farm diversification and, if justified, the provision for sports usage.

9 Agriculture and Rural Enterprise

9.1 <u>Purpose</u>

To support the viability of working farms in Heslington Parish as thriving businesses, whilst making a positive contribution to the Parish's green infrastructure.

9.2 <u>Rationale and Evidence</u>

9.2.1 National policy

A key message within the NPPF (2019) is the *"presumption of sustainable development"*. Paragraphs 83, 118, 152 and 170 make a number of important points on food security and sustainable agriculture including:

- Planning policies and decisions should enable:
 - the sustainable growth and expansion of all types of business in rural areas, both through conversion of existing buildings and well-designed new buildings
 - the development and diversification of agricultural and other landbased rural businesses
- Planning policies and decisions should: recognise that some undeveloped land can perform many functions, such as for wildlife, recreation, flood risk mitigation, cooling/shading, carbon storage or food production
- The planning system should support the transition to a low carbon future...
- Planning policies and decisions should contribute to and enhance the natural and local environment by:
 - protecting and enhancing valued landscapes, sites of biodiversity or geological value and soils
 - recognising the intrinsic character and beauty of the countryside, and the wider benefits from natural capital and ecosystem services – including the economic and other benefits of the best and most versatile agricultural land, and of trees and woodland

9.2.2 Sustainable farming – evidence of need

- Food security is a crucial issue for now and the future and any actions must ensure that we do not compromise our ability to feed ourselves
- Increases in farm productivity and decreases in impact on the environment are required
- Sustainable development and growth in rural areas supports the integration of environmental, social and economic objectives. This also meets the needs of a diverse rural population and ensures equality of opportunity
- Maintaining the area's natural asset base
- Farmers and landowners should always be consulted and listened to with regard to developing the area
- Sustainable farming will support the wider community
- Not one system of farming is the answer and all should be supported for maximum benefit to society and the environment
- Encouraging links between rural areas and urban centres

There are ten working farms in the Parish, one in the village itself and the others to the south of Heslington. They are a fundamental part of the village's rural setting.

The farming community continues to face formidable challenges with increasing regulation, volatile markets and fluctuating farming returns. In response to these challenges farmers have had to consider the resources available to them and look at new ways of developing their businesses so that they can grow and remain competitive. This might include the need for modern agricultural buildings either to meet regulations or to change the use of existing buildings in order to respond to changing market demand.

A sustainable rural community based on an innovative rural economy and a thriving farming industry, which is profitable and supports viable livelihoods, underpins sustainable and healthier communities and enhances the environmental assets that are vital to the county's prosperity.

For the farming community priorities include (in no particular order):

- Creating thriving localities that meet the needs of their communities, businesses and their environment
- Developing renewable energy that meets the needs of the farm and is appropriate to the location and renewable resources available
- Developing farming enterprises that can meet the challenges of food security through modernising and becoming more efficient
- Diversifying farming enterprises to meet new opportunities such as, *inter alia*, business units or tourism
- Making provision for the next generation to take on management of farms and to support this through the provision of affordable housing
- Realising the value of the Parish's environmental assets
- Providing access to high-speed broadband
- Strengthening farming businesses to help them build profitability and respond to new opportunities
- 9.2.4 Farming and evidence on the importance placed on green infrastructure

Local farmers are crucial for the maintenance of the Parish's green infrastructure, by caring for existing and sometimes reinstating, hedgerows, ditches, grass field margins and woodlands.

Agricultural land in the Parish is generally identified as Agricultural Land Classification grade 2 (very good). Moreover, the area's soils should be valued as a finite multi-functional resource, which underpins well-being and prosperity. Soil can be a store for carbon and water, a reservoir of bio-diversity and a buffer against pollution. The NPPF (2019) paragraph 170 reflects the importance of the conservation and sustainable management of soils.

9.3 Agriculture and Rural Enterprise Policy

	Policy HES: 3	Agriculture and Rural Enterprise
Development pro	posals will be suppo	rted where they:
businesses; b) Ensure that t	d designed to suppo farm traffic is accom romise to farming ac	-
businesses are full	y considered when a	the operational requirements of farms and rural development is proposed and there is no significant estion or residential amenity.

10 Urban Design and Character

10.1 Purpose

To ensure that new development incorporates sustainable design and complements the distinctive character of Heslington. This means ensuring that:

- Any development proposals, whether extensions, refurbishments to existing buildings or new developments, incorporate sound sympathetic architectural and urban design that is informed by, reflects and complements the distinctive vernacular and architectural characters of Heslington so much valued by the residents
- The historic pattern of development of the village is sustained and enhanced and not lost nor obscured through lack of understanding and unsympathetic development

10.2 Rationale and Evidence

The rationale and evidence base is drawn principally from the NPPF (2019), the Heslington Conservation Area Appraisal, the Village Design Statement and responses to community surveys.

10.2.1 Conservation Area¹⁶

In 1969, when under Selby District Council, the Heslington Conservation Area was designated in order to protect Heslington's architectural character and historical interest, its integrity and the coherence of its built and green environment. Following a review in 2004, the Conservation Area boundary was extended by CYC to include, principally, School Lane and Lord Deramore's School and grounds to the east, the fields, paddocks and allotments to the west of Main Street [South]. Around the same time, CYC formally adopted the Heslington Village Design Statement as Supplementary Planning Guidance. In 2009, CYC commissioned and accepted an independent Conservation Area Statement for Heslington which covered the whole village, not just the Conservation Area. This further emphasised and stressed the importance of Heslington's architectural and environmental character and qualities, including its 32 listed buildings and structures, of which 2 are listed as Grade II*.

10.2.2 National policy (NPPF 2019)

Achieving sustainable development, paragraph 8c states:

"An environmental objective – to contribute to protecting and enhancing our natural, built and historic environment."

Achieving well-designed places, paragraph 124, states:

"The creation of high-quality buildings and places is fundamental to what the planning and development process should achieve. Good design is a key aspect of sustainable development, creates better places in which to live and work."

And Paragraph 127 states:

"Planning policies and decisions should aim to ensure that developments:

¹⁶ Full details and map can be found at *https://www.york.gov.uk/downloads/file/3488/ca28heslingtonpdf*

- a) will function well and add to the overall quality of the area, not just for the short term but over the lifetime of the development;
- *b)* are visually attractive as a result of good architecture, layout and appropriate and effective landscaping;
- c) are sympathetic to local character and history, including the surrounding built environment and landscape setting, while not preventing or discouraging appropriate innovation or change (such as increased densities);
- d) establish or maintain a strong sense of place, using the arrangement of streets, spaces, building types and materials to create attractive, welcoming and distinctive places to live, work and visit;
- e) optimise the potential of the site to accommodate and sustain an appropriate amount and mix of development (including green and other public space) and support local facilities and transport networks; and
- f) create places that are safe, inclusive and accessible and which promote health and well-being, with a high standard of amenity for existing and future users; and where crime and disorder, and the fear of crime, do not undermine the quality of life or community cohesion and resilience."

Conserving and enhancing the historic environment, para 185 states: "Plans should set out a positive strategy for the conservation and enjoyment of the historic environment, including heritage assets most at risk through neglect, decay or other threats."

10.3 Character Appraisals

10.3.1 Heslington Conservation Area Appraisal [HCAA]

This Appraisal was drawn up by external consultants for CYC and adopted in April 2009. As such, it has been used to inform the York Draft Local Plan and its recommendations and observations have been incorporated in the HPNP. The Appraisal identifies and describes three distinct character areas of the village, the qualities of their buildings, other structures and the neutral and negative factors in the areas. They are:

1. Heslington Lane and Main Street [West]

This character area consists of a through road running across the north of the Conservation Area with adjacent built areas and open spaces to either side. The road forms a roundabout at a junction with University Road. To the north the area is interlocked with the University.

The special interest of this character area is the result of a number of different factors, including the architectural quality of the buildings, the presence of high front boundary walls, the relative variety of the buildings in terms of style, size, etc. and the relationship to the main road and to the University. It includes the most important listed building in the Parish, Heslington Hall [Grade II*].

2. Main Street [South]

This character area consists of the south leg of Main Street and adjacent roads and areas. This section of Main Street forms a T junction with Low Lane terminating the southern end of the Conservation Area.

The special interest of this area is that of the appearance of a main village street. In contrast to the previous character area, the dominant features here are the wide highway, enhanced by wide grass verges and trees. The buildings, mostly C19 clamp brick and pantile, are of similar simple form but many with different eaves and ridge heights. This area contains the only other Grade II* building, Little Hall, and the majority of the other buildings are either listed Grade II, or identified as making a positive contribution to the conservation area.

The Appraisal also notes the value of the open agricultural ground and paddocks to the west of Main Street, which separates it from Holmefield, and thus helps to preserve the historic pattern of the village.

3. Heslington (St Paul's) Church LEP and the School

This character area is centred on the church and the school and consists of the areas associated with Field Lane. The special interest of this area is the openness, which serves as a protective space between the rural setting of the Conservation Area and the built-up areas of the University, the Science Park and Badger Hill.

The urban design principles drawn from the HCCA have been incorporated in the HPNP.

10.4 Urban Design Analysis

The evidence base for the urban design analysis is drawn from the Heslington Village Design Statement, the HCCA and the results of the surveys of people who live and work in the village and the University. It focuses on the historic development of the village and surrounding areas and separately, on the University campuses.

10.5 <u>Consultation Responses</u>

The following summary and extracts are taken from the results of the surveys:

1. Summary of Findings from Questionnaires

From the surveys (see Section 6.1) it was possible to group the emerging themes and issues. Within these areas there was strong commonality, some areas of difference or perhaps difference in emphasis and, at times, conflicting views.

A strong feature of all surveys was the recognition of and value assigned to Heslington's rural feel, its access to the countryside and its quality design and architecture. Heslington is seen to have a good access to the countryside and is well cared for. A key theme was that proximity to the village provides a peaceful break from university life and that its homely feel and sense of community provides something unique and valuable when compared with other campus-based universities. Availability of 'green space' is cherished.

2. Emerging themes relevant to Urban Design from Responses to Residents' Questionnaire

Several themes emerge strongly, especially the sense that the village retains a rural/semi-rural feel and identity.

The percentage of respondents "agreeing" or "strongly agreeing" with the following statements was:

•	There is good access to the countryside	97.8%
•	There are open spaces in the village	92.0%
•	There are open spaces round the village	97.6%
•	The Green Belt is protected	77.3%
٠	Heslington Tillmire SSSI is conserved	90.7%

Number of responses to qualitative questions were summarised into categories:

•	The village retains a rural/semi-rural feel and identity	57
٠	There is easy access to neighbouring countryside, footpaths and wildlife	44
•	Quality village architecture, Main Street, grass verges, Church Field etc.	32

• History, including links to agriculture and farming 13

10.6 Heritage Assets

Heslington is particularly rich in heritage assets deriving from its history and that help to define its historic character, qualities that were recognised in the designation of much of the village as a Conservation Area.

10.6.1 Listed buildings/structures

Heslington has many buildings of architectural quality and historic value, with 32 listed buildings and structures⁸, of which 2 are Grade II*. All lie within the Conservation Area. The two most important buildings are Heslington Hall, now the administrative centre for the University, and Little Hall. Historic England describes them as follows:

"Heslington Hall – Grade II* - built 1565-68 for the Secretary to the newly established Council in the North. The Hall was remodelled in C19 and most of the interior is by Brierley (1903), though the splendid pendant plaster ceiling is an Elizabethan original. Part of the historic garden survives.

Little Hall – Grade II* - Ceiling inscribed and dated 'JY 1734', built for John Yarburgh".

10.6.2 Scheduled Ancient Monuments

There are two Scheduled Ancient Monuments in the Parish, recognised by Historic England: Siwards How, south east of the water tower on Heslington Hill and a World War II bombing decoy site 500m east of Bland's Plantation.

10.6.3 Undesignated buildings

In addition to the listed buildings, Heslington has many others deemed to make a positive contribution to the Conservation Area. These, together with the listed buildings, comprise the majority of buildings on Main Street [South] as far as The Outgang and Main Street [West] to the edge of the village.

10.7 Permeability within the Village

The permeability of the village for pedestrians is to some extent restricted by its historic development. The historic core, Main Street [South], developed as a mixture of farms and short rows of terraced housing with long, narrow gardens (the remnants of medieval burgage plots) running east to School Lane and west to Boss Lane. Nevertheless, the principles of pedestrian permeability should apply for all relevant development proposals.

10.7.1 Historic footpaths and bridleways

There is now only one surviving footpath from Main Street, Tally Alley, a public footpath, which runs east through to School Lane. To the west is the most important bridleway in the village, Boss Lane. This runs roughly north-south and was the old medieval route for driving cattle from the market in York, south to The Outgang and on to the grazing lands of the Tillmire.

10.7.2 University campuses

The original Heslington Campus West and now Campus East have been developed as buildings set in landscaped parkland. They provide a great degree of permeability with a variety of footpaths and routes through. It was a founding principle that they are open to the public and they have easy and much used pedestrian access from the village.

10.7.3 Holmefield

This is the largest development in the village after the University. Developed in the 1970s, it was designed with permeability in mind to minimise through traffic and incorporates a number of footpaths allowing residents to move through the estate to Main Street [West], Boss Lane and The Outgang while avoiding trafficked roads.

10.8 Quality of the Built Environment

The quality of the built environment is important to all stakeholders in the Parish. To achieve this, HPNP policies incorporate key principles from the Design Council's *Building for Life* 12^{17} . These are:

- Connections Does the scheme integrate into the surroundings?
- Facilities and Services Does the scheme provide (or is close to) community facilities?
- Public Transport Does the scheme have good accessibility to public transport?
- Meeting local housing need Does the development have a mix of housing types and tenures that suit local requirements?
- Character Does the scheme create a place with locally inspired distinctive character?
- Working with the site and its context Does the scheme take advantage of site characteristics e.g. topography, habitats etc.?
- Create well defined streets and spaces Do buildings enclose streets and spaces and turn corners well?

¹⁷ Building for Life 12 is a tool for assessing the quality of homes, developed by the Commission for Architecture and the Built Environment. A government endorsed industry standard

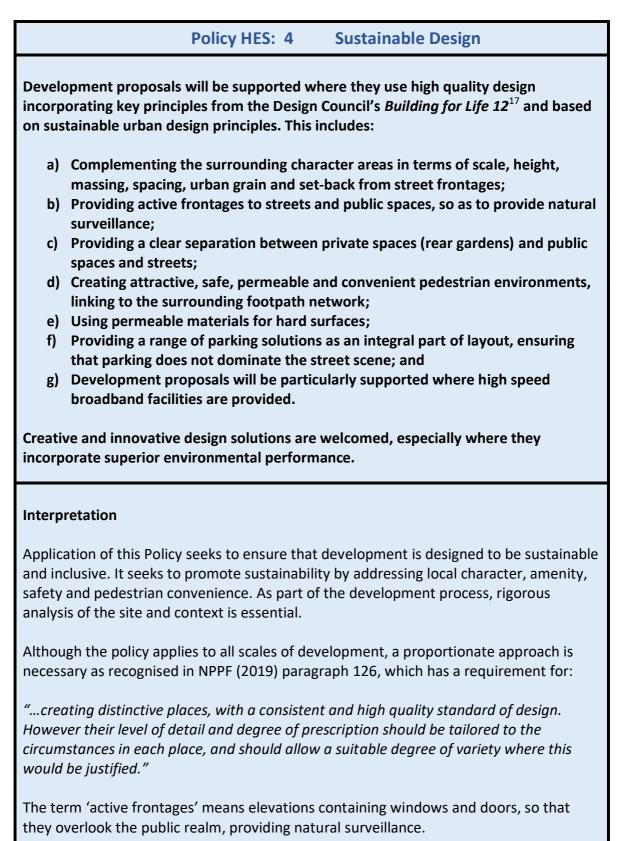
- Easy to find your way around Is the scheme designed to make it easy to find your way around?
- Streets for all Are streets designed to encourage low vehicle speeds?
- Car Parking Is resident and visitor parking sufficient and well integrated?
- Public and private spaces Will public and private areas be clearly defined?
- External storage and amenity Is there adequate external storage for bins, recycling and cycles?

10.9 <u>Communication Infrastructure (Broadband)</u>

With respect to NPPF (2019) paragraph 112 states: "Advanced, high quality and reliable communications infrastructure is essential for economic growth and social well-being."

The York Draft Local Plan Policy C1: Communications Infrastructure states: "All new development will be required to enable a Next Generation Access (NGA) broadband connection (i.e. to communications infrastructures that provides a broadband connection in excess of a minimum 30Mbps) unless the developer can clearly demonstrate that the provision on NGA is not viable."

10.10 Urban Design and Character Policies



Car parking may comprise a mix of garages, driveway space, on street and other provision, depending on the location. The aim is to ensure that the public realm is not dominated by parking.

Separation of public and private space involves layouts where rear gardens are located away from road frontages. This avoids the need for high fencing or walls next to roads, which would create dead frontages and a poor quality public realm.

Development proposals for major sites should make clear how NPPF's policy for community engagement has been met, recognising that this is a material consideration. Community engagement should be focused on the pre-design stage, so that the community's knowledge informs the design process. Late stage engagement, focused on narrow and subjective aesthetic matters, offers little opportunity to influence the fundamental characteristics of a scheme.

The City of York Council's Statement of Community Involvement¹⁸ (adopted Dec 2007) further underpins and supports this.

High speed broadband is an essential tool in running a business or farm. The York Draft Local Plan aims to "expand and continue the development of York's world-class ultrafast connectivity "and it is vital to offer high-speed internet access as York continues to be promoted as a vanguard 'Digital City'.

¹⁸ https://www.york.gov.uk/downloads/file/1287/statement_of_community_involvement

Policy HES: 5 Crime Prevention and Reduction Development proposals will be supported where they: a) Are designed to create safe communities and reduce the likelihood and fear of crime; and b) Incorporate the principles of 'Secured by Design' ¹⁹(SBD) to ensure that a safe and sustainable community is maintained. Interpretation Good design can help ensure crime and the fear of crime does not compromise quality of life for those who live, work, study and do business in the Parish. The best design advice, incorporating community based views to inhibit and remedy the causes and consequences of criminal, intimidatory and anti-social behaviour, should be adopted. SBD is a police initiative that improves the security of buildings and their immediate surroundings to provide safe places to live, work, shop and visit. https://www.securedbydesign.com/ With respect to NPPF (2019) paragraph 127f states: "Planning policies and decisions should ensure that developments: create places that are safe, inclusive and accessible and which promote health and well-being, with a high standard of amenity for existing and future use; and where crime and disorder, and the fear of crime, do not undermine the quality of life or community cohesion." The York Draft Local Plan Policy HW7: Healthy Places states: "Proposals for residential developments must provide a statement, proportionate to the size of the development, showing how the following design principles have been adequately considered and incorporated into plans for development: e.q. considerations for how the design may impact on crime or perception of safety." The York Draft Local Plan Policy D1: Placemaking states: "Development proposals should adhere to the following detailed design points: • designed to reduce crime and the fear of crime and promote public safety throughout the day and night."

¹⁹ https://www.securedbydesign.com/

Policy HES: 6 Urban Character

Development proposals and extensions to existing buildings will be supported where they complement the local character of Heslington, including:

- a) Respecting the vernacular forms and scale;
- b) Enhancing and protecting the character and setting, including the medieval pattern of long, narrow burgage plots in Main Street;
- c) Preserving gardens and open spaces behind and between the houses and only allowing sub-division of such gardens and open spaces where the resulting layout would maintain the character and amenity value of the village;
- d) Maintaining historic paths and routes;
- e) Maintaining key views and the setting of local landmarks to help orientation and provide local distinctiveness;
- f) Having regard to the diverse character of the historic environment, based on variety in styles and construction methods, including use of materials that respect and are sympathetic to the context and building traditions;
- g) Within the Conservation Area, retaining wide green verges, without further crossways;
- h) Within the Conservation Area, wherever practical, taking every opportunity to reroute or install underground existing overhead electricity and telephone/data cabling services; and
- i) Within the Conservation Area, reinstating original features where inappropriate modern materials or other external features have been introduced to listed buildings or elsewhere.

Interpretation

This policy highlights particular characteristics that contribute to the village's distinctive character. The impact on these characteristics will need careful consideration to ensure that development is sustainable and appropriate to the local context.

High quality contemporary design is entirely appropriate in historic settings and is encouraged where it complements the qualities of the site and its context.

Policy HES: 7 Conversion of Existing Buildings

Beyond the strategic development site allocations and the existing development boundary of the university campuses, development proposals will be supported where they:

- a) Complement the vernacular forms, scale and character of local buildings; and
- b) Avoid dominating the parent building in terms of scale or siting.

Interpretation

This policy ensures that conversions or extensions to existing buildings are of a scale that is subservient to the original parent building and are sited so as not to dominate the original. In most instances, this means that extensions should be set back from the front building line of any property.

11 Housing

11.1 Purpose

To ensure that new housing development is sustainable and meets local need.

11.2 Rationale and Evidence

11.2.1 National policy NPPF (2019)

Achieving sustainable development, paragraph 7 discusses the dimensions of sustainable development and paragraph 8b acknowledges a social objective: "to support strong, vibrant and healthy communities, by ensuring that a sufficient number and range of homes can be provided to meet the needs of present and future generations; and by fostering a well-designed and safe built environment, with accessible services and open spaces that reflect current and future needs and support communities' health, social and cultural well-being."

Paragraph 61 states that:

"the size, type and tenure of housing needed for different group in the community should be assessed and reflected in planning policies (including, but not limited to, those who require affordable housing, families with children, older people, students, people with disabilities, service families, travellers, people who rent their homes and people wishing to commission or build their own homes)."

11.2.2 Evidence of need

Housing requirements in Heslington must be seen in the overall context of CYC requirements. The SHMA (Strategic Housing Market Assessment) ⁶ (2016 and Addendum 2017) draws the conclusion on the overall Objectively Assessed Need for 867 new dwellings per annum for the plan period to 2032/33.

Furthermore, CYC Objective Assessment of Housing Need⁷ (OAN) has been updated by consultants GL Hearn in January 2019. Based on this update, the OAN in York results in a need for 790 dwellings per annum. CYC consider this endorses the robustness of submitted housing plans in the York Draft Local Plan.

The current stock of housing in Heslington is mixed, ranging from terraced houses through to more substantial residential properties. The average price in Heslington (YO10) was £314K based on the average price paid for 68 properties over the last 5 years, with prices ranging from about £90K up to £850K²⁰.

From the surveys, the rural feel of the village was universally appreciated and there was general agreement with the following statements:

It is important that:

- There are open spaces in the village
- There are open spaces around the village and good access to the countryside
- The village is well cared for
- The Green Belt is protected

²⁰ Source: Zoopla Jan 2018

- Vehicle flows through Common Lane/Low Lane are for existing local businesses and existing residential areas only at the date of adoption of the Plan
- Major new developments should be prevented from vehicular access through Common Lane/Low Lane
- There are not enough affordable/family /single person homes and that there are too many rented HMOs (in particular for students). While more affordable housing is needed, the rural nature of the village should be protected

11.3 Housing Development in Heslington

11.3.1 Sites and circumstances

There are limited opportunities for significant housing development within Heslington village's robust heritage and conservation boundaries. As can be seen from the responses to surveys, considerable value is placed on Heslington village's rural feel and open spaces. Whilst responses acknowledge a need to maintain a balanced housing stock including affordable housing, strong antipathy against any extra traffic through the village emerges.

To meet the need for housing in York, the York Draft Local Plan³ allocates two sites in the existing Green Belt in Heslington. They are ST4 and ST15, which represent substantial growth in the Parish of approximately 3,500 houses.

The HPNP does not allocate any sites for development but seeks to ensure those allocated in the York Draft Local Plan are developed consistently within the applicable policies and principles.

11.4 Consultation Responses

Maintaining the character and rural feel of the village was considered of high importance. There were substantial calls for balanced housing provision including a good supply of affordable housing. Concern was also expressed about the risks of an excessive number of residential properties operating as student lets/HMOs unbalancing the demographics of the local area.

11.5 Housing Policies

Policy HES: 8 New Housing

Beyond the strategic development site allocations and the boundaries of the existing university campuses, infill housing development proposals will be supported, providing they:

- a) Comprise infill development within an existing housing row or cluster;
- b) Avoid the creation or extension of 'ribbon development';

Development proposals will be particularly supported if they:

- c) Maintain or enhance the amenities of existing residential properties;
- d) Complement the character of the area, including complementing the spatial characteristics of existing housing in terms of setback, spacing and garden space;
- e) Incorporate screened storage space for refuse bins and recycling bins; and
- f) Incorporate enclosed, secure, covered storage for cycles.

Interpretation:

Heslington village sits within the general extent of the Green Belt. The retention of this status within the York Draft Local Plan is a material consideration that underpins this policy. In general, the policy enables some minor infill rather than allowing more significant housing development in or around the village.

The requirements to avoid detriment to residential amenity and to complement the character of the village are intended to prevent inappropriate 'cramming' of housing development into sites that are not capable of accommodating it in a sustainable way.

The policy also ensures that each dwelling meets certain standards in terms of storage. Moreover, the policy also contributes to the local environment, by ensuring bins are screened from view.

In addition, the provision of cycle storage encourages and enables more sustainable travel.

Policy HES: 9 Housing Mix and Affordability

Development proposals within the strategic development site allocations will be supported where:

- a) They include a balanced mix of house types, to meet local needs and should as a minimum meet the Government's Technical housing standards²¹;
- b) Affordable housing is provided on site and is not provided remotely through financial contributions; and
- c) Affordable housing is tenure blind, forming an integral part of any relevant scheme.

Interpretation

The policy does not seek to modify affordable housing requirements, which are a matter for the Local Plan, but to ensure that affordable housing is located within the York Draft Local Plan strategic development site allocations, so as to meet local needs.^{6,7}

Channelling of developer financial contributions elsewhere instead of providing affordable housing or adequate infrastructure is not supported.

The requirement for 'tenure blind' development means that housing of different tenures should be similar in appearance, rather than having obviously lower specification housing as the affordable element.

Housing schemes should provide a scale and variety of housing that reflects and encourages a diverse social mix.

²¹ The Government's Technical housing standards March 2015 (a nationally described space standard), sets out standard room sizes and will be taken into account (or any equivalent standard superseding and replacing that document)

Policy HES: 10 Houses in Multiple Occupation

Change of use to a house in multiple occupation (HMO) will be supported where:

- a) The proposal would not harm the character and appearance of the building, adjacent buildings or the local landscape context;
- b) The design, layout and intensity of use of the building would not have an unacceptable impact on neighbouring residential amenities;
- c) Internal and external amenity space, refuse storage and car and bicycle parking is provided at an appropriate quantity and is of a high standard so as not to harm visual amenity;
- d) The proposal would not cause unacceptable highway problems; and
- e) The proposal would not result in a contravention of the threshold 'tipping points' set out in the CYC Article 4 Direction.

Application for change of use from HMO back to dwelling house would be encouraged.

Interpretation:

CYC state²² that a "House in Multiple Occupation (HMO) is defined in the Housing Act 2004, and includes houses occupied by 3 unrelated people who form 2 or more households. It is legal term and covers certain types of multi-occupied buildings as defined by the Act."

"A HMO must be licensed if it satisfies all of the following criteria:

The premises are occupied by 5 or more persons; and the occupiers comprise 2 or more separate 'households'; and share amenities such as bathrooms, toilets and /or cooking facilities; or where all units of accommodation are not fully self-contained."

The York Draft Local Plan seeks to deliver not only sufficient housing but also the right type and mix of housing to meet York's needs. Many people, not only students, choose to live in the private rented sector, typically in HMOs. An historical mapping exercise set out in the Houses in Multiple Occupation Technical Paper (2011, updated 2014) indicates the number of HMOs has doubled or tripled in the ten year period. These are concentrated within certain areas. In 2012 CYC introduced an Article 4 Direction²³ in relation to HMOs. The Article 4 Direction removes permitted development rights for this type of development and requires a planning application to be submitted to change a property from a dwelling house into an HMO.

CYC has identified that "a threshold based policy approach is considered most appropriate which identifies a 'tipping point' when issues arising from concentrations of

²² https://www.york.gov.uk/downloads/file/2889/hmo_licensing_-_application_form_guidance_notes

²³ https://www.york.gov.uk/downloads/file/9549/hmo_article_4_direction_and_plan

HMOs become harder to manage and a community or locality can be said to tip from balanced to unbalanced. Under the threshold approach an assessment of the proportion of households that are HMOs is undertaken within a given area. Whilst there is no formal definition of what constitutes a balanced community, recently, for York, through consultation, a threshold of 10% of all properties being HMOs within 100m and 20% across a neighbourhood area have been established as the point at which a community can tip from balanced to unbalanced." ²⁴

This policy is based on the York Draft Local Plan Policy H8.

Whilst CYC has made an Article 4 Direction that restricts home owners' permitted development rights to use their property as HMOs, consultation on the HPNP clearly evidenced that residents would want to support this position and reinforce the Article 4 Direction within the HPNP policies. This is particularly important in Heslington, in view of its proximity to the University, in the event CYC choose to withdraw this Direction.

With the possibility of future expansion of the University of York and whilst pressure, generally, on available affordable housing continues in York this policy seeks to maintain a 'balanced community' within the Heslington Parish by adding weight to the existing CYC Article 4 Direction.

²⁴ https://www.york.gov.uk/downloads/file/9547/houses_in_multiple_occupation_draft_spd

Policy HES: 11 Housing and Community Facilities

Development proposals for housing on the strategic sites will be supported where they:

- a) Incorporate appropriate community facilities as part of the mix of uses, to support additional needs;
- b) Include recreational facilities, convenient paths and green spaces to encourage healthy lifestyles; and
- c) Submit and agree a masterplan design statement, if sites are developed incrementally, which includes the location of community facilities and satisfies the relevant requirements of Neighbourhood Plan policies HES 4, 5, 6 and 8.

Interpretation:

The policy seeks to ensure that the large-scale housing development envisaged through the York Draft Local Plan strategic site allocations does not comprise single use development, but includes the mix of uses necessary to support new residents, such as shops, medical, sports and recreational facilities. It should encourage provision of dog walking facilities on the development site to prevent encroachment on to the Tillmire SSSI.

Policy HES: 12 Purpose Built Student Accommodation

Development proposals for purpose built student residential accommodation will only be supported within the existing development boundaries of the University of York campuses.

Interpretation

The policy seeks to ensure that the York Draft Local Plan strategic housing sites contribute fully to meeting local housing needs and community needs. It is also essential that student accommodation and housing be kept in balance, so that no part of the village becomes predominantly a home for a transitory population.

12 Local Green Space

12.1 Purpose

To ensure that that Local Green Space is valued and protected.

12.2 Rationale and Evidence

- 12.2.1 There are currently no Local Green Space designations in the Parish.
- 12.2.2 The HPNP designates the Local Green Spaces set out in this section. The designations all meet the criteria contained in Paragraph 100 of the NPPF (2019), because the green space is:
 - a) in reasonably close proximity to the community it serves;
 - b) demonstrably special to a local community and holds a particular local significance, for example because of its beauty, historic significance, recreational value (including as a playing field), tranquillity or richness of its wildlife; and
 - c) local in character and is not an extensive tract of land.
- 12.2.3 Appendix 1: Local Green Space Evidence Base that accompanies the HPNP Basic Conditions Statement gives further details. It sets out the background to Local Green Spaces and explains the methodology and evidence base used.
- 12.2.4 Site locations are identified by a National Grid Reference to their approximate centre or by two Grid References defining their maximum extent (N-S or W-E as appropriate). All are in Grid Square SE. Some, but not all, of these sites are listed in CYC's *Local Plan Evidence Base Study: Open Space and Green Infrastructure Update September 2017,* and are given the Site ID number (e.g. **YLP123**) from that document.²⁵

The two most distant sites (Site 7, Heslington Hill, Mill Mound and Siwards How, and Site 13, The Outgang) are both approximately 600m from Heslington Hall.

All fall within one or more of the categories of Green Infrastructure listed on page 10 of *Neighbourhood Planning: Local Green Spaces* (December 2018) published by *Locality*²⁶.

Note: These sites include some that are designated as green open space in the York Draft Local Plan. If the York Draft Local Plan is adopted before the HPNP those sites included will be removed from the HPNP.

12.2.5 All these green open spaces are highly valued by residents, members of the University and local businesses, as evidenced by (see Section 6) the Initial Questionnaires and the Pre-Submission Consultation, where consultees repeatedly emphasised that green open spaces defined the character of the village. In a private initiative, by a local resident¹³, a flyer was distributed highlighting the

²⁵ https://www.york.gov.uk/downloads/file/16040/sd085_-_city_of_york_local_plan_evidence_base__ _open_space_and_green_infrastructure_update_september_2017 https://www.york.gov.uk/downloads/file/16047/sd089_-

_city_of_york_council_biodiversity_audit_2010

²⁶ https://neighbourhoodplanning.org/toolkits-and-guidance/making-local-green-space-designationsneighbourhood-plan/

importance of Heslington's the Local Green Spaces. All 107 responses from this flyer were all highly supportive of the designations.

12.3 Local Green Spaces: Sites to be Designated (approximate areas)

1. Allotments between the southern half of Boss Lane and Holmefield (627 500) Popular, well-used allotments that also form a narrow buffer between the builtup area of Holmefield and Boss Lane (0.3 ha).

Allotments on Low Lane (633 502) (YLP726) A small group of allotments (0.15ha) to the south of Low Lane designated as existing open space in the York Draft Local Plan.

3. Boss Lane and associated paddocks (N 626 503 to S 628 499)

The northern half of the public right of way known as Boss Lane retains the feel and character of its ancient origins, as a route out of the Anglo-Saxon village to The Outgang (site 13) and Tillmire SSSI. Its ancient hedges and trees are a muchloved feature of the village. It is flanked for part of its length on either side by paddocks (situated behind the properties on Main Street to the east, and Holmefield to the west) that are an important part of the village Conservation Area. Its southern half is more open, with paddocks to the east and University allotments to the west. The whole area is 3.8ha.

4. Church Field (627 505)

Church Field is a green open space (1.4ha) between Heslington Hall and Heslington Church (St Paul's) LEP. It is heavily used as a pleasant, green recreational space by both residents and members of the University.

5. Dean's Acre (629 506)

A green open space (0.5ha) to the east of Heslington Church, between Field Lane and Church Road. It frames the view of the church when approached from the east of the village. In accordance with Dean Milner-White's bequest to the University this field should be kept open to "*preserve the view of the church and Heslington Hall from the east*".

6. Grass Verges along both sides of Main Street (N 628 503 to S 629 501) The wide grass verges (0.15ha) on either side of Main Street [South] are fundamental to the rural appearance of the village. New crossways damage their integrity and are strongly opposed by most residents. The grass verges run between the Charles II pub to the north and the Deramore Arms pub to the south.

7. Heslington Hall Gardens (rear) (626 504)

Heslington Hall has formal gardens (0.6ha) to the rear, consisting of an ornamental pool and ancient clipped yews. The gardens are open to the public and form a much-loved green open space for residents of Heslington, university staff and students and visitors to the University. They are identified as existing open space in the York Draft Local Plan.

8. Heslington Hill, Mill Mound and Siwards How (620 508)

These refer to different parts of a small (0.4ha) hill on the very northern edge of the Parish, lying to the north and east of University Road. The hill is an important feature in an otherwise flat landscape. It is identified in the York Draft Local Plan as existing open space. South east of the water tower is Siwards How, a burial mound scheduled as an Ancient Monument (number 1015690).

9. Heslington Village Sports Field (628 498) (YLP555)

The Sports Field (1.8ha) is an important local amenity, with football and cricket pitches, children's play area (separately designated as **YLP41)** and a pavilion. It is identified in the York Draft Local Plan as existing open space.

10. Heslington (St Paul's) Church Yard (628 506)

The small (0.3ha) church yard links Church Field (site 4) with Dean's Acre (site 5) and forms a wonderful setting for the church itself.

11. Lord Deramore's Primary School Grounds (629 504) (YLP724)

As well as being important for the pupils of the village school and local area, the grounds are part of the green open space (0.9ha) between the University campuses, School Lane and the village.

12. Pond Field (629 508)

The field (4.5ha) is bounded to the west by Windmill Lane, to the east by Badger Hill and to the south by Field Lane. It carries the Green Belt to the very edge of the city. Feeding horses in the field with carrots is popular with local children.

13. The Outgang (N 628 499 to S 631 493) (YLP558)

The Outgang is a 3.2ha strip of Open access²⁷ land at the southern end of the village identified in the York Draft Local Plan as existing open space. It is heavily used by residents for activities ranging from dog-walking, bird-watching and just being there.

²⁷ Countryside and Rights of Way Act (*CROW*) 2000

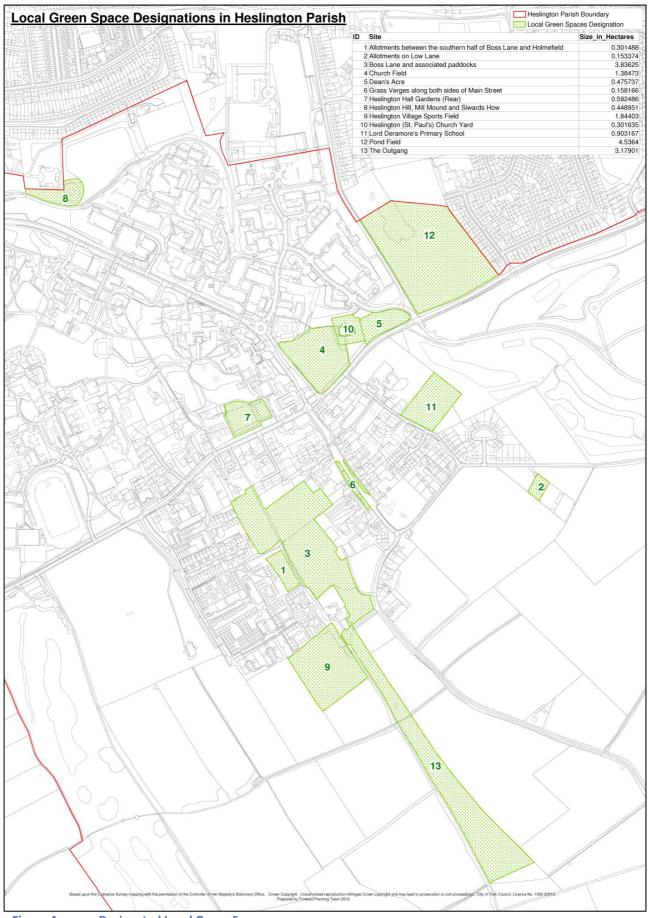


Figure 4 Designated Local Green Spaces

12.4 Local Green Space Policy

Policy HES: 13 Local Green Spaces Designation

The spaces listed above in paragraph 12.3 and Figure 4 are designated as Local Green Spaces and must remain as open community spaces except in very special circumstances.

Small size, ancillary development proposals will be supported, providing they meet all of the following:

- a) The open and green character of the Green Space is not compromised;
- b) They provide facilities to support the community use of space; and
- c) Community, wildlife, amenity or other values as a Local Green Space are preserved or enhanced.

Interpretation

This policy protects the open character and community value of Local Green Space. The policy does allow for small-scale development to support the community use of the space. Examples of small-scale development that could be supported include:

- A sports pavilion, to support the use of sports pitches
- Storage facilities for tools and equipment used for maintaining green space
- A small refreshment kiosk to support the recreational use of space

13 Green Infrastructure

13.1 Purpose

To protect and enhance Heslington's green environment for current and future generations.

13.2 Rationale and Evidence

Paragraph 170 of the NPPF (2019) states:

"Planning policies and decisions should contribute to and enhance the natural and local environment by:

- protecting and enhancing valued landscapes, sites of biodiversity or geological value and soils (in a manner commensurate with their statutory status or identified quality in the development plan);
- recognising the intrinsic character and beauty of the countryside, and the wider benefits from natural capital and ecosystem services – including the economic and other benefits of the best and most versatile agricultural land, and of trees and woodland
- *improving public access to it where appropriate;*
- minimising impacts on and providing net gains for biodiversity, including by establishing coherent ecological networks that are more resilient to current and future pressures."
- 13.2.1 Green infrastructure is the term used for the overarching framework relating to all green assets. Those components of Heslington's green infrastructure described in this section do not qualify for designation as Local Green Spaces, because of their large size, distance from the village, or restricted public access.
- 13.2.2 Green infrastructure contributes to the quality and distinctiveness of the local environment. The Parish of Heslington is fortunate to be rich in infrastructure, both in its variety and its extent:
 - Green wedges and corridors that bring the open Yorkshire countryside into the heart of the village and the city of York
 - Green infrastructure within Heslington Conservation Area
 - Sites elsewhere in the Parish and rural farmland
 - Links between wildlife sites in the Parish and the Lower Derwent Valley National Nature Reserve
 - The network of footpaths, bridleways and cycle routes that crisscross the Parish
 - Woods, hedges, ditches and grass field margins
 - Private lakes at Pool Bridge Farm and Langwith Lakes which, as well as being important recreational sites for anglers, both have some nature conservation value, particularly for wildfowl
- 13.2.3 The social, community, economic and environmental benefits of Heslington's green infrastructure help make the Parish environmentally sustainable. The policies in this section aim to protect and enhance the green infrastructure for current and future generations.

13.3 Green Infrastructure in the York Draft Local Plan

In the York Draft Local Plan Policies GI1, GI2 and GI3 have implications for Heslington Parish. These are developed in the sections that follow.

- 13.4 Green Wedges and Corridors
 - 13.4.1 The York Draft Local Plan identifies two tracts of land within Heslington Parish that are important for the "Historic Character and Setting of York", and that together form a green wedge running diagonally across the Parish from its southern boundary to the very edge of the village. Such areas "are considered to have a key role in preserving the identity of the settlements and villages round York"²⁸
 - 13.4.2 The southern part of the wedge (lying south of the A64) is designated as an "Extension of Green Wedge" in the York Draft Local Plan; it is contiguous with land to the north of the A64 designated as an "Area Retaining Rural Character". Together they take in the Tillmire, Heslington Common (Fulford Golf Course south of the A64), the golf course north of the A64, Grange Farm, Common Lane, farmland to the south of Low Lane and the western edge of Campus East.
 - 13.4.3 A much larger, partly overlapping swathe of land is further identified in the York Draft Local Plan as a "Green Infrastructure Corridor" taking in much of the farmland and part of Elvington Airfield to the south and east of the village.

13.5 Significant Green Spaces (sites in alphabetical order)

The Parish has a number of significant green spaces which should be maintained, but do not meet the criteria for Local Green Space designation.

Note: These sites include some of those sites designated as green open space, or fall within the general extent of the proposed green belt boundary, in the York Draft Local Plan

Sites identified in CYC's *Local Plan Evidence Based Study: Open Spaces and Green Infrastructure Update September 2017*²⁵ are given the reference number in that document (e.g. **YLP123**).

1. Campus East Lake and Grounds (W 630 506 to E 645 510)

The extensive green open spaces and lake on Campus East are managed by the University as an informal nature reserve and wildlife conservation area. Large parts of it are identified in the York Draft Local Plan as existing open space. Campus East was given a *Green Flag Award*® for the sixth year running in 2018. The lake created in 2010/11 is now regionally important for its breeding, migrating and wintering birds. The University provides information boards about the site's wildlife at strategic points round the lake and a bird-hide.

The north eastern boundary of the site is dominated by Kimberlow Hill, which offers extensive views to the south, west and north. In 2012, 24ha were planted with 17,000 native trees to establish a Woodland Trust 'Diamond' wood as part of Queen Elizabeth II's Diamond Jubilee celebrations. It forms an important green open space 'buffer' between new housing proposed for ST4 in the York Draft Local Plan and Campus East.

²⁸ Source: York Draft Local Plan Section: 3 Spatial Strategy (ref. paragraph 3.5).

At the Public Inquiry and subsequent planning consent for the construction of Campus East, two green open space 'buffer zones' were established to separate the site from Badger Hill to the north and Heslington village to the west.

The University of York Heslington East Campus - Design Brief Including Master Plan 2008, identifies them as *"Major buffer zones between the development and the residential communities of Heslington and Badger Hill. These are to be simple parkland, with continuity of grass..."*



Figure 5 Green Open Space 'buffer zones' (Landscape Reserved Matters Boundary) Boundary shown by brown line*

*Source: Approved planning application 08/01136/REMM | Reserved matters application for the landscaping of the western part of the site ... following outline application 04/01700/OUT for development of a university campus.²⁹

2. Campus West Lake and Grounds (W 619 502 to E 626 504)

Campus West lake and grounds are a familiar feature of the University worldwide. The site was given a *Green Flag Award*®³⁰ for the sixth year running in 2018, and registered as a Grade II Historic Park and Garden by Historic England in 2018 (number 1456517). As well as providing a pleasant working environment, green, permeable pedestrian and cycle routes between University Departments and

²⁹ https://planningaccess.york.gov.uk/onlineapplications/applicationDetails.do?activeTab=documents&keyVal=K0SY31SJ08D00

³⁰ The Green Flag Award[®] scheme recognises and rewards well managed parks and green spaces, setting the benchmark standard for the management of recreational outdoor spaces across the United Kingdom and around the world.

Colleges and quiet paths and corners for relaxation and recreation, the site is a valuable wildlife habitat.

The south-west corner of Campus West is identified in the York Draft Local Plan as existing open space. It is important because it links the green wedge running up through Fulford Golf Course to Heslington Lane, with Walmgate Stray (outside the Parish, but which takes the green wedge into the heart of the city).

3. Elvington Airfield Grasslands (W 650 479 E 667 479)

The grasslands that run either side of, and between, the runways and access roads of Elvington Airfield are designated as a Site of Importance for Nature Conservation (SINC) in the York Draft Local Plan, because of their botanical richness and high skylark population. There are no public Rights of Way across the area and no recent natural history records in the public domain. Note: It is recognised that a central portion of the site is designated for strategic housing development (ST15) in the York Draft Local Plan whilst retaining SINC status either side.

4. Fulford Golf Course (N 620 500 to S 637 477)

The golf course runs for 2.75km along the western boundary of the Parish. It takes in sites individually known as West Moor and Heslington Common and is a part of the green wedge running into York from the southern edge of the Parish. The Minster and Wilberforce Ways both run along its western boundary, south of the A64. It is:

- Designated open access land
- Identified as a Site of Importance for Nature Conservation in the York Draft Local Plan

The roughs and woodlands are managed sympathetically for nature conservation by the Golf Club.

5. Heslington Tillmire³¹ (638 475)

The Tillmire is a Site of Special Scientific Interest and is accordingly identified as a site of National Significance for Nature Conservation in the York Draft Local Plan. It is also open access land, with the Minster Way running along its eastern and northern boundaries and the Wilberforce Way along its western edge. The Tillmire lies immediately to the south of Fulford Golf Course and hence is part of the green wedge running towards the city from the southern edge of the Parish. The site is approximately 46.7 ha of unimproved wet grassland (tall herb fen and marsh grassland). Parts of the Tillmire flood in the winter and it remains damp all year except after long periods without rain. It has a rich flora and an important assemblage of breeding and wintering waders. Well managed grazing is essential to maintain Heslington Tillmire SSSI in good ecological condition, which in turn

³¹ The name appears to have acquired a second 'l' as an error during the preparation of the first (1858) edition of the Ordnance Survey map of the area; all previous written records, stretching back to the late C12, refer to the Tilmire.

requires a viable farm and appropriate building for stock in close proximity to the site.

6. Sports Fields between Holmefield and Fulford Golf Course (N620 501 to S625 495) (YLP834)

These University sports pitches are designated as existing open space in the York Draft Local Plan. Running alongside and to the east of Fulford Golf Course, they are an important part of the green wedge running into Heslington, Campus West and Walmgate Stray. (Total area estimated at 16ha).

7. The Crescent Amenity Green Space (631 503) (YLP725)

In the center of The Crescent is a small green, identified by CYC as an Amenity Green Space²⁵.

8. The Manor House Garden (629 502)

This 0.8ha garden lies at the south end of Main Street, at the junction with Low Lane. Internationally known among gardeners, both for its landscaping and its plant collection, its fine walls, trees and bushes are a major feature of the village street scene. The gardens are private, but open to visitors from time-to-time.

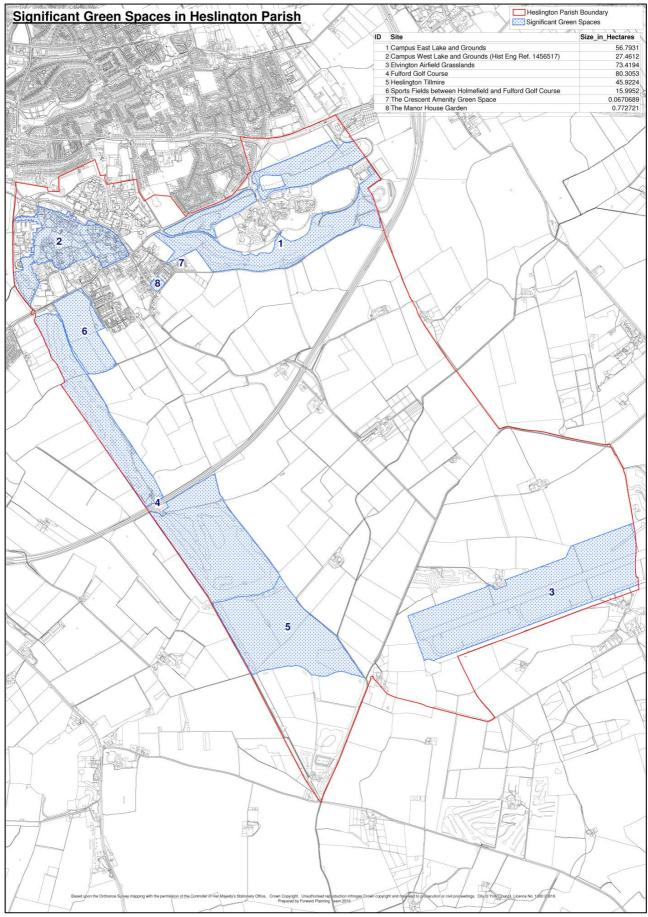


Figure 6 Significant Green Spaces

13.6 OS10 Proposed New Open Space (645 485)

The York Draft Local Plan designates a large area of existing farmland as proposed New Open Space (OS10), bounded by Langwith Stray to the south, the A64 to the north, Tillmire SSSI and Heslington Common (southern part of the golf-course) to the west and the western edge of ST15 to the east. Heslington Parish Council has objected to OS10 being taken out of agriculture as part of the York Draft Local Plan consultation. It is crucial the designation does not increase disturbance by people and dogs on the adjacent Tillmire SSSI.

13.7 Lower Derwent Valley National Nature Reserve

- 13.7.1 The Lower Derwent Valley National Nature Reserve (LDV NNR) is one of the UK's most important wildlife conservation areas, running primarily from just east of Wheldrake in the north to Bubwith in the south, an area of about 1000ha. The bulk of Wheldrake Ings and fingers of land within the NNR running up the River Derwent north of Wheldrake to Sutton-upon-Derwent lie within the extreme SE boundary of the City of York. As well as being a National Nature Reserve, the LDV is an SSSI, a Ramsar Wetland of International Importance, and a European Special Protection Area (SPA) and Special Area of Conservation (SAC).
- 13.7.2 The southern tip of Heslington Parish is 5km from the northern edge of the NNR at Wheldrake Ings, the Tillmire SSSI is 6km away and Campus East lake 9km away. *York Ornithological Club* Annual Reports show that many of the internationally important species of waders and wildfowl that breed, winter and pass through the NNR also frequent and make use of these wetland sites within the Parish. Loss of key conservation sites in Heslington Parish has the potential to adversely impact the LDV NNR.

13.8 Footpaths, Bridleways and Cycle Routes

Paragraph 98 in NPPF (2019) states:

"Planning policies and decisions should protect and enhance public rights of way and access, including taking opportunities to provide better facilities for users, for example by adding links to existing rights of way networks including National Trails."

13.8.1 The Parish is well supplied with public footpaths, bridleways and cycle routes giving good access to open countryside adjacent to the village and good connectivity within the village and throughout Campus East and Campus West. The campuses are open to the general public, accessible by walking or cycling. Two recreational routes run through the Parish in its western and southern portions: (i) the Minster Way linking the Centre of York to Kexby and the River Derwent to the east of Heslington and (ii) the Wilberforce Way linking the centre of York with Wheldrake and Elvington to the south east.

13.9 Woods and Hedges, Ditches and Grass Field Margins

- 13.9.1 The woods, hedges and hedgerow trees, ditches and grass field margins on the farmland to the south of the village create an essential, connected network of interlinked green infrastructure. Without this tapestry of habitats, the Parish's green infrastructure and biodiversity would be significantly the poorer.
- 13.9.2 The Vale of York has one of the lowest percentages of tree cover in England, reflected in the very small areas of woodland in the Parish. There are no proven Ancient Woodlands; all appear to be plantations of one form or other, although

'indicator' plant species suggest that some may have been planted on previously wooded sites. Importantly, these woods increase the diversity of wildlife in the Parish.

- 13.9.3 Some of the largest and oldest trees are within the village, around the church and on Campus West.
- 13.9.4 As is typical of the Vale of York, most of the fields are bordered by hedges dating from the Enclosure Acts. The Parish still supports good populations of farmland birds that have declined drastically over much of lowland England and that require a mixture of hedges, agricultural fields, hedgerow trees and grass field margins. Farmers in the Parish who have entered into government *Countryside Stewardship a*greements also help to maintain and enhance its wildlife and have created over 1200m of hedges in recent years.
- 13.9.5 Parts of the Parish also have large old, even ancient, hedges of note. They include:
 - Boundary hedges on Fulford Golf Course (West Moor and Heslington Common)
 - Boundary hedges on Langwith Stray and some on the Tillmire
 - The Outgang boundaries (including one particularly ancient part of the western boundary)
 - Boss Lane
 - The western boundary hedge of Campus West, abutting Walmgate Stray
- 13.9.6 The flat farmland in the southern half of the Parish is criss-crossed by a complex of drainage ditches that support, both in the water and on the bank-sides, a variety of birds, mammals and plants.
- 13.10 Evidence of the Importance Placed on Green Infrastructure from Questionnaires

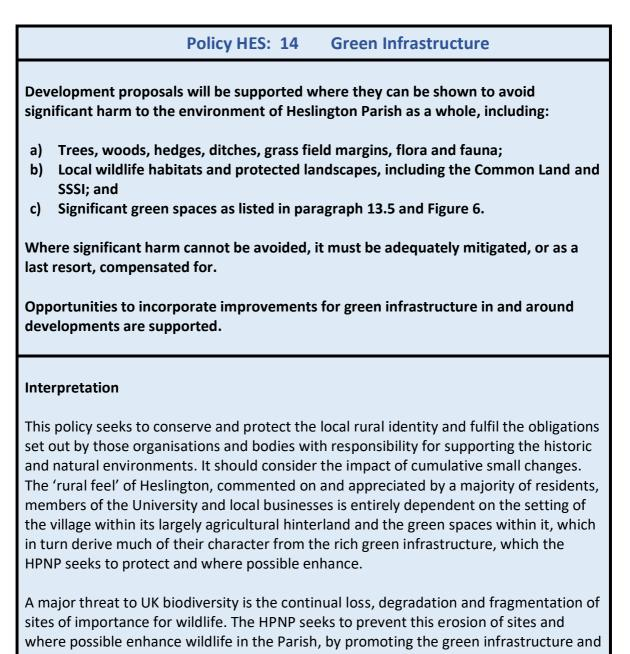
In the questionnaires circulated to residents, university staff, students, businesses and landowners, respondents to questions about the Parish environment were unanimous in recognising the importance of its green infrastructure. Not a single respondent identified any aspect of Heslington's green infrastructure as an impediment to, or a problem for, their lives, work and recreation; dissatisfaction (if any) took the form of wanting more, not less of some aspects of green infrastructure.

In summary, a clear majority of respondents felt that:

- There is good access to countryside, footpaths and wildlife
- There is a rural/semi-rural feel and identity to the Parish
- There are good open spaces for play, sports and leisure in the village
- The Green Belt should be protected

These views were strongly re-enforced during the Pre-Submission Plan Consultation.

13.11 Green Infrastructure Policy



Local Green Spaces on which Heslington's wildlife depends.

14 Transport and Movement

14.1 Purpose

To ensure that new development is supported by a balanced mix of sustainable transport options and does not have adverse impact on traffic safety and congestion.

14.2 Rationale and Evidence

- 14.2.1 The HPNP will work to create a movement network that reflects the needs of the community and encourages more sustainable means of transport.
- 14.2.2 Paragraph 102 of the NPPF (2019) states:

"Transport issues should be considered from the earliest stages of plan-making and development proposals, so that:

- a) the potential impacts of development on transport networks can be addressed;
- b) opportunities from existing or proposed transport infrastructure, and changing transport technology and usage, are realised – for example in relation to the scale, location or density of development that can be accommodated;
- c) opportunities to promote walking, cycling and public transport use are identified and pursued;
- d) the environmental impacts of traffic and transport infrastructure can be identified, assessed and taken into account including appropriate opportunities for avoiding and mitigating any adverse effects, and for net environmental gains; and
- e) patterns of movement, streets, parking and other transport considerations are integral to the design of schemes, and contribute to making high quality places."
- 14.2.3 Paragraph 103 of the NPPF (2019) states:

"The planning system should actively manage patterns of growth in support of these objectives. Significant development should be focused on locations which are or can be made sustainable, through limiting the need to travel and offering a genuine choice of transport modes. This can help to reduce congestion and emissions, and improve air quality and public health. However, opportunities to maximise sustainable transport solutions will vary between urban and rural areas, and this should be taken into account in both planmaking and decision-making."

14.2.4 Paragraph 104 of the NPPF (2019) states:

"The Planning policies should:

- a) support an appropriate mix of uses across an area, and within larger scale sites, to minimise the number and length of journeys needed for employment, shopping, leisure, education and other activities;
- b) be prepared with the active involvement of local highways authorities, other transport infrastructure providers and operators and neighbouring councils, so that strategies and investments for supporting sustainable transport and development patterns are aligned;

- c) identify and protect, where there is robust evidence, sites and routes which could be critical in developing infrastructure to widen transport choice and realise opportunities for large scale development;
- d) provide for high quality walking and cycling networks and supporting facilities such as cycle parking (drawing on Local Cycling and Walking Infrastructure Plans)."
- 14.2.5 Paragraph 111 of the NPPF (2019) states:

"All developments that will generate significant amounts of movement should be required to provide a travel plan, and the application should be supported by a transport statement or transport assessment so that the likely impacts of the proposal can be assessed."

- 14.3 Transport Connections
 - 14.3.1 The consultations with residents, university students and staff and local businesses reinforced the need for choice of sustainable transport. Whilst walking and cycling are particularly favoured by residents and those working at the University, the regular bus timetables to the University areas are also seen as a major advantage. All respondent groups highlighted concerns over the increasing traffic pressures into the area with the growth of the University, the Science Park and the York Draft Local Plan strategic site allocations in the Parish.
 - 14.3.2 Traffic congestion concerns at Grimston Bar (A1079/A64 junction), Field Lane, Heslington Lane, University Road and the Green Dykes Lane/Melrosegate junction with the Hull Road were repeatedly highlighted. The existing traffic calming measures were heavily criticised.
 - 14.3.3 The transport connections maps below show that Heslington is generally well served by public transport links with regular bus timetables, driven primarily by the needs of the University of York, and a Park & Ride facility from Grimston Bar. In addition, Travel York provides '*Dial&Ride*', a flexible door-to-door bus service that serves local shopping centres and York City centre.
 - 14.3.4 An overview of the transport connection routes in the Parish is provided in Figure 7 below.

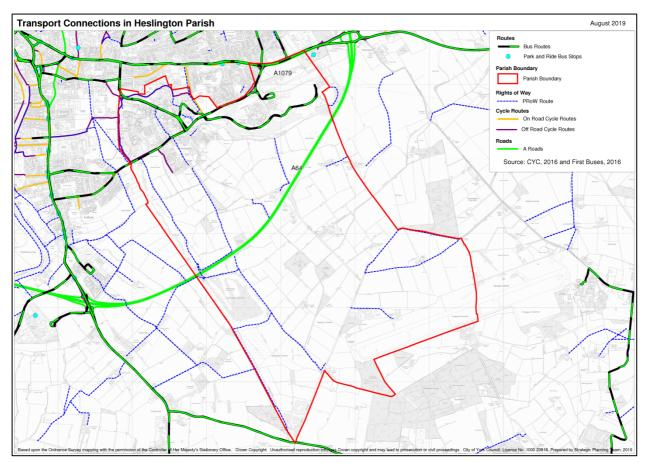


Figure 7 Major Transport Connection Routes through Parish

14.4 CYC Local Transport Plan 2011-2031 (LTP3)

The York Draft Local Plan references the CYC Local Transport Plan 2011-2031 (LTP3), which covers the period April 2011 to March 2015 and beyond to 2031. It sets policies and measures that will contribute to the city's economic prosperity over the next 20 years.

- 14.4.1 Key points relevant for Heslington are:
 - Peak traffic congestion 'hot spots'
 - Commuting traffic flows congestion

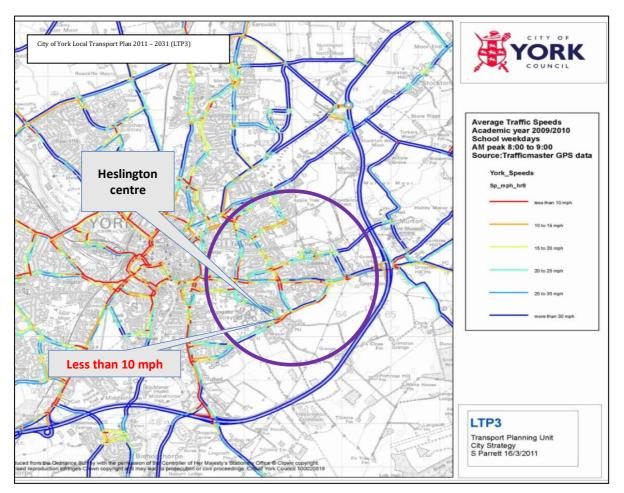


Figure 8 York am Average Traffic Speeds 2009/10

- 14.4.2 The slowest speeds on certain sections of road are displayed in red. This is where, between 08:00 and 09:00 in the morning, cars are travelling on average at less than 10mph, indicating congestion. Circled above is the section to the east and those main roads feeding into Heslington, the University of York and the Science Park.
- 14.4.3 Of particular relevance to the HPNP is the A64/A1079/A166 Grimston Bar junction, situated to the east of York, on the Parish boundary. A substantial amount of the inward commuting road traffic along the Hull Road corridor and through to the University of York accesses this route. Improvements to this junction and associated road networks will be needed to reduce congestion and identify mitigation.

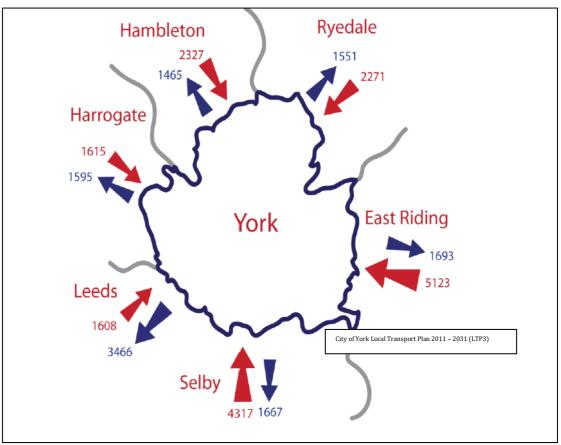


Figure 9 Weekday Journey Movements into York

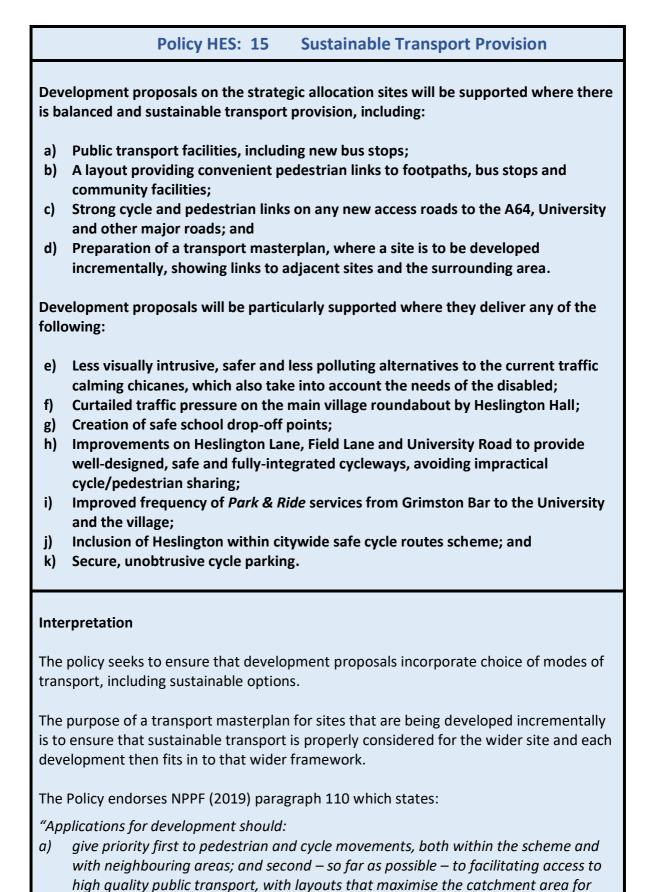
14.4.4 The above figure (based on 2001 Census and survey updates in 2009/10) shows the weekday journey-to-work movements. There is a large net inflow into York from the East Riding area. Factoring in the economic growth assumptions from the York Draft Local Plan, planned new house build to the East of York/Heslington and the increased student enrolment/research/Science Park activity that is forecast, it is clear that the Heslington area will face worsening traffic congestion.

14.5 <u>City of York Local Plan³</u>

- 14.5.1 The York Draft Local Plan proposal for substantial strategic housing on ST15 (see paragraph 5.1.5) acknowledges that a range of transport issues must be addressed. The York Draft Local Plan also seeks to promote "sustainable connectivity through ensuring new development has access to high quality public transport, cycling and walking networks". Developers, Highways England and CYC will be expected to fund these improvements to both public transport and the associated safe pedestrian/cycle routes to achieve this. Increased efforts are required to actively manage traffic growth. There is ample evidence to justify a safer and more secure layout of all routes in order to minimise conflicts between traffic, cyclists and pedestrians. Further cycle path development, which better links University of York campuses and improves safety on local routes, would be supported. Various cycle routes are incomplete or require impractical sharing between cyclists and pedestrians. The focus on cycling and pedestrians in the HPNP is to promote better health and well-being and sustainable travel options for all residents/users.
- 14.5.2 Where pedestrian and cycleway construction becomes part of any new development, routes should be wide enough to accommodate both pedestrians

and cycles independently. A specific example is the need to provide cycle and pedestrian routes alongside any roads linking ST15 to the A64 and the University. The small local roads connecting Heslington village must remain accessible for local farmers and businesses and so it is essential that this link road has no access to local roads. The construction of these new routes is the responsibility of Highways England in conjunction with CYC/developers.

14.6 Transport and Movement Policies



bus or other public transport services, and appropriate facilities that encourage public transport use;

- b) address the needs of people with disabilities and reduced mobility in relation to all modes of transport;
- c) create places that are safe, secure and attractive which minimise the scope for conflicts between pedestrians, cyclists and vehicles, avoid unnecessary street clutter, and respond to local character and design standards."

The policy should be applied with careful consideration of other policies in this plan, in particular design and natural environment policies.

Policy HES: 16 Vehicular and pedestrian traffic

Development proposals will be supported where access to the strategic allocation sites is provided to safely accommodate the traffic generated and avoid additional movements through Heslington village. Achieving this would involve:

- a) Providing the principal vehicular and pedestrian access from ST15 (Land West of Elvington Lane) to the A64; and
- b) Avoiding motor vehicle, cycle and pedestrian connections to local roads through Heslington village or to the access roads south of Heslington.

Interpretation

This policy seeks to ensure that the strategic allocation housing site (ST15) is fully served by a new principal access road to A64, bypassing the village and immediate locality to avoid any significant increase in traffic, which could cause significant harm in terms of road safety, congestion, local character and residential amenity, including the Tillmire SSSI.

Local roads that should not be linked in any way to the new strategic allocation sites include: Low Lane, Ox Close Lane, Common Lane, Long Lane and Langwith Stray. Full access from these existing roads to existing residents and visitors, businesses and farms must continue. These roads, which are narrow with limited passing places, must be kept clear of any major increase in vehicular or pedestrian traffic that would interfere with local businesses and farming activities.

Policy HES: 17 Traffic in Heslington Conservation Area

Development proposals will be supported where;

- a) Increase in traffic would cause no significant harm to the character or appearance of the Heslington Conservation Area, taking account of parking, movement and disturbance; and
- b) Associated highway improvements within the Heslington Conservation Area, preserve or enhance and cause no significant harm to the character or contribution made by the area.

Interpretation

This policy seeks to protect the Conservation Area status, road safety and amenity of residents without compromising the provision of flexible, sustainable transport solutions.

Where a development proposal will lead to significant harm, it must be demonstrated that substantial public benefit clearly outweighs that harm.

Policy HES: 18 Paths and Other Rights of Way

Development proposals will be supported where they:

- a) Do not obstruct or impinge on public footpaths, bridleways, cycleways or byways; and
- b) Preserve or enhance the distinctive character of nearby public footpaths, bridleways, cycleways and byways.

Interpretation

This policy protects the route of footpaths, bridleways, cycleways and byways. It seeks to reinforce bridleways, which are available only to walkers, cyclists and horse riders. It also ensures that the impacts of adjacent or nearby development proposals are carefully considered.

15 University of York

15.1 Purpose

- To enable the ongoing sustainable development of the University of York as a major educational, cultural, social and economic asset
- To support exceptional design and environmental quality, creating an environment with a distinctive sense of place, helping to attract students nationally and internationally
- To reconcile the development of the campuses with protection of the character, setting and amenities of Heslington village

15.2 Rationale and Evidence

15.2.1 Location

Situated approximately 2 miles south east of York city centre, the University of York is a strategically important site within the City of York, the North of England and internationally. Since it was founded in 1963, the University of York has become one of the UK's most successful universities. It comprises two campuses that occupy a 197 hectare parkland site on the edge of York, together with a number of properties in both York City centre and the village of Heslington which abuts the campuses. Outline planning permission for Heslington Campus East, 116 hectares, was approved in 2007 after a Public Inquiry.

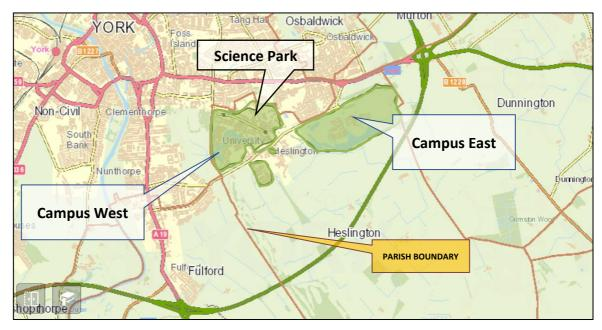


Figure 10 University of York Campuses

15.2.2 Campus functions/uses

A range of higher education and related uses are permitted on the two University campuses. The York Draft Local Plan³² confirms planning permission exists for the following:

³² York Draft Local Plan SECTION: 7 EDUCATION Para 7.1-12

- academic, teaching, research and continuing professional development uses
- housing for staff and students
- arts, cultural, sports and social facilities ancillary to higher education uses
- conferences
- knowledge based businesses including research led science park; and any other uses ancillary to the university including support services for the uses identified above

Also in the York Draft Local Plan consultation documents, it states that any development proposals for **Campus West** will be allowed within the following parameters:

- the developed footprint (buildings and car parking only) shall not exceed 23% of the total site area, unless for an agreed temporary period during the implementation of proposals;
- the heights of buildings shall be appropriate to their surroundings and not exceed the height of any adjacent mature tree canopies unless a greater height can be justified in relation to a proposed iconic or landmark building;
- the landscape is conserved and enhanced;
- general car parking (excluding accessible parking spaces) shall not exceed 1,520 spaces;
- maintenance of an adequate internal cycle and pedestrian network , which links to entrance points and bus stops; and
- the level of student housing capacity is retained at no less than 3,586 bed spaces unless the spaces are re-provided on Campus East.

In the York Draft Local Plan consultation documents, continuing development of University of York **Campus East** is supported alongside the expansion site at ST27 (University of York Expansion). Development will be permitted in accordance with the following parameters:

- the developed footprint (buildings, car parking and access roads) shall not exceed 23% of the 65ha area allocated for development;
- total car parking shall not exceed 1,500 spaces subject to reserved matters approval by the Council;
- the maintenance of a parkland setting;
- additional student housing shall be provided to cater for expansion of student numbers, which is clearly evidenced in terms of demand. Any additional student housing provision on Campus West (over and above the existing 3,586 bed spaces) shall be taken into account when assessing need; and
- an annual student accommodation survey shall be submitted to the Council.

Campus East and ST27 will, across both sites, deliver up to 25ha of B1b knowledge-based businesses, including research led science park uses identified in the existing planning permission for Campus East.

15.2.3 Key statistics³

A member of the Russell Group of UK Universities, the University plays a significant role in the economic and cultural life of the city and the region, generating around 2,780 direct University jobs and 3,700 indirect jobs (based on 2011/12 figures). (The latest figures from the University of York detailed in response to the Pre-Submission Consultation are 4,200 and 6,600).

In addition, the University contributes some £240m annually to the York economy. It continues to perform well, and is consistently one of the highest ranked universities nationally for teaching quality and research.

There are now over 30 academic departments and research centres and enrolment has expanded to over 20,000 students.

15.2.4 Future strategy³³

The University Strategy 2014-2020 states:

"We see ourselves as operating in a global environment, with important local and national responsibilities..."

Key objectives

To be a world leader in research To offer outstanding teaching and learning To offer all our students an outstanding and valuable experience

Enabling objectives

To be sufficiently large to be excellent, resilient and financially sustainable To be organised in the most efficient and effective way To work effectively with other organisations and stakeholders

15.2.5 Landscape setting

Both University campuses play an important part in the local environment and green infrastructure.

Campus East lake and grounds, also known as Heslington East (Site 1, para. 13.5) are essentially a parkland setting with extensive open spaces and lakes managed as an informal nature reserve and wildlife conservation area. Large parts of it enjoy significant public access, as do the modern sports centre and velodrome.

Campus West lake and grounds (Site 2, para. 13.5) is based around a central lake with associated green spaces running down to it and alongside it. This provides a pleasant working environment, green, permeable pedestrian and cycle routes between University Departments and Colleges and quiet paths and corners for relaxation and recreation. It also includes a number of properties in the Heslington village area and extensive sports facilities along Main Street [West]/Heslington Lane.

³³ https://www.york.ac.uk/about/mission-strategies/universitystrategy2014-2020/

15.2.6 Heritage assets

The University has an important role in managing the City's heritage assets. Of particular note are:

- Heslington Hall, Grade II* listed and its associated building structures originally constructed in 1568. Historic England List Entry Number: 1148497
- Central Hall. Historic England List Entry Number: 1456551
- Siwards How (an Anglo-Saxon burial mound) south east of the water tower on Heslington Hill. Historic England List Entry Number: 1015690.

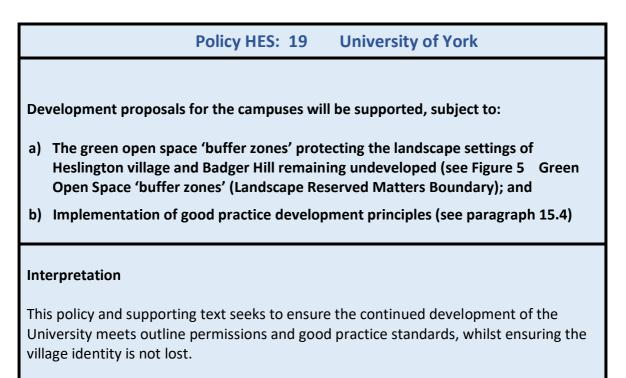
15.2.7 Transport and access

The University enjoys good access from major routes, is well-served by local bus connections and has an extensive cycle network. In addition to developing a Sustainable Transport plan the University carries out an annual survey of local traffic and parking surveys.

UoY Annual Transport Survey 2017 summary key points:

- Increase reported in the level of pedestrian, cycle and vehicle movements and bus trips, when compared to the 2016 data
- good pedestrian and cycle network within the campus and surrounding areas provides good connectivity
- The Sustainable Travel plan provides a commitment to reducing their impact upon the environment and local community underlined by numerous initiatives such as car sharing schemes, cycle and pedestrian schemes, free shuttle buses and discounted travel including rail
- 2017 survey data noted that the level of University-related traffic travelling through three key junctions identified that actual movement was higher than those predicted within the traffic model during both peak hours, therefore mitigation measures are required
- Analysis shows that the Grimston Bar/A64 junction has seen a particularly large increase in 2017 when compared to previous years. This will require further monitoring and if the mitigation threshold is exceeded during the 2018 then action would be required under Planning Condition 7 for the Campus East planning consent
- The on-street parking survey also identified that of the 13 zones surveyed, 9 breached the mitigation level

15.3 University of York Policy



15.4 University of York Good Practice Development Principles

15.4.1 Masterplanning

Development of the University sites should be guided by a comprehensive masterplan, which is likely to be reviewed and updated as necessary during the lifetime of this Neighbourhood Plan. This work should include consultation with the local community and when complete should accompany planning applications to help ensure that development is undertaken in a coordinated way.

15.4.2 Existing planning conditions

All reserved matter developments or new developments should adhere to the principles laid down in the conditions associated with the Secretary of State's decision dated 24th May 2007 reference 04/01700/OUT (and subsequently amended March 2016).³⁴ In addition to complying with the above permission, individual proposals should reference the Masterplan for Campus East and the Development Brief for Campus West where relevant.

15.4.3 Character

New development should complement the existing characters of the University campuses. The building, landscape and urban design character is based on the following positive aspects:

a) Extensive landscape setting, including lakes and water-courses;

³⁴ https://www.york.gov.uk/downloads/file/2550/decision_296961pdf

- b) Grouping of buildings to create enclosed courtyards;
- c) Free-standing buildings with a strong sculptural quality (such as Central Hall);
- d) Good pedestrian permeability, which may include access through building complexes and courtyards; and
- e) Buildings with a diversity of styles representing the different periods in which they were built.

Development should complement the high quality landscape and water setting, including retention and incorporation of landscape, trees and plants, and wildlife habitats. Where appropriate, Sustainable Urban Drainage Systems should be incorporated into development.

15.4.4 Historic buildings

Development should complement the existing historic buildings and their setting. Where appropriate, new development should complement, but not imitate, these historic buildings. Imitation is especially harmful to the setting of listed buildings, which must retain distinctive and individual identity.

15.4.5 Permeability and movement

Pedestrian convenience and safety should be a priority in the design of new development. The masterplan should indicate footpaths through and around the campuses and ensure that new development provides a safe, attractive, permeable and convenient environment for pedestrians. This should include easy access to surrounding public transport facilities.

Cycle facilities should be provided, with secure cycle parking and good links to the surrounding neighbouring areas. Bus services and highways should be carefully integrated into the campuses, recognising that they are not just about transport, but also form part of the public realm.

Vehicular traffic resulting from University growth and other developments should be routed to avoid adversely impacting on the Heslington Conservation Area or any residential streets in the immediately locality.

15.4.6 Design quality

Achievement of superior, well-designed solutions will be welcomed in particular, in line with Paragraphs 124-131 of the NPPF (2019), and whilst stylistic preferences are subjective, there are ways of assessing architectural quality. These include:

- a) An understanding of the underlying principles of the architectural language being used, rather than just imitation of surface features;
- b) Use of durable and authentic materials, traditional or modern (e.g. not plastic or synthetic versions of traditional materials);
- c) Attention to detail. This is not necessarily about applied or decorative detail, but the rigour and attention paid to the design and form of the construction, building elements, joints between materials and finishes;
- d) Active frontages, to create a positive interaction between the building and the surroundings;
- e) Bespoke, site-specific design, with particular encouragement to distinctive, creative or innovative design solutions; and

 f) Design review arrangements, which if used as early as possible in the evolution of schemes, are of particularly benefit for significant projects. Design of developments can be improved by engaging the local community as well as independent design advice and review processes.

15.4.7 Design and Access Statement

Design and Access Statements supporting future planning applications should set out how development proposals address the requirements of the policy, including these Good Practice Development Principles.

16 Community Actions

Community actions are designed to complement the HPNP policies and address matters raised in the consultation which are not covered within the remit of land-use planning.

HES: CA1 Signage, Street Furniture and Lighting in the Conservation Area

Where new signage or street furniture is proposed it should seek to:

a) Reflect local materials and features evident in the immediate surrounding area.

Where new lighting is proposed it should be designed to:

- b) Avoid intruding into areas where darkness is a characteristic of the village; and
- c) Minimise impacts on adjacent rural habitats and wildlife.

Interpretation

- All road and business signage should be of a type that blends into the environment and is sensitive to the Conservation Area, consistent with statutory requirements and the need to reinforce the current village landscape
- A consistent and high quality design theme for street lamps, waste bins, benches, etc. should be maintained throughout the village
- Any advertising or signage should respect the context of the village. It should be low key (colour, size and lighting) and in keeping with a rural Conservation Area
- Care should be taken in the siting and design of bus shelters to ensure that they are appropriate to the historic setting
- Whilst advertisements play an important role in promoting economic vitality, and where well designed, they can make a positive contribution to the street scene. A proliferation of signs can be unsightly, distracting and damaging to the appearance of the area
- Lighting should respect the rural area and particularly the Conservation Area, maintaining dark skies and minimising light pollution. See: Institute of Lighting Professional Guidance: https://www.theilp.org.uk/documents/obtrusive-light/
- Obtrusive and excessive security lighting should not be permitted

The York Draft Local Plan Policy D2: Landscape and Setting states:

"Development proposals will be encouraged and supported where they:

• conserve and enhance landscape quality and character and make a positive contribution to the character of streets, spaces and other landscapes

Elements such as street layout, architecture, materials, gardens, forecourts, verges, incidental spaces, village greens, boundary treatments, trees and other vegetation, **lighting** and **street furniture** can considerably influence landscape quality."

HES: CA2 Building and Landscape Character

A policy for long-term planting of trees, where appropriate, should be encouraged to replace those that will eventually become too old and unsafe.

Access for walkers, bird watchers, horse riders and those who appreciate the countryside should be maintained.

Interpretation

The York Draft Local Plan Policy D2: Landscape and Setting states:

"Development proposals will be encouraged and supported where they:

• conserve and enhance **landscape quality** and character and make a positive contribution to the character of streets, spaces and other landscapes

Elements such as street layout, architecture, materials, gardens, forecourts, verges, incidental spaces, village greens, boundary treatments, **trees and other vegetation**, lighting and street furniture can considerably influence landscape quality."

HES: CA3 Elvington Airfield

Future development proposals for the airfield and operations at Elvington should <u>not</u> be consented to by CYC, or even considered, without there first being in place a masterplan or design statement for any airfield operations development. This should set any proposal in its wider context and identify its long-term objectives so that it can be subjected to a public consultation process.

Interpretation

Large parts of the airfield are designated within York Draft Local Plan Policy SS13: Land West of Elvington Lane.

However should an adopted Local Plan not include Policy SS13 then the above will apply.

17 Glossary of terms

17.1 <u>Acronyms</u>

CYC	City of York Council
ha	Hectare
HCCA	Heslington Conservation Area Appraisal
HMOs	Houses in Multiple Occupation
HPNP	Heslington Parish Neighbourhood Plan
LDV NNR	Lower Derwent National Nature Reserve
LTP3	Local Transport Plan (for York, 2011-2031)
NP	Neighbourhood Plan
NPPF (2019)	National Planning Policy Framework February 2019
OAN	Objective Assessment of Housing Need
Ramsar	Wetland site of international importance
RSS	Regional Spatial Strategy
SAC	Special Area of Conservation
SBD	Secured by Design
SHMA	Strategic Housing Market Assessment
SINC	Site of Importance for Nature Conservation
SPA	European Special Protection Area
SSSI	Site of Special Scientific Interest
UoY	University of York
VDS	Heslington Village Design Statement
YSPL	York Science Park Ltd.