

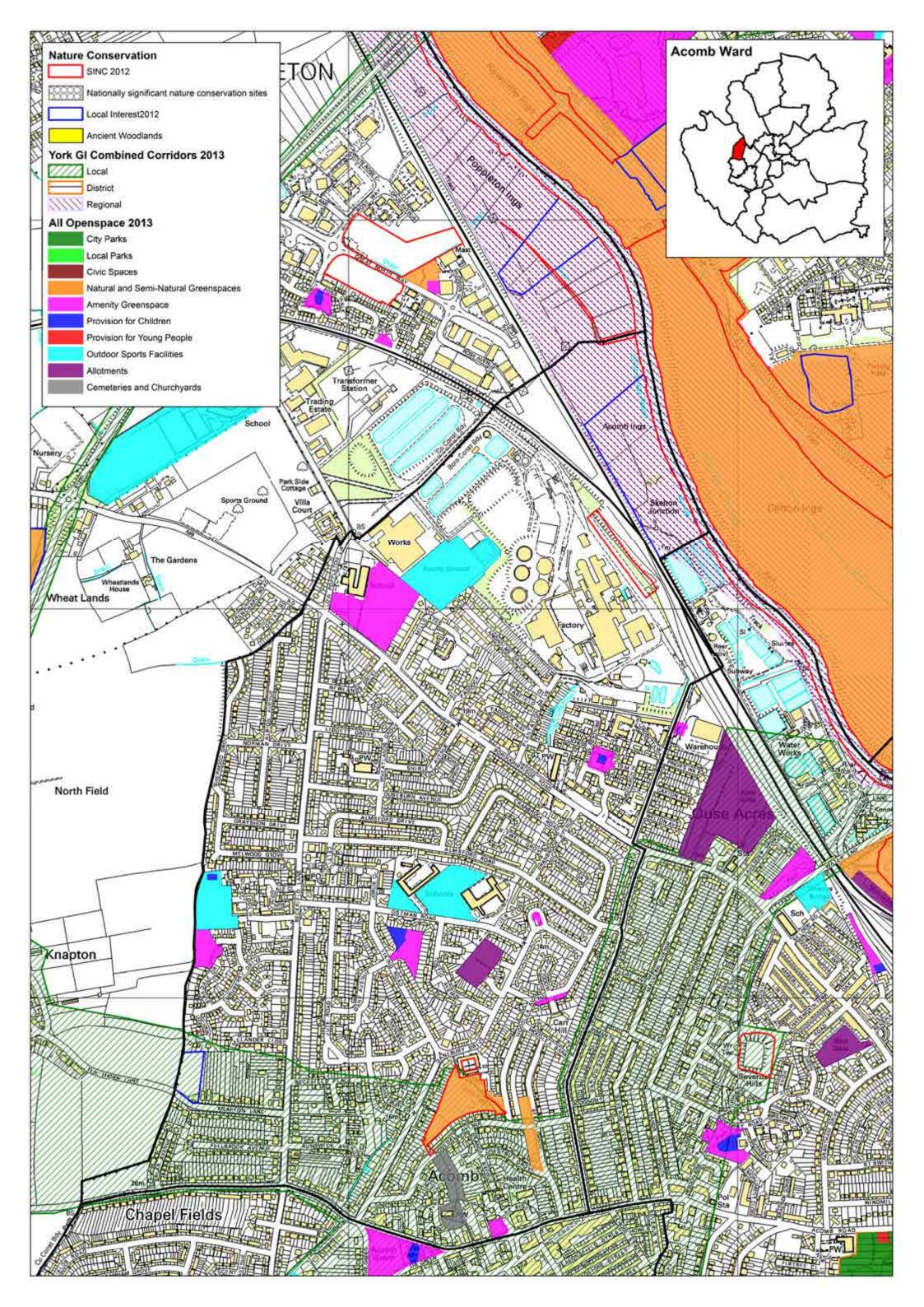
Appendix D Ward Profiles

Acomb Ward

Population (2011)	8,604 (1,652 [19.2%] under 16)				
		[approx. 2,200 residents]) and former	ith the re-development of the British Sugar sports ground at Millfield Lane (308		
Open Space (ha) by Type	Type of Greenspace	In-principle Surplus/Deficit against 2008 standard	Significant potential compensatory provision in adjacent wards		
	Parks and Gardens 0ha	-1.55ha	Holgate Ward (West Bank Park); Skelton, Rawcliffe & Clifton Ward (Clifton Park)		
	Natural & Semi-Natural 2.21ha	-16.12ha	Ouse corridor; Micklegate Ward (Hob Moor)		
	Amenity 4.28ha	-8.20ha	Skelton, Rawcliffe & Clifton Ward (Clifton Ings)		
	Children 3 facilities (0.24ha)	-1 facility			
	Teenagers 4 facilities	-2 facilities			
	Outdoor Sports 5.62ha	-9.70ha			
	Allotments 0.77ha	-1.73ha	Holgate ward		
Appraisal	The ward is predominantly residential in character with the former British Sugar site to the north which is scheduled for redevelopment. The dense character of development means that greenspace provision is limited in quantity. However, the ward's proximity to the River Ouse corridor provides an important recreational resource.				
	A potential regional biodiversity corridor has been identified running through the densely developed south of the ward from the Ouse to open countryside immediately to the west.				
	The character of the ward is aligned with that of Westfield, Holgate Micklegate and Dringhouses & Woodthorpe wards ('Urban West') and partly shares provision with these wards. Notwithstanding the in-principle deficits across all categories of greenspace, the proximity to significant sites in adjacent wards means that this is compensated for to a degree, although provision for children, young people and outdoor sports is a potential issue.				
	Re-development of the British Sugar site and the Millfield Lane site will potentially increase the population of the ward by around 3,000 (a 35% increase), which will require provision to current standards as a starting point, as well as potentially compensatory provision for existing deficiencies (such as allotments). However, the case for the provision of formal parks and gardens is not strong given the proximity of natural/semi-natural and amenity greenspace.				



Site ID	Site Name	Туре	Size
265	Allotment Gardens off Danebury Drive	Allotments	0.772
263	Land Off Prestwick Court	Amenity Greenspace	0.515
264	Viking Road AGS	Amenity Greenspace	0.498
353	Land Off York Road	Amenity Greenspace	0.181
507	The Manor C of E Secondary School	Amenity Greenspace	2.608
680	Danebury Drive AGS	Amenity Greenspace	0.073
1002	Sovereign Park Estate AGS	Amenity Greenspace	0.310
1006	Woodlea Avenue AGS	Amenity Greenspace	0.098
29	Viking Road	Children's Play Area	0.166
1001	Sovereign Park Estate CYP	Children's Play Area	0.038
2099	Play Area Off Beckfield Lane	Children's Play Area	0.041
266	Fishponds Wood	Natural and semi natural	1.629
267	Land Off Beech Grove	Natural and semi natural	0.226
268	Land off Beech Grove/ Chestnut Grove	Natural and semi natural	0.351
85	Craven sports ground	Outdoor Sports Facility	2.596
500	Carr Infant and Junior School	Outdoor Sports Facility	1.808
501	Northfield School	Outdoor Sports Facility	1.216
265	Allotment Gardens off Danebury Drive	Allotments	0.772

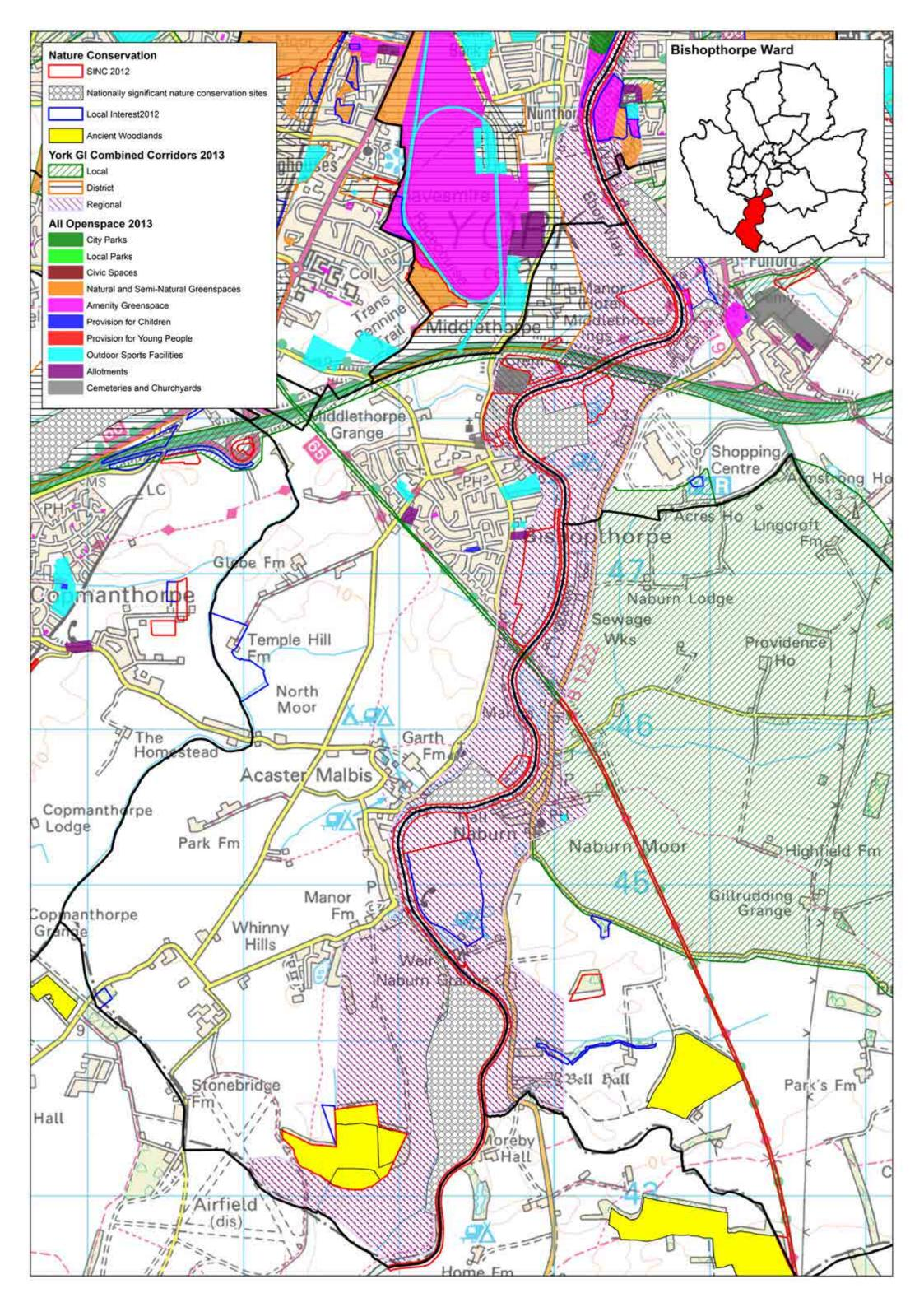




Bishopthorpe Ward

Population (2011)	3,906 (644 [16.5%] under 16)	
	No significant change is envis	saged over the next 20 years.	
Open Space (ha) by Type	Type of Greenspace	In-principle Surplus/Deficit against 2008 standard	Significant potential compensatory provision in adjacent wards
	Parks and Gardens Oha	-0.70ha	
	Natural & Semi-Natural 0ha	-8.32ha	Dringhouses Ward (Hob Moor)
	Amenity 0.11ha	-5.55ha	Micklegate Ward (Micklegate Stray/Knavesmire)
	Children 1 facility (0.23ha)	-1 facility	
	Teenagers 0 facilities	-1 facility	
	Outdoor Sports 3.72ha	-3.23ha	
	Allotments 1.44ha	+0.31ha	
Appraisal	Provision is concentrated in E in respect of general amenity provides an important amenit	Bishopthorpe to the north of the ward. and children's/teenage provision. Mic	hough severed by the A64 ring road). A

Site ID	Site Name	Туре	Size
341	Allotment Gardens, off Appleton Road	Allotments	0.813
765	Acaster Lane Allotments	Allotments	0.624
342	Land off Maple Avenue	Amenity Greenspace	0.109
343	Keble Park North	Children's Play Area	0.233
107	Sports Ground off Acaster Lane	Outdoor Sports Facility	0.331
498	Bishopthorpe C of E Junior School	Outdoor Sports Facility	0.826
595	Sports Ground off Ferry Lane and Acaster Lane	Outdoor Sports Facility	2.568





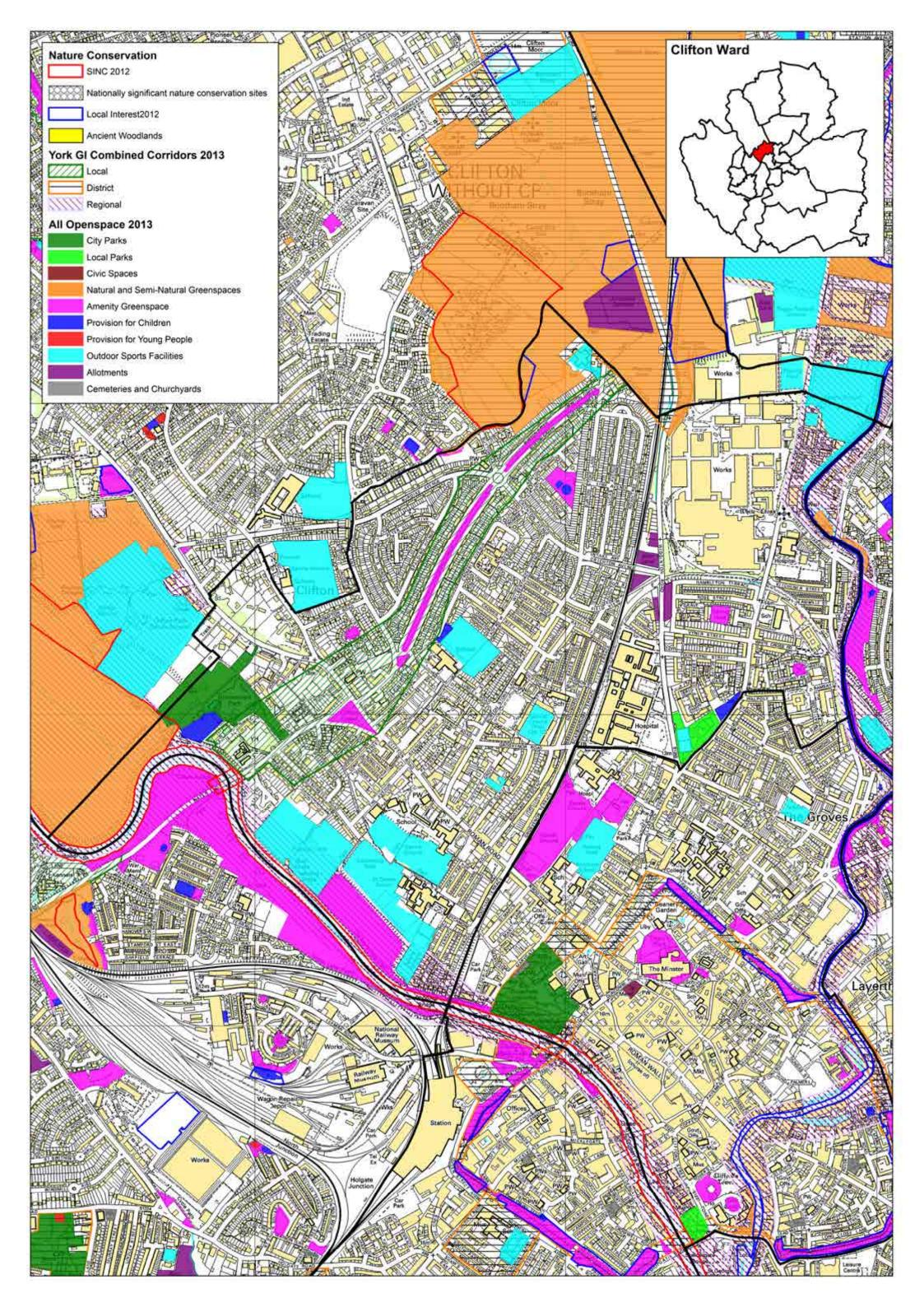
Clifton Ward

Population (2011)	13,548 (2,153 [15.9%] under A modest increase in popula	,	ork Central: 130 dwellings, 299 residents).
Open Space (ha) by Type	Type of Greenspace	In-principle Surplus/Deficit against 2008 standard	Significant potential compensatory provision in adjacent wards
	Parks and Gardens 5.47ha	+3.03ha	
	Natural & Semi-Natural 10.50ha	-18.36ha	Holgate Ward (Clifton Ings); Skelton, Rawcliffe & Clifton Without Ward (Bootham Stray)
	Amenity 7.88ha	-11.76ha	Holgate Ward (Clifton Ings); Skelton, Rawcliffe & Clifton Without Ward (Bootham Stray)
	Children 5 facilities (1.23ha)	-2 facilities	
	Teenagers 0 facilities	-3 facilities	
	Outdoor Sports 17.75ha	-6.37ha	Skelton, Rawcliffe & Clifton Ward
	Allotments 1.02ha	-2.91ha	
Appraisal	and natural/semi-natural gree	enspace, whilst being deficient in the pr	oviding locally important parks and gardens rovision of children's, teenagers', outdoor rious compensatory provision in adjacent

Site ID	Site Name	Туре	Size
206	Allotments between Wigginton Road and Wigginton	Allotments	0.336
207	Allotments adjacent to Wigginton Road	Allotments	0.111
208	Allotment Gardens, South of Crichton Avenue	Allotments	0.166
209	Allotments North Crichton Avenue/adjacent to railw	Allotments	0.282
210	Allotments off Wigginton Road	Allotments	0.127
213	AGS between Burton Stone Lane and Burrill Avenue	Amenity Greenspace	0.576
243	Clifton Green AGS	Amenity Greenspace	0.638
245	Land in middle of Hudson Crescent	Amenity Greenspace	0.144
246	Land adjacent to Kingsway North	Amenity Greenspace	2.082
458	Vyner Street and Rose Street AGS	Amenity Greenspace	0.331
611	The Esplanade	Amenity Greenspace	3.789
697	Water Lane AGS	Amenity Greenspace	0.104
709	Huntington Mews AGS	Amenity Greenspace	0.143
936	Axcent Site	Amenity Greenspace	0.008
937	Archer Close AGS	Amenity Greenspace	0.066
14	Ashton Avenue Play Area	Children's Play Area	0.088
16	Clarence Gardens Play Area	Children's Play Area	0.248



28	Kingsway Play Area	Children's Play Area	0.132
33	The Homestead (Playground)	Children's Play Area	0.722
2104	Burton Stone Lane Playbuilder	Children's Play Area	0.042
598	The Homestead	City Park	4.467
216	Clarence Gardens	Local Park	1.004
575	Bootham Stray	Natural and semi natural	4.951
577	Clifton Backies	Natural and semi natural	0.210
2079	Rawcliffe Meadows Countryside/Clifton Ings	Natural and semi natural	5.342
98	Sports Ground, east of Haxby Road	Outdoor Sports Facility	2.079
99	Clarence Gardens Bowling Green	Outdoor Sports Facility	0.293
117	Clifton Park	Outdoor Sports Facility	0.038
196	Bowling Green adjacent to Haxby Road.	Outdoor Sports Facility	0.158
475	St Peters School	Outdoor Sports Facility	7.496
476	Queen Anne School	Outdoor Sports Facility	4.258
478	Linton Lodge (St Peters School)	Outdoor Sports Facility	0.159
479	Burdyke County Infants School	Outdoor Sports Facility	0.530
480	Clifton Green Junior School	Outdoor Sports Facility	1.923
481	Ebor School (Bootham Junior School)	Outdoor Sports Facility	0.015
700	Grosvenor Road Football Pitch	Outdoor Sports Facility	0.802

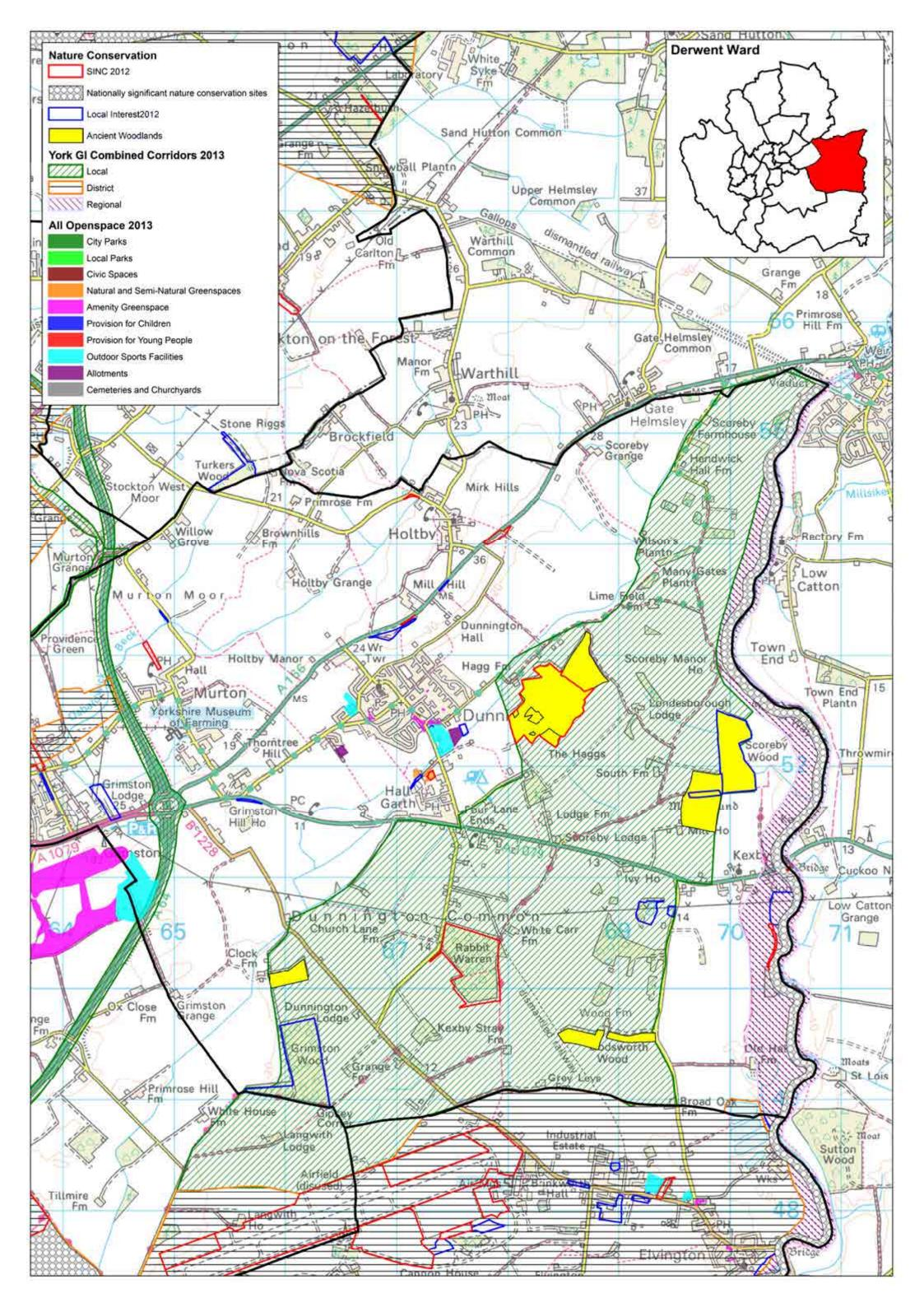




Derwent Ward

Population (2011)	3,627 (634 [17.5%] under 16)		
	No significant change in popul	ation is expected over the plan period	l.
Open Space (ha) by Type	Type of Greenspace	In-principle Surplus/Deficit against 2008 standard	Significant potential compensatory provision in adjacent wards
	Parks and Gardens Oha	-0.65ha	
	Natural & Semi-Natural 44.81ha	37.08ha	
	Amenity 2.53ha	-2.73	
	Children 1 facility (0.08ha)	-1 facility	
	Teenagers 0 facilities	-1 facility	
	Outdoor Sports 14.89ha	+8.43ha	
	Allotments 2.22ha	+1.17ha	
Appraisal	concentrated in Dunnington w There is no ready access to p	res characteristics with Wheldrake Wa here there is modest under-provision rovision in adjacent wards. A significal I significance where there is also an e	across all categories except allotments. nt proportion of the ward is identified as a

SiteID	Site Name	Туре	Area
759	Pit Lane Allotments	Allotments	0.820
760	Off Intake Lane Allotments	Allotments	1.404
292	AGS off Common Road	Amenity Greenspace	0.308
293	Land Off Common Road	Amenity Greenspace	0.321
294	The Green Off Intake Lane	Amenity Greenspace	0.347
296	Roundabout on Manor Drive	Amenity Greenspace	0.248
1012	Undercroft AGS	Amenity Greenspace	0.054
1013	Ox Calder Close AGS	Amenity Greenspace	0.062
1014	Julias Garden AGS	Amenity Greenspace	0.054
2121	University Camps - AGS	Amenity Greenspace	1.141
44	Playground on land to the east of Common Road	Children's Play Area	0.077
1011	Intake Lane / Hagg Lane	Natural and semi natural	43.515
2045	Hassacar Local Nature Reserve	Natural and semi natural	1.291
430	Dunnington C of E Primary School	Outdoor Sports Facility	1.685
514	Sports Ground off Common Lane, Dunnington	Outdoor Sports Facility	3.896
2123	University of York Sports Village Outdoor provision	Outdoor Sports Facility	9.305





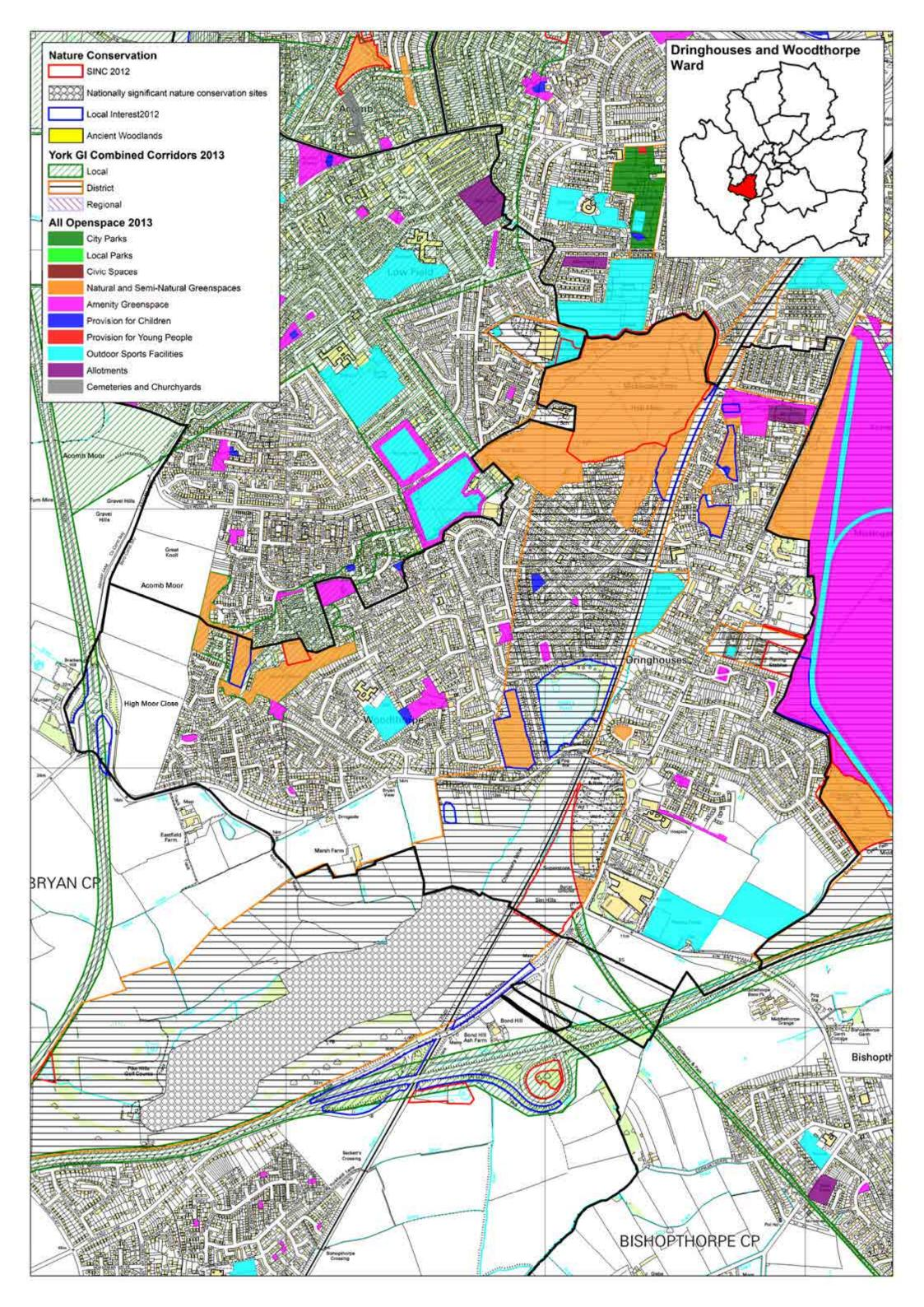
Dringhouses and Woodthorpe Ward

Population (2011)	11,084 (1,860 [16.8%] under 16)			
	A significant increase in population is expected over the plan period: 871 dwellings (2,003 residents)			
Open Space (ha) by Type	Type of Greenspace	In-principle Surplus/Deficit against 2008 standard	Significant potential compensatory provision in adjacent wards	
	Parks and Gardens Oha	-2.0ha	Holgate Ward (Westbank Park)	
	Natural & Semi-Natural 49.63ha	26.02ha		
	Amenity 7.03ha	-9.04ha	Micklegate Ward (Micklegate Stray)	
	Children 3 facilities (0.54ha)	-2 facilities		
	Teenagers 0 facilities	-2 facilities		
	Outdoor Sports 11.79ha	-7.94ha	Westfield Ward	
	Allotments 0.92ha	-2.29ha		
Appraisal		mixed level of provision, dominated by te for deficiencies in provision in other	Hob Moor and proximity to Micklegate categories of greenspace.	

SiteID	Site Name	Туре	Area
586	Tadcaster Road Allotments	Allotments	0.888
923	Allotments at York Racing Stables	Allotments	0.028
24	Foxwood Park	Amenity Greenspace	1.056
73	Girvan Close	Amenity Greenspace	0.341
316	Rec Ground between Summerfield Road and Glenriddin	Amenity Greenspace	1.138
318	Land between Herdsman Road and Wain's Grove	Amenity Greenspace	0.323
588	Mayfield Grove AGS	Amenity Greenspace	2.811
682	Coeside AGS	Amenity Greenspace	0.133
684	Dalmally Close AGS	Amenity Greenspace	0.049
685	Eason View AGS	Amenity Greenspace	0.068
686	Leven Road AGS	Amenity Greenspace	0.236
688	Hunters Way AGS	Amenity Greenspace	0.097
690	Bracken Road AGS (Knavesmire)	Amenity Greenspace	0.001



809	Hunters Way AGS	Amenity Greenspace	0.189
920	College Court AGS 1	Amenity Greenspace	0.204
921	AGS adjacent to Teachers Close	Amenity Greenspace	0.369
2064	Tadcaster Road AGS	Amenity Greenspace	0.011
2118	Acorn ARL Sports and Social Club - AGS	Amenity Greenspace	0.000
22	Leeside Play Area	Children's Play Area	0.254
34	Woodthorpe Rec Ground Playground	Children's Play Area	0.218
50	Mayfield Grove Playground	Children's Play Area	0.069
124	Askham Bog Nature Reserve	Natural and semi natural	0.003
313	Acomb Moor by Ashmeade Close	Natural and semi natural	0.490
314	Acomb Wood West Wood (Woodland Trust section)	Natural and semi natural	1.898
315	Acomb Wood East Wood	Natural and semi natural	4.307
325	Land at Aldersyde, Dringhouses and Woodthorpe	Natural and semi natural	0.316
328	Pond and adjacent land between Nelson's Lane and A	Natural and semi natural	1.621
350	Pond off Moor Lane (Chapmans Pond)	Natural and semi natural	2.696
624	Micklegate Stray	Natural and semi natural	36.909
689	Tadcaster Road Burial Ground	Natural and semi natural	0.344
1064	Mayfield Grove South NSN	Natural and semi natural	1.049
2085	Knavesmire NSN	Natural and semi natural	0.000
106	St Helen's Road Sports Ground	Outdoor Sports Facility	2.290
492	Hob Moor Community Primary	Outdoor Sports Facility	0.015
496	Woodthorpe Primary School	Outdoor Sports Facility	1.465
497	York Sixth Form College	Outdoor Sports Facility	7.906
922	Bowling Green at York Racing stables	Outdoor Sports Facility	0.111





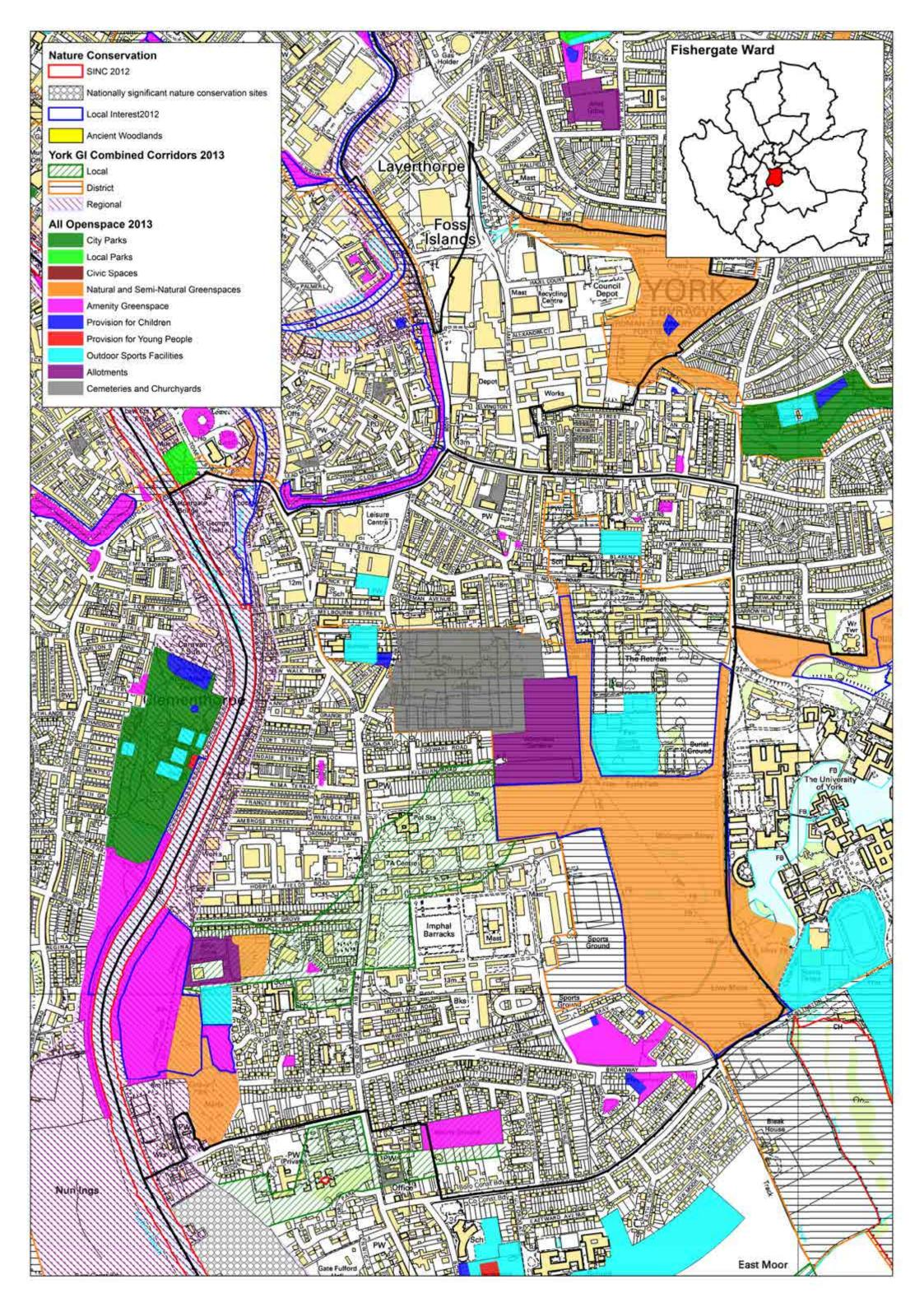
Fishergate Ward

Population (2011)	9,844 (1,264 [12.8%] under 16)			
	No significant change is envisaged over the next 20 years.			
Open Space (ha) by Type	Type of Greenspace	In-principle Surplus/Deficit against 2008 standard	Significant potential compensatory provision in adjacent wards	
	Parks and Gardens Oha	-1.77ha		
	Natural & Semi-Natural 31.27ha	+10.30ha		
	Amenity 11.26ha	-3.01ha		
	Children 4 facilities (0.34ha)	-1 facility		
	Teenagers 0 facilities	-2 facilities		
	Outdoor Sports 5.58ha	-11.94ha	Heslington Ward	
	Allotments 6.05ha	+3.20ha		
Appraisal	This is an urban ward with a complex pattern of provision dominated by Walmgate Stray. Gen- is reasonable across the majority of categories, with facilities in adjacent wards compensating			

Site ID	Site Name	Туре	Area
707	Fulford Cross Allotments	Allotments	1.210
719	Low Moor and District Allotments	Allotments	4.843
69	Fulford Cross	Amenity Greenspace	0.063
102	Sports Ground, Danum Road	Amenity Greenspace	1.492
334	Broadway AGS	Amenity Greenspace	0.363
335	Land off Broadway / Heslington Lane	Amenity Greenspace	0.137
717	Nicholas Gardens AGS	Amenity Greenspace	0.093
728	Broadway Grove AGS	Amenity Greenspace	0.109
830	Land between Broadway and Bray Road	Amenity Greenspace	1.982
925	AGS Wellington Street/Regent Street	Amenity Greenspace	0.014
926	AGS off Regent Street	Amenity Greenspace	0.040
927	AGS adjacent to Daysfoot Court	Amenity Greenspace	0.026
2030	Lawrence Square AGS	Amenity Greenspace	0.016



2032	Danesmead Meadow Amenity Space	Amenity Greenspace	0.694
2034	Alma Grove Amenity Area	Amenity Greenspace	0.078
2036	Danesmead AGS	Amenity Greenspace	0.078
2072	Love Lane AGS	Amenity Greenspace	6.074
2072	Love Lane AGS	Amenity Greenspace	0.000
21	Cemetery Road Play Area	Children's Play Area	0.126
71	Broadway Grove	Children's Play Area	0.150
2035	MOD Play Area	Children's Play Area	0.044
2060	Bray Road CYP	Children's Play Area	0.016
337	Land adjacent to Watertower	Natural and semi natural	0.004
552	Walmgate Stray	Natural and semi natural	26.720
1007	Fulford Cross Nature Reserve	Natural and semi natural	0.814
1009	Danesmead Meadow NSN	Natural and semi natural	1.603
1009	Danesmead Meadow NSN	Natural and semi natural	0.000
1010	Danesmead Meadow - Masts	Natural and semi natural	2.127
2070	Heslington Lane NSN	Natural and semi natural	0.000
103	Grounds of "The Retreat" outdoor sports facilities	Outdoor Sports Facility	3.016
452	Field between Nicholas Field and Blakeney Place	Outdoor Sports Facility	0.676
454	Fishergate County Primary School	Outdoor Sports Facility	0.358
455	St George's RC Primary School	Outdoor Sports Facility	0.753
708	Norway Drive OSF	Outdoor Sports Facility	0.778

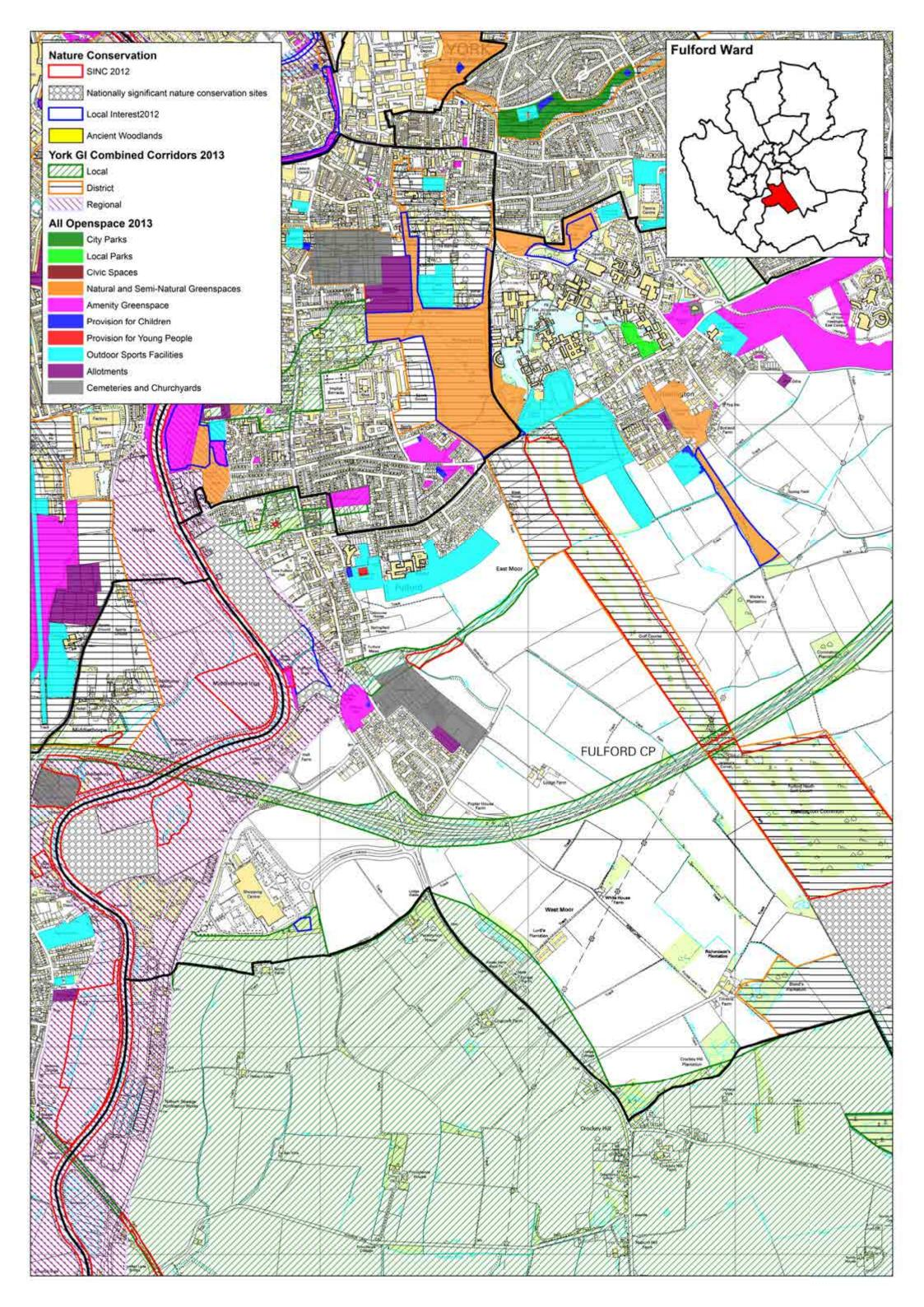




Fulford Ward

Population (2011)	2,785 (448 [16.1%] under 16) A proportionately high increase in population is expected over the plan period (700 dwellings, 1,610 residents consented).			
Open Space (ha) by Type	Type of Greenspace	In-principle Surplus/Deficit against 2008 standard	Significant potential compensatory provision in adjacent wards	
	Parks and Gardens Oha	-0.50ha		
	Natural & Semi-Natural 0.01ha	-5.92ha		
	Amenity 2.97ha	-1.07ha	Fishergate Ward (Walmgate Stray)	
	Children 2 facilities (0.17ha)	+1 facility		
	Teenagers 1 facility	0 facilities		
	Outdoor Sports 9.36ha	+4.40ha		
	Allotments 0.81ha	Oha		
Appraisal This is a suburban/semi-rural ward with a complex pattern of provision dominated by provision of the east. Generally, provision is reasonable across the majority of cate adjacent wards compensating for deficiencies. Significant population growth will require particularly for children/teenagers and outdoor sports.			e majority of categories, with facilities in	

Site ID	Site Name	Туре	Area
732	Cross Lane Allotments	Allotments	0.806
102	Sports Ground, Danum Road	Amenity Greenspace	0.121
556	Fulford Parish Councils 'Fordlands Road Playing Fi	Amenity Greenspace	2.359
2065	Fulford Parish Village Green	Amenity Greenspace	0.491
20	Playground between School Lane and Fulford School	Children's Play Area	0.117
40	Playground on land between Fordlands Road and A19	Children's Play Area	0.054
552	Walmgate Stray	Natural and semi natural	0.009
1010	Danesmead Meadow - Masts	Natural and semi natural	0.000
336	Fulford Parish Council's School Lane Recreation Gr	Outdoor Sports Facility	1.782
457	Fulford School Outdoor Sports Area	Outdoor Sports Facility	7.063
730	St Oswalds Primary School	Outdoor Sports Facility	0.513
2111	School Lane Youth Shelter	Young Person's Facility	0.179





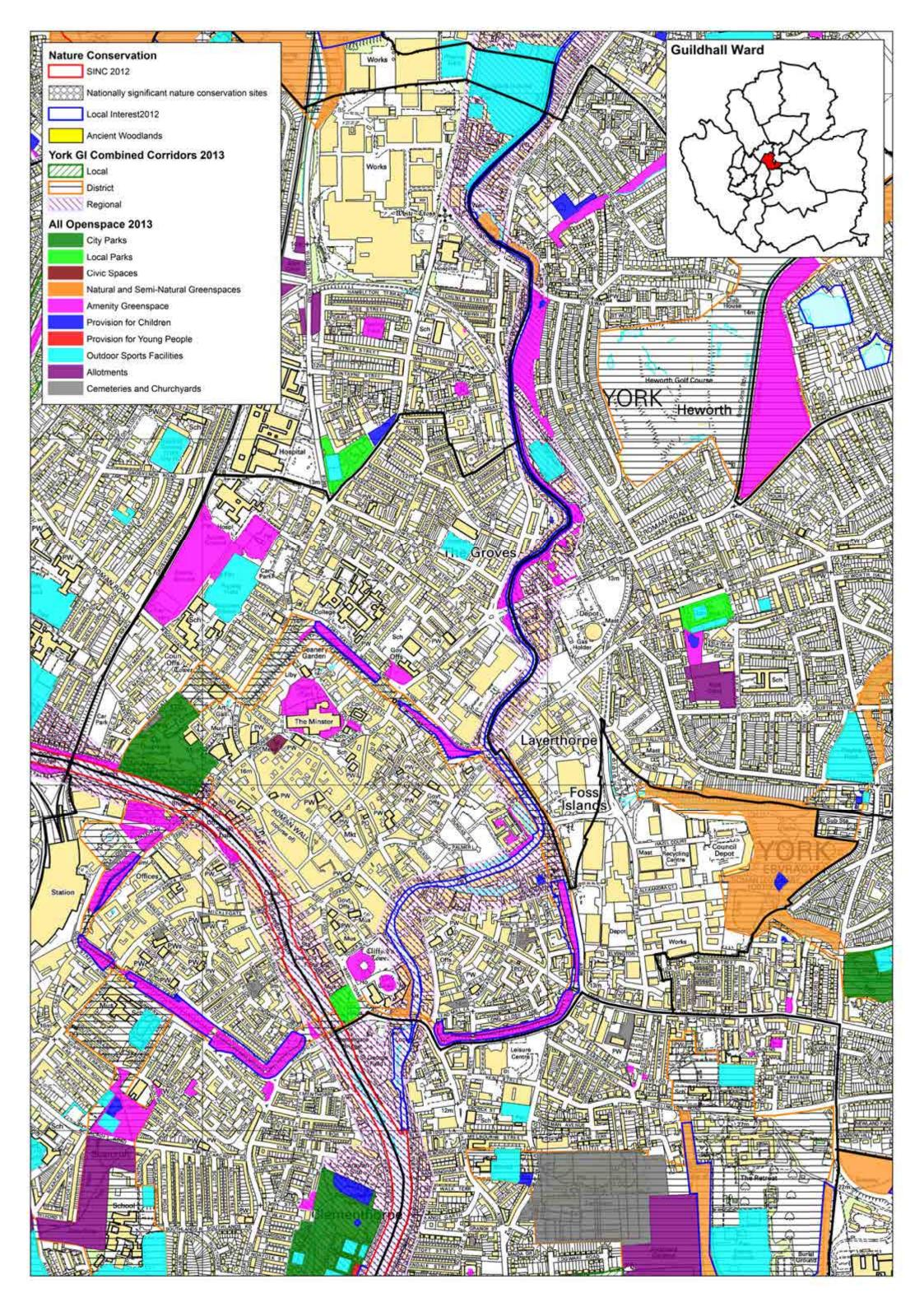
Guildhall Ward

Population (2011)	9,002 (756 [8.4%] under 16) No significant change in population is expected over the plan period.			
Open Space (ha) by Type	Type of Greenspace	In-principle Surplus/Deficit against 2008 standard	Significant potential compensatory provision in adjacent wards	
	Parks and Gardens 5.21ha	3.59ha		
	Natural & Semi-Natural 8.79ha	-10.38ha		
	Amenity 10.78ha	-2.27ha		
	Children 3 facilities (0.2ha)	-1 facility		
	Teenagers 0 facilities	-2 facilities		
	Outdoor Sports 2.21ha	-13.81ha		
	Allotments Oha	-2.61ha		
Appraisal	The nature of provision in this ward reflects its urban character as well as the unique historic City Centre and role of the Rivers Ouse and Foss as 'blue' corridors, to a degree compensa natural/semi-natural and amenity space. Equally, the relatively low proportion of children in application of City-wide standards.			

Site ID	Site Name	Туре	Area
115	Bootham Park	Amenity Greenspace	4.796
239	Land adjacent River Foss/Huntington Road	Amenity Greenspace	0.265
385	Land by York Minster	Amenity Greenspace	0.041
391	City walls adjacent to Lord Mayor's Walk	Amenity Greenspace	0.654
392	College Green adjacent to York Girls School	Amenity Greenspace	0.083
393	Land adjacent to Jewbury	Amenity Greenspace	0.625
401	York Castle	Amenity Greenspace	0.180
406	Land adjacent Red Tower/Foss Islands Road	Amenity Greenspace	0.493
408	Land adjacent to City Walls	Amenity Greenspace	0.327
418	Land adjacent to City Walls	Amenity Greenspace	0.765
420	Land adjacent to Lord Mayors Walk	Amenity Greenspace	0.290
424	Deans Park and Garden	Amenity Greenspace	1.258



400	01:00		0.460
426	Cliffords Tower AGS	Amenity Greenspace	0.468
611	The Esplanade	Amenity Greenspace	0.236
933	Foss View AGS	Amenity Greenspace	0.164
934	Adventurer's Court	Amenity Greenspace	0.064
935	Condwainer's Court	Amenity Greenspace	0.052
2066	Monkbridge Gardens AGS	Amenity Greenspace	0.016
18	St Nicholas Field Playground	Children's Play Area	0.129
404	Playground at Rosemary Place	Children's Play Area	0.061
928	Minster Engineering Play Area	Children's Play Area	0.014
282	Museum Gardens	City Park	4.391
282	Museum Gardens	City Park	0.000
390	Land by War Memorial	Civic Spaces	0.181
402	St Georges Field	Local Park	0.633
225	Tang Hall Beck/ St Nicholas Field	Natural and semi natural	8.491
228	Osbaldwick Beck, adjacent Beckside Gardens	Natural and semi natural	0.003
2026	Towers Street NSN	Natural and semi natural	0.297
460	Park Grove Primary School	Outdoor Sports Facility	0.431
462	Bootham School	Outdoor Sports Facility	1.774





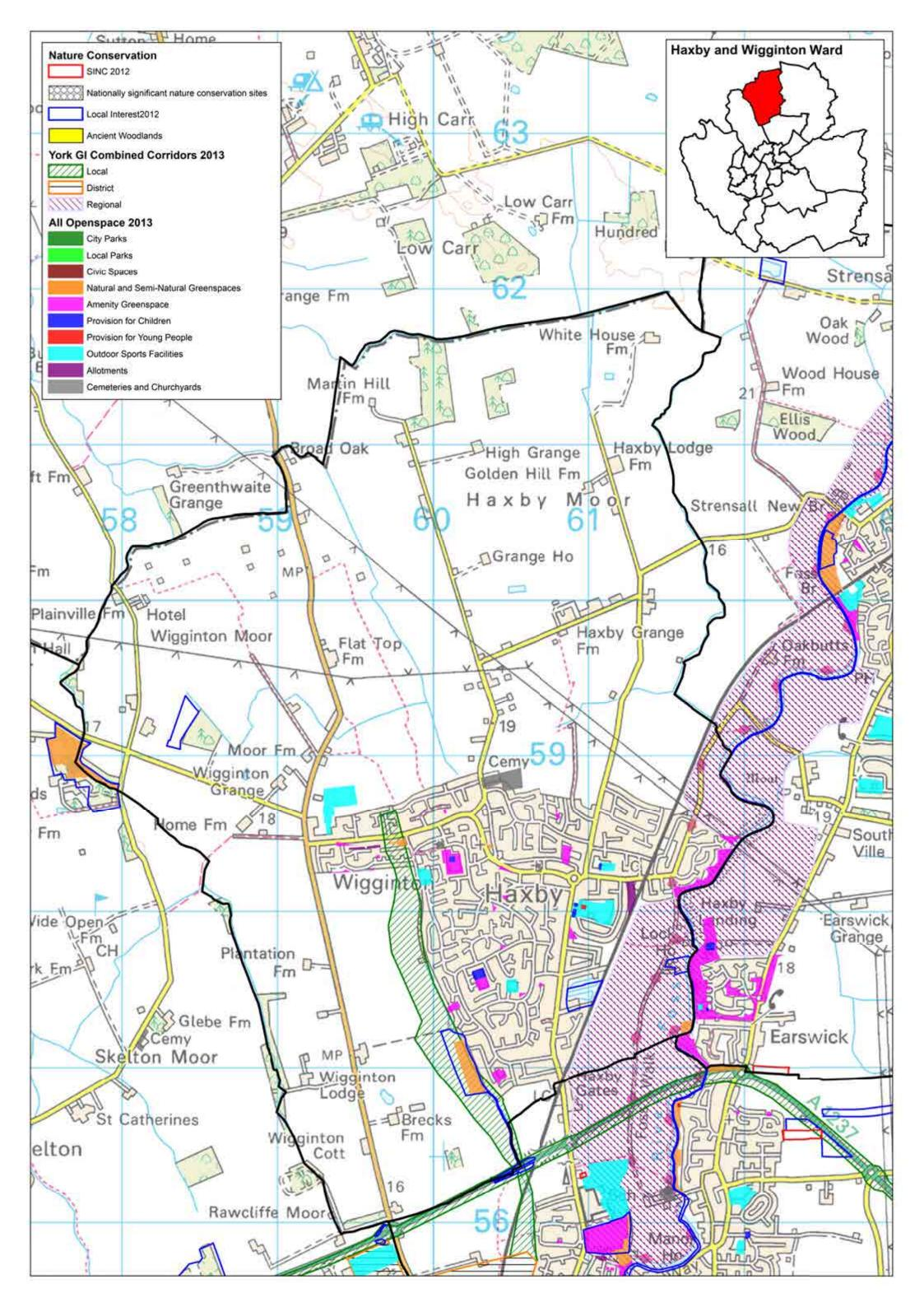
Haxby and Wiggington Ward

Population (2011)	12,038 (1,859 [15.44%] under 16) Development to the north of Haxby is proposed (747 dwellings; approx. 1,718 population)			
Open Space (ha) by Type	Type of Greenspace	In-principle Surplus/Deficit against 2008 standard	Significant potential compensatory provision in adjacent wards	
	Parks and Gardens Oha	-2.17ha		
	Natural & Semi-Natural 5.33ha	-20.31ha	Foss river corridor	
	Amenity 7.77ha	-9.69ha		
	Children 4 facilities (0.89ha)	-2 facilities		
	Teenagers 1 facility	-2 facilities		
	Outdoor Sports 8.53ha	-12.90ha		
	Allotments 1.20ha	-2.29ha		
Appraisal	teenagers and allotments. Prop deficits. Notwithstanding the pr		· · · · · · · · · · · · · · · · · · ·	

SiteID	Site Name	Туре	Area
160	Allotment Gardens, south of Station Road, Haxby	Allotments	0.922
2038	Mill Lane Allotments	Allotments	0.277
152	Land off Mill Lane	Amenity Greenspace	0.178
154	Church Field	Amenity Greenspace	1.376
155	Land off the village	Amenity Greenspace	0.135
156	Land off Mancroft and Hunters Close	Amenity Greenspace	0.578
157	Land between Old Dykelands and Broad Acres	Amenity Greenspace	0.349
158	Land between Eastfield Avenue and Sandringham Clos	Amenity Greenspace	0.602
161	Land between West Nooks and River Foss (Thornfield	Amenity Greenspace	2.422
733	Oaken Grove AGS	Amenity Greenspace	0.630
736	York Road AGS	Amenity Greenspace	0.242
737	Wheatfield Lane AGS	Amenity Greenspace	0.073



1015	Headlands	Amenity Greenspace	0.066
1016	Springwood	Amenity Greenspace	0.063
1017	Netherwindings AGS	Amenity Greenspace	0.399
1018	Coppice Close AGS	Amenity Greenspace	0.113
1019	Greenshaw Drive AGS	Amenity Greenspace	0.072
1020	Windhill AGS	Amenity Greenspace	0.082
1021	Church Lane AGS	Amenity Greenspace	0.145
1022	Westfield Grove AGS	Amenity Greenspace	0.048
2039	Lancar Close AGS	Amenity Greenspace	0.161
2040	Village Garth AGS	Amenity Greenspace	0.039
10	Land to South of Greenshaw Drive	Children's Play Area	0.131
46	Playground on land to east of York Road	Children's Play Area	0.201
808	Playarea at Ralph Butterfield School	Children's Play Area	0.069
2100	Mancroft Playbuilder Site	Children's Play Area	0.487
153	Wigginton Pond	Natural and semi natural	0.329
1027	Fosslands Development NSN	Natural and semi natural	0.518
2041	Haxby Pond NSN	Natural and semi natural	0.075
2068	Moorlands Nature Reserve	Natural and semi natural	1.470
2069	Haxby Woodland Trust NSN	Natural and semi natural	2.934
93	Wigginton Playing Field, off Mill Lane, Wigginton	Outdoor Sports Facility	3.497
159	Ethel Ward Memorial Playing Field	Outdoor Sports Facility	3.062
449	Wigginton County Primary School	Outdoor Sports Facility	0.836
450	Ralph Butterfield County Primary School	Outdoor Sports Facility	0.490
451	Headlands Primary School	Outdoor Sports Facility	0.643
2112	Youth Shelter on Land to the East of York Road	Young Person's Facility	0.096





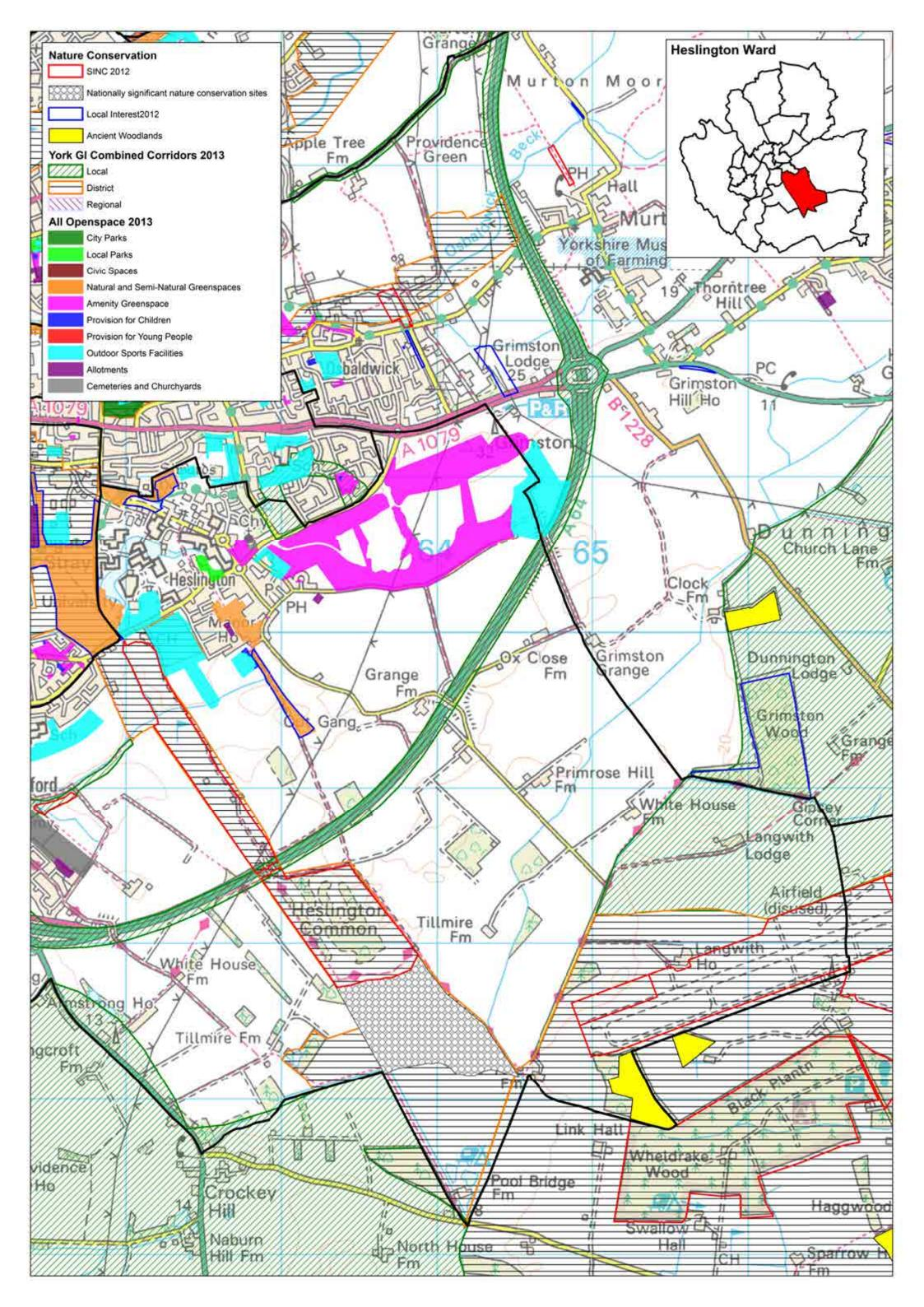
Heslington Ward

Population (2011)	4,792 (173 [3.61%] under 16)			
	Significant development is proposed at Holme Hill on the southern edge of the ward in the form of a free-standing settlement and a smaller development (total 5,791 dwellings; approx. 13,319 population).			
Open Space (ha) by Type	Type of Greenspace	In-principle Surplus/Deficit against 2008 standard	Significant potential compensatory provision in adjacent wards	
	Parks and Gardens 1.35ha	+0.49ha		
	Natural & Semi-Natural	4.49ha		
	Amenity 60.77ha	53.82ha		
	Children 1 facility (0.22ha)	-1 facility		
	Teenagers 0 facilities	-1 facility		
	Outdoor Sports 26.35ha	17.82ha		
	Allotments 0.58ha	-0.81ha		
Appraisal	The structure of the ward is currently dominated by the University with its large temporary whilst sports facilities appear to be in good supply, the extent of their access to the general determined. Development of a new settlement at Holme Hill will require tailored provision current provision in the ward, given its location south-east of the ring road.			

Site ID	Site Name	Туре	Area
726	Low Lane Allotments	Allotments	0.283
727	Allotments near Turner's Croft	Allotments	0.301
723	AGS near Hull Road	Amenity Greenspace	1.771
725	The Crescent AGS	Amenity Greenspace	0.067
1058	Village Green	Amenity Greenspace	0.034
2121	University Camps - AGS	Amenity Greenspace	58.900
2121	University Camps - AGS	Amenity Greenspace	0.001
41	Land to west of Boss Lane	Children's Play Area	0.215
81	Heslington Hall	Local Park	1.353
337	Land adjacent to Watertower	Natural and semi natural	4.447



552	Walmgate Stray	Natural and semi natural	0.021
558	NSN near Common Lane	Natural and semi natural	7.734
2070	Heslington Lane NSN	Natural and semi natural	2.495
429	Existing University of York Heslington Campus	Outdoor Sports Facility	4.678
555	Heslington Sportsfield	Outdoor Sports Facility	1.629
724	Lord Deramore's Primary School	Outdoor Sports Facility	2.069
724	Lord Deramore's Primary School	Outdoor Sports Facility	0.001
833	Existing University of York Heslington Campus	Outdoor Sports Facility	0.812
834	Playing field adjacent to Holmefield Lane	Outdoor Sports Facility	11.837
2123	University of York Sports Village Outdoor provisio	Outdoor Sports Facility	5.328





Heworth Ward

Population (2011)	pulation (2011) 13,725 (2,310 [16.83%] under 16)				
	No significant development is proposed.				
Open Space (ha) by Type	Type of Greenspace	In-principle Surplus/Deficit against 2008 standard	Significant potential compensatory provision in adjacent wards		
	Parks and Gardens 0.91ha	-1.56ha			
	Natural & Semi-Natural 5.86ha	-23.371ha	Fishergate Ward (Walmgate Stray)		
	Amenity 4.93ha	-14.97ha			
	Children 4 facilities (0.70ha)	-3 facilities			
	Teenagers 1 facility	-2 facilities			
	Outdoor Sports 9.13ha	-15.30ha			
	Allotments 4.74ha	+0.76ha			
Appraisal	categories of open space, ap	developed character of the ward, there part from provision for children and teer ely high proportion of under-16s.			

Site ID	Site Name	Туре	Area
221	Allotments off Sixth Ave / Fourth Ave	Allotments	1.418
711	Hempland Lane - Heworth Allotments - AGS	Allotments	3.319
180	South Beck between Byland Avenue and Birch Park	Amenity Greenspace	0.611
181	King George's Field	Amenity Greenspace	1.864
911	AGS Adjacent to Glen Park Playground	Amenity Greenspace	0.352
915	The Croft AGS 1	Amenity Greenspace	0.030
916	The Croft AGS 2	Amenity Greenspace	0.052
917	The Croft AGS 3	Amenity Greenspace	0.053
918	The Croft AGS 4	Amenity Greenspace	0.054
919	The Croft AGS 5	Amenity Greenspace	0.099
2066	Monkbridge Gardens AGS	Amenity Greenspace	1.257
2097	AGS adjacent to Pinsent Court	Amenity Greenspace	0.556
5	Monkton Road Play Area	Children's Play Area	0.113



6	Glen Gardens Playground	Children's Play Area	0.087
7	Tang Hall Community Centre Play Area	Children's Play Area	0.052
37	Arron Place, Dodsworth Field	Children's Play Area	0.040
57	Bell Farm Adventure Playground	Children's Play Area	0.405
187	Glen Gardens	Local Park	0.906
183	Tang Hall Beck, between Burnholme Lane and Bad Bar	Natural and semi natural	1.876
184	Burnholme Drive NSN	Natural and semi natural	0.677
185	Tang Hall Beck	Natural and semi natural	1.110
188	Land off Melrosegate/Starkey Crescent	Natural and semi natural	0.428
203	Nature Reserve opposite Yearsley Bridge	Natural and semi natural	0.282
204	Land adjacent River Foss / Montrose Avenue by Year	Natural and semi natural	0.261
225	Tang Hall Beck/ St Nicholas Field	Natural and semi natural	0.646
823	NSN in Hempland Lane Allotments	Natural and semi natural	0.245
2113	Hempland Lane NSN	Natural and semi natural	0.340
89	Glen Gardens - Bowling Green	Outdoor Sports Facility	0.129
91	Glen Gardens - Tennis Courts	Outdoor Sports Facility	0.188
98	Sports Ground, east of Haxby Road	Outdoor Sports Facility	0.135
182	Land adjacent to Hempland Primary School	Outdoor Sports Facility	0.032
215	York St John Uni All Weather Pitch	Outdoor Sports Facility	0.695
437	Burnholme Community College	Outdoor Sports Facility	5.971
439	Playing field, west of Melrosegate	Outdoor Sports Facility	1.810
710	Tennis courts, off East Parade	Outdoor Sports Facility	0.108
832	Tang Hall Community Centre Basketball Court	Outdoor Sports Facility	0.057
2107	Youth Shelter Arron Place	Young Person's Facility	0.001

