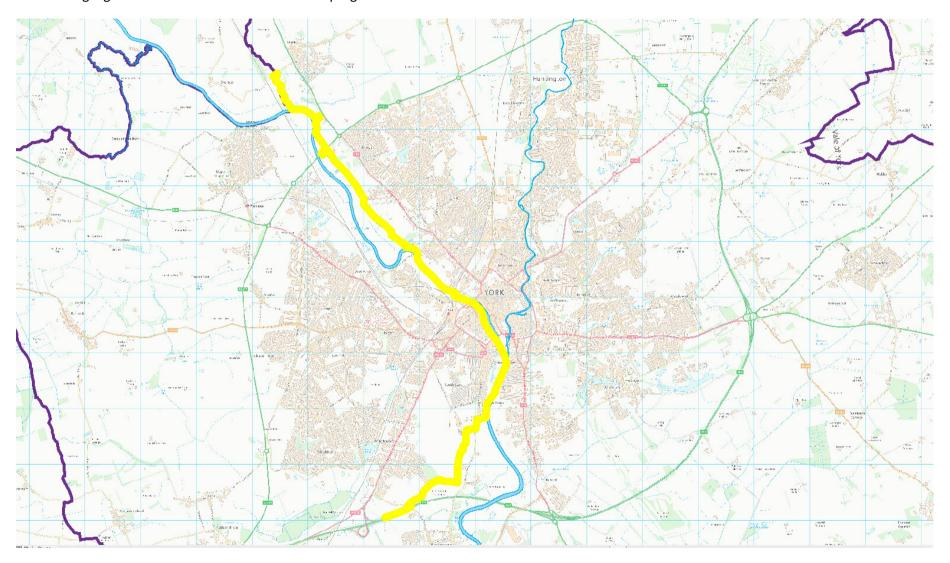
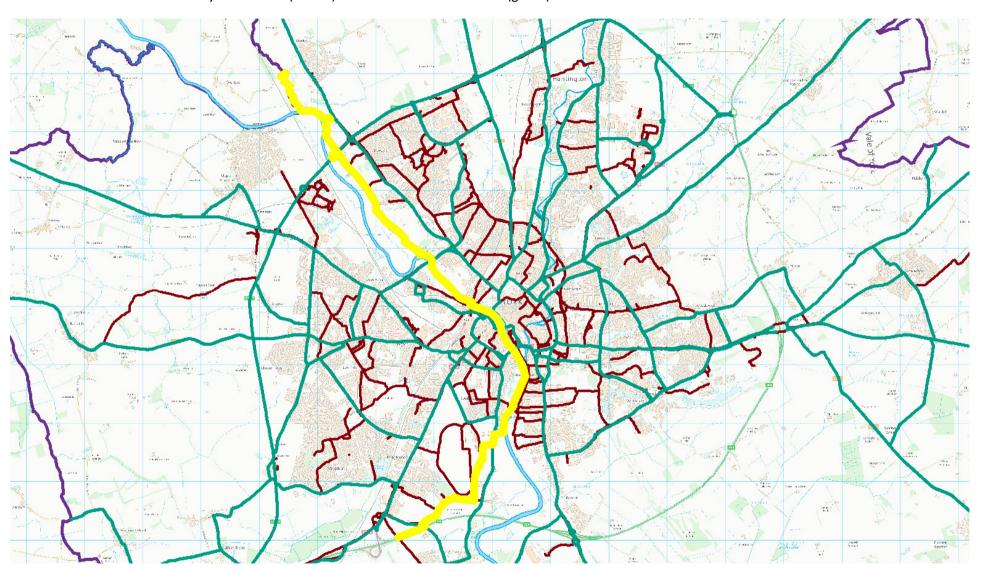


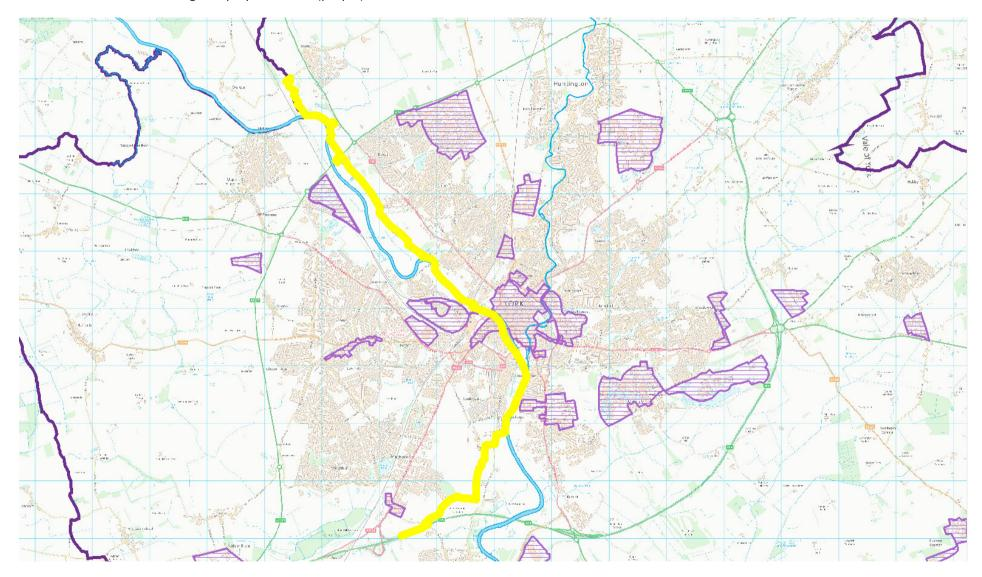
Route 65 highlighted to show the extent of the work programme in this bid



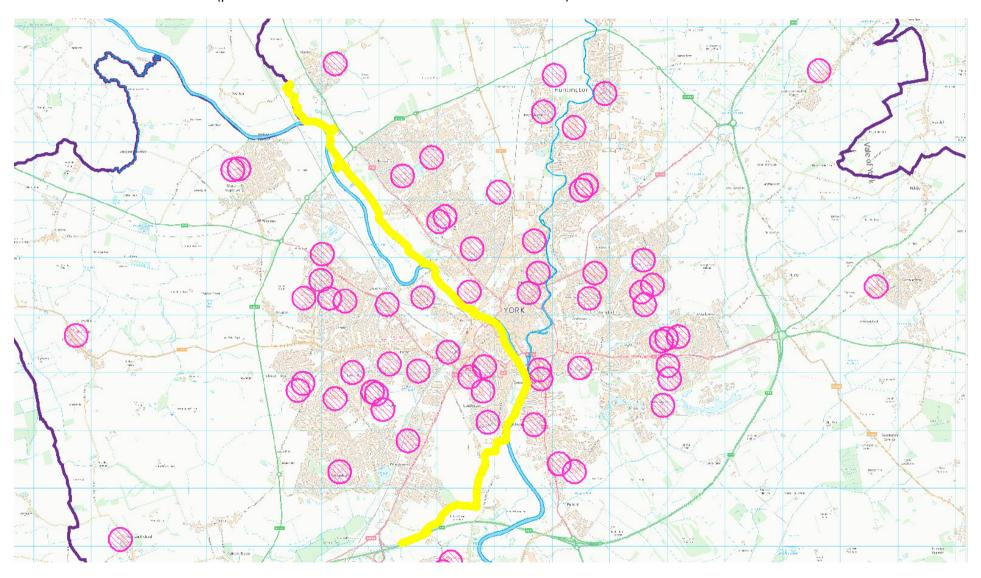
Route 65 association with wider cycle network (brown) and classified road network (green)



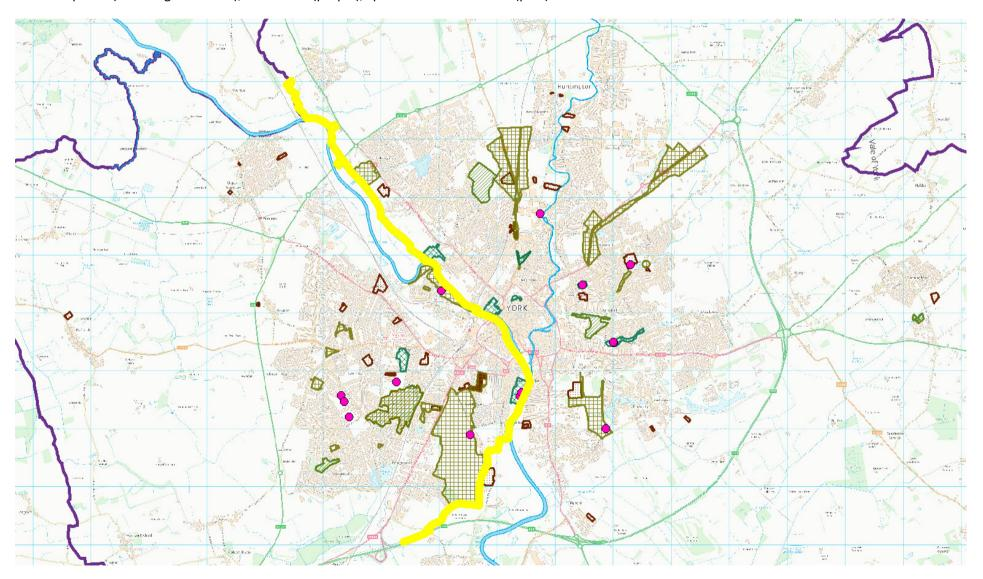
Route 65 association with large employment sites (purple)



Route 65 association with schools (pink – circles denote 200m buffer around each school site)



Route 65 association with formal parks and gardens (green diagonal hatch), informal spaces (green square hatch), Nature reserves (green diagonal line), lakes and ponds (blue diagonal hatch), allotments (purple), sports clubs and centres (pink)



Route 65 association with flood zone 3 (blue)

