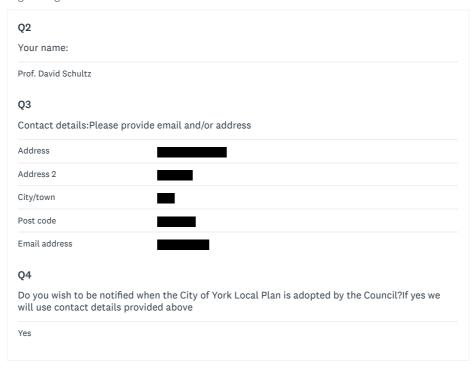


City of York Local Plan Modifications Consultation 2023

QUESTION SUMMARIES DATA TRENDS INDIVIDUAL RESPONSES All Pages ▼ Respondent #203 ▼ COMPLETE Started: Tuesday, March 21, 2023 10:48:28 AM Last Modified: Tuesday, March 21, 2023 11:00:15 AM 00:11:47 Time Spent: 86.29.168.138 IP Address: Page 1: Survey Information Do you confirm that you have read and understood the privacy notice? You must select 'Yes' in

Page 2: Register for consultation

order to take the survey.



Page 3: Your response

0.5

To which consultation document does this response relate? Please note, links shown beside each option are for associated documents.

Proposed Policy Map Modifications - link

Share Link COPY



SIGN UP FREE



To which section does this response relate?

Respondent skipped this question

Page 5: Section 2: Vision

Q7

To which modification does this response relate?

Respondent skipped this question

Page 6: Section 3: Spatial Strategy

Q8

To which modification does this response relate?

Respondent skipped this question

Page 7: Section 4: Economy and Retail

Q9

To which modification does this response relate?

Respondent skipped this question

Page 8: Section 5: Housing

Q10

To which modification does this response relate?

Respondent skipped this question

Page 9: Section 6: Health and Wellbeing

Q11

To which modification does this response relate?

 $\label{eq:Respondent} \textbf{Respondent skipped this question}$

Page 10: Section 7: Education

Q12

To which modification does this response relate?

Respondent skipped this question

Page 11: Section 8: Placemaking, Heritage, Design and Culture

Q13

To which modification does this response relate?

Respondent skipped this question

Page 12: Section 9: Green Infrastructure

COPY

459 responses

To which modification does this response relate?

Respondent skipped this question

Page 13: Section 10: Managing Development in the Green Belt

Q15

To which modification does this response relate?

Respondent skipped this question

Page 14: Section 11: Climate Change

Q16

To which modification does this response relate?

Respondent skipped this question

Page 15: Section 12: Environmental Quality and Flood Risk

Q17

To which modification does this response relate?

Respondent skipped this question

Page 16: Section 14: Transport and Communications

Q18

To which modification does this response relate?

 $\label{eq:Respondent} \textbf{Respondent skipped this question}$

Page 17: Section 15: Delivery and Monitoring

019

To which modification does this response relate?

Respondent skipped this question

Page 18: Proposed Policy Map Modifications

Q20

To which modification does this response relate?

PMM18 - St. Peter's School (Policies Map North) link

Page 19: New evidence documents

Q21

To which evidence document does this response relate?

 $\label{eq:Respondent} \textbf{Respondent skipped this question}$

Page 20: Comment Form

Q22

Do you support or object to the proposed modification(s)?

Object

Q23

If you object, please select your reason from the list below (select all that apply):

Not justified - i.e. there is no evidence to justify the modification

Q24

Please set out the reasoning behind your support or objection:Please note there is a 1000 character limit, therefore if your reason for support or objection is longer than this, please summarise the main issues raised.

This proposed policy is inconsistent with the 2021 document that spent 43 of 351 pages justifying the inclusion of the playing fields in the Green Belt. The proposed modifications are inconsistent with the goal to protect the setting and special character of historic towns. Removal of the Green Belt in this area risks urban sprawl on the open space by the river.

Powered by SurveyMonkey

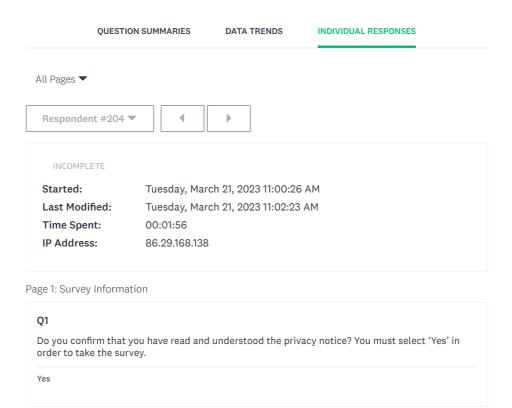
Check out our sample surveys and create your own now!



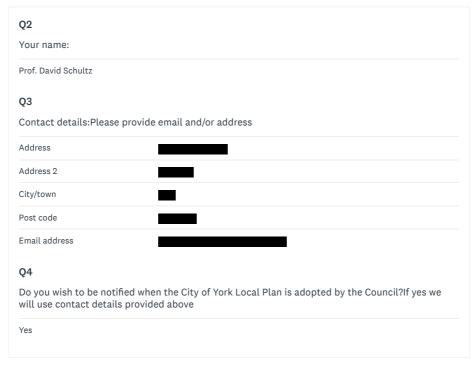




City of York Local Plan Modifications Consultation 2023



Page 2: Register for consultation



Page 3: Your response

0.5

To which consultation document does this response relate? Please note, links shown beside each option are for associated documents.

Proposed Policy Map Modifications - link



SIGN UP FREE



To which section does this response relate?

Respondent skipped this question

Page 5: Section 2: Vision

Q7

To which modification does this response relate?

Respondent skipped this question

Page 6: Section 3: Spatial Strategy

Q8

To which modification does this response relate?

Respondent skipped this question

Page 7: Section 4: Economy and Retail

Q9

To which modification does this response relate?

Respondent skipped this question

Page 8: Section 5: Housing

Q10

To which modification does this response relate?

Respondent skipped this question

Page 9: Section 6: Health and Wellbeing

Q11

To which modification does this response relate?

 $\label{eq:Respondent} \textbf{Respondent skipped this question}$

Page 10: Section 7: Education

Q12

To which modification does this response relate?

Respondent skipped this question

Page 11: Section 8: Placemaking, Heritage, Design and Culture

Q13

To which modification does this response relate?

Respondent skipped this question

Page 12: Section 9: Green Infrastructure

COPY

459 responses

To which modification does this response relate?

Respondent skipped this question

Page 13: Section 10: Managing Development in the Green Belt

Q15

To which modification does this response relate?

Respondent skipped this question

Page 14: Section 11: Climate Change

Q16

To which modification does this response relate?

Respondent skipped this question

Page 15: Section 12: Environmental Quality and Flood Risk

Q17

To which modification does this response relate?

Respondent skipped this question

Page 16: Section 14: Transport and Communications

Q18

To which modification does this response relate?

 $\label{eq:Respondent} \textbf{Respondent skipped this question}$

Page 17: Section 15: Delivery and Monitoring

019

To which modification does this response relate?

Respondent skipped this question

Page 18: Proposed Policy Map Modifications

Q20

To which modification does this response relate?

PMM50 - St Peters School (Policies Map North) link

Page 19: New evidence documents

Q21

To which evidence document does this response relate?

 $\label{eq:Respondent} \textbf{Respondent skipped this question}$

Page 20: Comment Form

Q22

Do you support or object to the proposed modification(s)?

Object

Q23

If you object, please select your reason from the list below (select all that apply):

Not justified - i.e. there is no evidence to justify the modification

Not consistent with national policy - i.e. doesn't comply with the law

Q24

Please set out the reasoning behind your support or objection:Please note there is a 1000 character limit, therefore if your reason for support or objection is longer than this, please summarise the main issues raised.

As I mentioned in reference to PMM18, the Green Belt is inconsistent with national policy to preserve the setting and special character of historic towns. Removal of the Green Belt risks urban sprawl and encroachment on open space by the river.

Powered by SurveyMonkey

Check out our sample surveys and create your own now!